

#### PLANNING COMMISSION

City Hall—Council Chambers, 3989 Central Ave NE Tuesday, May 07, 2024 6:00 PM

#### **AGENDA**

#### ATTENDANCE INFORMATION FOR THE PUBLIC

Members of the public who wish to attend may do so in-person, by calling **1-312-626-6799** and **entering meeting ID 252 586 988 371 and passcode ugquG3 on Microsoft Teams**. For questions please call the Community Development Department at 763-706-3670.

Auxiliary aids or other accommodations for individuals with disabilities are available upon request when the request is made at least 72 hours in advance. Please contact Administration at 763-706-3610 to make arrangements.

#### CALL TO ORDER/ROLL CALL

#### **APPROVE MINUTES**

**1.** Approval of April 2, 2024 Planning Commission Meeting Minutes

#### **PUBLIC HEARINGS**

- Interim Use Permit for a Seasonal Fireworks Sales Tent at 4001 Central Avenue MOTION: Move to waive the reading of draft Resolution 2024-PZ03, there being ample copies available to the public.
  - **MOTION:** Move to adopt Resolution No. 2024-PZ03, being a resolution approving an Interim Use Permit for a fireworks sales tent at 4001 Central Avenue NE, from June 17, 2024 until July 10, 2024 within the City of Columbia Heights, Minnesota, subject to certain conditions stated in the resolution.
- Zoning Ordinance Amendment to amend 9.106 General Development Standards (M) Landscaping and Screening to include Tree Preservation and Planting Standards MOTION: Move to waive the reading of draft Ordinance amendment No. 1696, there being ample copies available to the public.
  - **MOTION:** Move to recommend that the Planning Commission give a positive recommendation on draft Ordinance amendment No. 1696 to City Council to approve draft Zoning Ordinance Amendment No. 1696 as presented.
- 4. Zoning Ordinance Amendment to amend 9.107 Specific Development Standards (16) Day Care Centers

**MOTION:** Move to waive the reading of draft Ordinance amendment No. 1697, there being ample copies available to the public.

MOTION: Move to recommend that the Planning Commission give a positive

recommendation on draft Ordinance amendment No. 1697 to City Council to approve draft Zoning Ordinance Amendment No. 1697 as presented.

#### 5. Minor Subdivision for 5085 Central Avenue NE

**MOTION:** Move to waive the reading of draft Resolution No. 2024-036, a Minor Subdivision for 5085 Central Avenue NE, there being ample copies available to the public.

**MOTION:** Move to recommend the Planning Commission give a positive recommendation to draft Resolution No. 2024-036, a Minor Subdivision for 5085 Central Avenue NE, and recommend City Council approve draft Resolution No. 2024-036 as presented and subject to the conditions of approval listed in the draft resolution.

#### 6. Site Plan Review for 5085 Central Avenue NE

**MOTION:** Move to waive the reading of draft Resolution No. 2024-037, a Site Plan Review for 5075 Central Avenue NE, there being ample copies available to the public.

**MOTION:** Move to recommend the Planning Commission approve draft Resolution No. 2024-037, a Site Plan Review for 5075 Central Avenue NE, as presented and subject to the conditions of approval listed in the draft resolution.

#### **OTHER BUSINESS**

#### **ADJOURNMENT**

Auxiliary aids or other accommodations for individuals with disabilities are available upon request when the request is made at least 72 hours in advance. Please contact Administration at 763-706-3610 to make arrangements.

Item 1.

# MINUTES CITY OF COLUMBIA HEIGHTS PLANNING COMMISSION MEETING TUESDAY, APRIL 02, 2024 6:00 PM

The meeting was called to order at 6:00 pm by Vice Chair Sahnow.

Boucher noted that there were two new Commissioners and asked that they would introduce themselves.

Paul Moses introduced himself and noted that he has lived in the City for over 11 years and works at Cummins Power Generation.

Ahmed Maamiri introduced himself and explained that he moved to the City last year and was previously living in Fridley. He explained that he is a business owner and would like to bring his perspective to the Commission.

#### CALL TO ORDER/ROLL CALL

Commissioners present: Eric Sahnow, Tom Kaiser, Laurel Deneen, Paul Moses, Ahmed Mamiri, and John Gianoulis

Commissioners absent: Clara Wolfe

Also present: Aaron Chirpich, Community Development Director; Andrew Boucher, City Planner; Sarah LaVoi, Administrative Assistant; Mitch Forney, Community Development Coordinator; Connie Buesgens, Council Liaison

Chirpich explained that since President Wolfe was absent, and Vargas was no longer on the Planning Commission, there would need to be a vote for a new Vice Chair. He reordered the agenda to first consider item 3.

3. Vote for New Chair and Vice Chair (Terms from April 2024 - March 2025).

Kaiser nominated Sahnow. Deneen seconded the nomination.

Motion by Kaiser, seconded by Deneen, to nominate Eric Sahnow as Vice Chair of the Planning Commission. All ayes. MOTION PASSED.

1. Oath of Office/Introductions (Three Commissioners; April 2024 - March 2027).

Sahnow noted that the new Commissioners had already signed the Oath of Office.

2. Overview of Boards and Commissions/Orientation.

#### **APPROVAL OF MINUTES**

4. Approval of February 6, 2024 Planning Commission Meeting Minutes

Motion by Kaiser, seconded by Gianoulis, to approve the minutes from the meeting of February 6, 2024. All ayes. MOTION PASSED.

#### **PUBLIC HEARINGS**

#### 5. Minor Subdivision (Lot Line Adjustment) 334 and 344 40th Avenue NE

Introduction: Boucher explained that Michael Gondek, owner of Gondek Properties LLC, has requested approval of a Minor Subdivision, per City Code Section 9.104 (k), for abutting parcels of land located at 334 and 344 40th Avenue NE. The subject sites are both zoned GB-General Business. 334 40th is occupied by a small two-tenant commercial building, and 344 40th, is occupied by a single-family home. The properties are located near commercial uses to the west, northwest, and southwest. To the north and east of the subject sites there are single-family homes. The applicant is the owner of both properties, and they are requesting the lot line adjustment because some of the parking area for the commercial property at 334 40th is located on the singlefamily lot at 344 40th. This condition was created when the owner purchased the adjacent singlefamily home to provide more off-street parking for the commercial property. The proposed lot line adjustment will allow the commercial parking area to be fully located on the commercial parcel at 334 40th. To be noted, the applicant is also proposing to establish a 35' X 16' driveway easement, and 20' X 20' parking easement on the commercial property (post lot line adjustment) that will be in favor of the single-family parcel. These easements will allow future users/owners of the singlefamily residential property access and parking on the commercial property. The single-family residential property also has parking to the rear of the site that is accessible from the alley to the south. Should the easement be vacated in the future, the single-family property will still have adequate parking on-site.

Boucher reviewed the issues and analysis:

**Lot Requirements.** In consideration of the minor subdivision application, a determination should be made that the newly created lots meet the minimum lot area and width requirements of the applicable GB-General 38 Business zoning district. According to Section 9.110.C of the Zoning Ordinance, lots within GB Districts must have a minimum lot area of 6,000 square feet and a minimum width of 40 feet.

Presently, the west parcel (334 40th Avenue) measures approximately 12,910 square feet in size and has a width of 105 feet. As a result of the proposed lot line adjustment, the parcel would be increased to 15,230 square feet in size and increased in width to 132 feet on the north end of the parcel (along 40th Avenue).

Presently, the east parcel (344 40th Avenue), measures 8,610 square feet in size and has a width of 70 feet. As a result of the proposed lot line adjustment, the parcel would be decreased to 6,290 square feet in size and decreased in width to 43 feet on the north end of the parcel (along 40th Avenue). Both proposed lots meet the minimum area and lot width requirements of the GB District.

**Setbacks.** The proposed lot line adjustment will result in a change to side yard structure setbacks. According to Section 9.110.C of the Zoning Ordinance, lots within the GB District do not have side yard setback requirements, as structures can be placed right up to the side yard property line. As a result of the proposed lot line adjustment, part of the side yard structure setback for the commercial building on the west parcel will be increased from 1.3 feet to 28.3 feet while the side yard setback for the single-family home on the east parcel will be reduced from 35 feet to 8 feet. After the adjustment, both proposed lots will meet the minimum structure setback requirements of the GB District. The minimum side-yard parking setback in the GB District is 5 feet. The proposed lot line adjustment will bring the existing commercial parking area fully onto the commercial lot. The side yard setback for the parking area after the adjustment will result in a compliant 5-foot setback.

**Easements**. The submitted survey does not illustrate any drainage and utility easements upon the subject properties. Thus, it is not necessary to vacate an easement along the shared side lot line. As previously mentioned, the applicant is also proposing to establish a 35' X 16' driveway easement, and 20' X 20' parking easement on the commercial property (post lot line adjustment) that will be in favor of the single-family parcel.

**Recording**. As a condition of minor subdivision approval, the applicant will be responsible for the filing the approved subdivision with the Anoka County Recorder's Office. If the minor subdivision is not filed with the Anoka County recorder's Office within one year of the date of City Council approval, it will become invalid.

#### **FINDINGS OF FACT**

Section 9.104 (K) of the Zoning Code outlines specific conditions in order for the City Council to approve a minor subdivision. They are as follows:

- 1. *The proposed subdivision of land will not result in more than three lots.* The proposed subdivision will result in two conforming lots.
- 2. The proposed subdivision of land does not involve the vacation of existing easements. No vacation of existing easements will occur as a result of the minor subdivision.
- 3. All lots to be created by the proposed subdivision conform to lot area and width requirements established for the zoning district in which the property is located. Both newly created lots will conform to the lot width and lot area requirements of the applicable GB-General Business zoning designation.
- 4. The proposed subdivision does not require the dedication of public rights-of-way for the purpose of gaining access to the property. The proposed subdivision does not require the dedication of public rights-of-way for the purpose of gaining access to the property.
- 5. The property has not previously been divided through the minor subdivision provisions of this article. The subject property has not previously been subdivided via a minor subdivision process.
- 6. *The proposed subdivision does not hinder the conveyance of land.* The proposed subdivision will not hinder the conveyance of land.
- 7. The proposed subdivision does not hinder the making of assessments or the keeping of records related to assessments. The proposed subdivision is not expected to hinder the making of assessments or the keeping of records related to assessments.

8. The proposed subdivision meets all the design standards specified in Section 9.115. As a condition of minor subdivision approval, all applicable design standards of Section 9.115 of the Zoning ordinance must be satisfied.

<u>Recommendation</u>: Staff review finds that the proposed Minor Subdivision (lot line adjustment) application meets the requirements of the Zoning Ordinance. As a result, Staff recommends that the Planning Commission recommend approval of the proposed Minor Subdivision for the properties located at 334 and 344 40th Avenue NE, subject to certain conditions.

#### **Questions/Comments from Members:**

Kaiser asked if the applicant intends to expand the parking lot of the commercial property and if that was part of the scope of work.

Boucher replied that it is not the applicant's intent and instead is trying to organize everything so that there would not be any nonconformities in case he would like to sell the commercial or the residential property in the future. There are no longer term plans for this.

Deneen asked if it was a rental property or if the owner lived in the home. Boucher replied that he believed that the owner lived in the home currently.

Sahnow noted that the nonconforming property in this case is the commercial property. Boucher explained that technically both properties were nonconforming.

Sahnow asked if the pavement from the parking lot was taken off of the residential property, would the commercial property would still have enough parking to meet the Ordinance for that commercial property. Boucher replied that he did not look into that and would have to come back with the answer.

Chirpich explained the history of the property and noted that it is incomplete but at some point the commercial property owner acquired the single property because he was getting parking. He added parking to the single family property without going through the motions of the lot line adjustment. A building permit is not needed for a driveway. Thankfully, the owner has the authority to make it right.

Sahnow noted while the revised lot line meets the zoning requirements for minimum lot sizes, it seems to reduce the viability of the property if the owner would like to sell it. If the asphalt was removed and the current lot line was kept from the residential property, it would maintain a wide property line. Boucher agreed and also noted that if the parking lot was not removed it would still be nonconforming and would have a barrier.

Kaiser asked if Chirpich replied that it is a functionally obsolete property and does not have a permit use itself and is legally nonconforming. The property was conforming at the time it was built. Boucher added that since it is legally nonconforming, the property owner would not be able to expand upon the use due to the zoning use not allowing it.

Moses asked if the recommendation was to move the lot line due to not enough parking spaces. Boucher replied it was due to parking setbacks. Moses asked if the proposal was to move the lot line to the residential property so that there would be enough of a setback. Boucher agreed.

Deneen asked if the bituminous on the back of parcel A was a driveway going into a garage. Boucher replied that it was asphalt and a driveway.

#### Public Hearing Opened.

There were no public comments.

#### Public Hearing Closed.

Motion by Gianoulis, seconded by Moses, to waive the reading of the draft Resolution 2024-19, there being ample copies available to the public. All ayes. MOTION PASSED.

Motion by Deneen, seconded by Sahnow, that the Planning Commission recommends to the City Council to approve Resolution 2024-19, approving a Minor Subdivision (lot line adjustment) for the properties located at 334 and 344 40<sup>th</sup> Avenue NE, within the City of Columbia Heights, Minnesota, subject to certain conditions stated in the resolution. All ayes. MOTION PASSED.

#### **OTHER BUSINESS**

#### 6. Review Purchase of 4416 Central Avenue NE

Introduction: Boucher stated pursuant to State Statue, Section 462.356, Subdivision 2, the Planning and Zoning Commission (the "Planning Commission") in and for the City is required to review and ultimately determine that the proposed acquisition of real property by the City's Economic Development Authority (EDA), conforms to the Comprehensive Plan of the City. Therefore, the EDA has requested that the Planning Commission review the acquisition of 4416 Central Avenue NE, Columbia Heights, MN 55421 (the "Subject Property") to determine if its acquisition conforms to the Comprehensive Plan of the City.

Boucher noted The EDA has a long-standing practice of acquiring blighted single-family homes to facilitate scattered site redevelopment, and the proposed acquisition of the Subject Property responds to several goals and policies adopted in the Comprehensive Plan. Specifically, in Chapter 3: Land Use. Below are the specific goals and policies from the Comprehensive Plan that directly and indirectly correlate to the conformity of the proposed acquisition.

#### LAND USE AND REDEVELOPMENT

Goal: Provide mechanisms for successful redevelopment of vacant lands and targeted areas within the community.

1. Enhance the image and viability of the Central Avenue corridor while protecting and enhancing adjacent residential areas.

Encourage infill development that demonstrates compatibility with existing neighborhood characteristics in terms of quality, design, building height, placement, scale, and architectural quality.

#### **Questions/Comments from Members:**

Deneen asked what about the property would be considered blighted and how did it come to the attention of the City. Chirpich replied that it is not a blighted property or poor condition but is certainly functionally absent. He added that the City has a specific redevelopment program that targets properties such as the one being discussed. The property came to the attention of the City through the owner's family since the occupant had passed away and the property got transferred to the siblings. The new owners were aware of the City's imitative and contacted the City to make Staff aware of the property. He noted that the EDA has discussed that the depths of the lots are challenging on the corridor and it is a long term strategy of acquiring the properties to create deeper commercial lots. He added that it is likely that when the Comprehensive Plan is reviewed, Staff will identify blocks or areas that could be envisioned for larger redevelopment efforts.

Buesgens explained that two Council's ago, they voted to start to try to acquire the small houses on Central Avenue for redevelopment. There were 22 houses at the time and 3-5 homes have been acquired by the City since then.

Ahmed asked if the house was ever put up for public sale. Chirpich replied that it was not.

Deneen asked what the plan was for the lot and if they were going to decommission or demo the house. Chirpich replied that it will be a vacant lot and it is still being determined on how it will get to that point. Currently, the Fire Department is working on their training exercises. The EDA has engaged with Deconstruction Services Company and will continue to work with them to determine how much value can be extracted from some of the building materials.

Buesgens noted that one of the advantages on purchasing the house is that it gives the City leverage so that it gives the City some control if a developer comes in. Kaiser expressed his gratitude for being so proactive.

Deneen stated that she likes that the City is bringing in decommission agents because sustainability is important. Gianoulis agreed.

Moses asked if Staff had received any feedback from surrounding neighbors on what they thought about the lot. Chirpich replied that Staff have engaged with the nearby multifamily property to let them know that it was coming. He added that the process with the current home owner has been well received.

Motion by Kaiser, seconded by Gianoulis, to waive the reading of Resolution 2024-PZ02,, there being ample copies available to the public. All ayes. MOTION PASSED.

Motion by Moses, seconded by Deneen, to adopt Resolution 2024-PZ02, a resolution finding that

#### **MINUTES**

Page 7

the acquisition of certain land for redevelopment purposes by the Columbia Heights Economic Development Authority is consistent with the City of Columbia Heights' Comprehensive Plan . All ayes. MOTION PASSED.

#### **ADJOURNMENT**

Motion by Gianoulis, seconded by Moses to adjourn the meeting at 6:45 pm. All ayes.	MOTION
PASSED	

Respectfully submitted,

Sarah LaVoie, Administrative Assistant





#### **PLANNING COMMISSION**

AGENDA SECTION	PUBLIC HEARINGS
MEETING DATE	MAY 7, 2024

ITEM: Interim Use Permit for a Seasonal Fireworks Sales Tent at 4001 Central Avenue

DEPARTMENT: Community Development BY/DATE: Andrew Boucher, City Planner –

04/16/24

CASE NUMBER: 2024-PZ03

**DATE:** May 7, 2024

**TO:** Columbia Heights Planning and Zoning Commission

**APPLICANT:** Renaissance Fireworks

**LOCATION:** 4001 Central Avenue NE (PID 36-30-24-32-0248)

**REQUEST:** Interim Use Permit

PREPARED BY: Andrew Boucher, City Planner

#### **INTRODUCTION**

Renaissance Fireworks, Inc. has applied for an interim use permit to allow the operation of a seasonal fireworks sales tent at 4001 Central Avenue NE.

This application is identical to an interim use permit request approved by the City in May of last year which made a temporary allowance for the sale of fireworks upon the subject site. The temporary allowance of the activity was however, granted for and applied to the 2023 calendar year. Thus, the processing of a new interim use permit (for 2024) is necessary.

The specific development standards for outdoor fireworks sales/display are provided in Section 9.107 (C) (22) of the City Code and are included as recommended conditions of approval for this permit.

The configuration and orientation of the fireworks tent upon the subject site is illustrated on the attached property and tent location map.

#### **COMPREHENSIVE PLAN**

The City's 2040 Comprehensive Plan designates the property for commercial use. The proposal for seasonal fireworks sales, a retail activity, is consistent with the intent of the City's Comprehensive Plan.

#### **ZONING ORDINANCE**

The subject property is zoned CBD, Central Business within which "seasonal fireworks sales" are listed as an interim use and therefore subject to interim use permit processing.

Properties located north and west of the site are likewise zoned Central Business. Properties located to the east are zoned R-4, Multiple Family Residential while the site to the south of the subject property is zoned as a Planned Unit Development, which includes a mixture of multi-family residential, commercial, and institutional uses. in the Central Business Zoning District.

#### **FINDINGS OF FACT**

Section 9.104 (I) of the Zoning Ordinance outlines seven findings of fact that must be met in order for the City to grant an interim use permit. The findings are as follows:

(a) The use is one of the interim uses listed for the zoning district in which the property is located, or is a substantially similar use, as determined by the Zoning Administrator.

Fireworks tents are specifically listed as an interim use in the Central Business District, and are considered a retail sales activity, which is permitted.

(b) The use is in harmony with the general purpose and intent of the Comprehensive Plan.

The Comprehensive Plan designates the property for commercial use, including retail sales. The proposal is consistent with the intent of the City's Comprehensive Plan.

(c) The use will not impose hazards or disturbing influences on neighboring properties.

The proposed temporary use should not impose hazardous or disturbing influences on neighboring properties because of its proximity to Central Avenue. The proposed use has been and will be screened from adjacent residential uses by the surrounding commercial buildings.

(d) The use will not substantially diminish the use of property in the immediate vicinity.

The fireworks tent is not expected to diminish the use of the adjacent properties.

(e) The use will be designed, constructed, operated and maintained in a manner that is compatible with the appearance of the existing or intended character of the surrounding area.

The Fire Department will conduct an on-site inspection prior to any temporary sales. As a condition of interim use permit approval, all State and City requirements regarding fireworks sales must be met.

(f) Adequate measures have been or will be taken to minimize traffic congestion on the public streets and to provide for appropriate on-site circulation of traffic.

The traffic generated by the fireworks tent will not significantly increase the flow of traffic on the public streets. Additionally, the site is large enough to handle additional on-site traffic.

(g) The use will not cause a negative cumulative effect on other uses in the immediate vicinity.

The fireworks tent should not have a negative impact on other uses in the immediate vicinity, which are all zoned commercial.

#### RECOMMENDATION

Staff recommends that the Planning Commission approve the Interim Use Permit to allow the operation of

seasonal fireworks sales tent at 4001 Central Avenue, subject to the following conditions:

- 1. The fireworks sales tent, display area, access aisles, and surrounding area shall be reviewed by the Fire Department prior to operation. The applicant must contact the Fire Department to set up an inspection prior to any sales occurring on the property.
- 2. The sale of fireworks shall meet all requirements of Chapter 24 of the Fire Code and NFPA Chapter 1124.
- 3. The fireworks sales tent shall be accessory to a commercial use.
- 4. Fireworks sales tents located within the public right-of-way are prohibited.
- 5. All goods shall be displayed on a designated impervious surface area.
- 6. All goods shall be displayed in an orderly fashion, with access aisles provided as needed.
- 7. Music or amplified sounds shall not be audible from adjacent residential properties.
- 8. The fireworks sales tent shall not reduce the amount of off-street parking provided on-site below the level required for the principal use.
- 9. An appropriate transition area between the use and adjacent property shall be provided by landscaping, screening, or other site improvements consistent with the character of the neighborhood.
- 10. Signage shall be limited to two (2) professionally made signs, with a combined square footage not exceeding thirty-two (32) square feet. Signs related to the proposed retail activity shall be subject to sign permit processing.
- 11. Fireworks sales tents may be allowed for a maximum of ninety (90) days per calendar year.
- 12. Any electrical use associated with the temporary sales will require an electrical permit and is required to be inspected by the State Electrical Inspector.

#### **RECOMMENDED MOTION(S):**

**MOTION:** Move to waive the reading of draft Resolution 2024-PZ03, there being ample copies available to the public.

**MOTION:** Move to adopt Resolution No. 2024-PZ03, being a resolution approving an Interim Use Permit for a fireworks sales tent at 4001 Central Avenue NE, from June 17, 2024 until July 10, 2024 within the City of Columbia Heights, Minnesota, subject to certain conditions stated in the resolution.

#### **ATTACHMENT(S):**

Draft Resolution 2024-PZ03
Application and Narrative
Site Location Map
Existing Conditions Survey
Proposed Conditions Survey

#### **RESOLUTION NO. 2024- PZ03**

A RESOLUTION OF THE PLANNING COMMISSION OF THE CITY OF COLUMBIA HEIGHTS APPROVING AN INTERIM USE PERMIT TO ALLOW RENAISSANCE FIREWORKS TO OPERATE A TEMPORARY SALES TENT AT 4001 CENTRAL AVENUE NE, COLUMBIA HEIGHTS, MN, 55421 (PIN 36-30-24-32-0248)

**WHEREAS,** a proposal (Planning Case #2024-PZ03) has been submitted by Renaissance Fireworks to the Planning Commission requesting an Interim Use Permit from the City of Columbia Heights at the following site:

LOCATION: 4001 Central Avenue NE (36-30-24-32-0248)

**LEGAL DESCRIPTION:** On file at City Hall

<u>THE APPLICANT SEEKS THE FOLLOWING:</u> An Interim Use Permit to allow for the operation of a seasonal fireworks sales tent on the subject property.

**WHEREAS,** the Planning Commission has held a public hearing as required by the City of Columbia Height's Zoning Code on May 7, 2024;

**WHEREAS,** the Planning Commission has considered the advice and recommendations of City staff regarding the effect of the proposed Interim Use upon the health, safety, and welfare of the community and its Comprehensive Plan, as well as any concerns related to compatibility of uses, traffic, property values, light, air, danger of fire, and risk to public safety in the surrounding areas; and

**NOW, THEREFORE, BE IT RESOLVED,** the Planning Commission of the City of Columbia Heights after reviewing the proposal, accepts and adopts the following findings:

- 1. The use is one of the interim uses listed for the zoning district in which the property is located, or is a substantially similar use, as determined by the Zoning Administrator.
- 2. The use is in harmony with the general purpose and intent of the Comprehensive Plan.
- 3. The use will not impose hazards or disturbing influences on neighboring properties.
- 4. The use will not substantially diminish the use of property in the immediate vicinity.
- 5. The use will be designed, constructed, operated and maintained in a manner that is compatible with the appearance of the existing or intended character of the surrounding area.
- 6. Adequate measures have been or will be taken to minimize traffic congestion on the public streets and to provide for appropriate on-site circulation of traffic.
- 7. The use will not cause a negative cumulative effect, when considered in conjunction with the cumulative effect of other uses in the immediate vicinity.

**FURTHER, BE IT RESOLVED,** that the attached conditions, maps, and other information shall become part of this permit and approval; and in granting this permit the City and the applicant agree that this permit shall become null and void if the project has not been completed within <u>one (1) calendar year</u> after the approval date, subject to petition for renewal of the permit. <u>Further, the permit is subject to certain conditions of approval</u> that have been found to be necessary to protect the public interest and ensure compliance with the provisions of the Zoning and Land Development Ordinance, including:

#### CONDITIONS:

- 1. The fireworks sales tent, display area, access aisles, and surrounding area shall be reviewed by the Fire Department prior to operation. The applicant must contact the Fire Department to set up an inspection prior to any sales occurring on the property.
- 2. The sale of fireworks shall meet all requirements of Chapter 24 of the Fire Code and NFPA Chapter 1124.
- 3. The fireworks sales tent shall be accessory to a commercial use.
- 4. Fireworks sales tents located within the public right-of-way are prohibited.
- 5. All goods shall be displayed on a designated impervious surface area.
- 6. All goods shall be displayed in an orderly fashion, with access aisles provided as needed.
- 7. Music or amplified sounds shall not be audible from adjacent residential properties.
- 8. The fireworks sales tent shall not reduce the amount of off-street parking provided on-site below the level required for the principal use.
- 9. An appropriate transition area between the use and adjacent property shall be provided by landscaping, screening, or other site improvements consistent with the character of the neighborhood.
- 10. Signage shall be limited to two (2) professionally made signs, with a combined square footage not exceeding thirty-two (32) square feet. Signs related to the proposed retail activity shall be subject to sign permit processing.
- 11. Fireworks sales tents may be allowed for a maximum of ninety (90) days per calendar year.
- 12. Any electrical use associated with the temporary sales will require an electrical permit and is required to be inspected by the State Electrical Inspector.

Passed this 7 <sup>th</sup> day of May 2024.		
Offered by: Seconded by: Roll Call:		
<del>-</del>	Chair	
Sarah LaVoie, Administrative Assistant II		

Item 2.



Community Development Department 590 40<sup>th</sup> Ave. NE, Columbia Heights, MN 55421

#### **INTERIM USE PERMIT APPLICATION - ORDINANCE NO. 9.104 (I)**

This application is subject to review and acceptance by the City. Applications will be processed only if all required items are submitted. Fire Department approval may also be required and must meet Fire Code requirements set by the Fire Chief or contained in the City Code.

PROPERTY INFORMATION
Project Address/Location: 4001 Clntral Avl Columbia Heights MN 55421
Legal Description of property: X Sll WKDCh IX
Present use of property: Philippin VOV
Proposed Interim Use of property: 1 m DOM OUR ADD (1801) LINE SOLLS OF
Minnosola site and Sono hierorks
PROPERTY OWNER (As it appears on property title):
Company/Individual (please print): (Dium bid Vlights Clint II IIC
Contact Person (please print): LUNIXI MC MUMANIA
Mailing Address: Along Mortin Drive
City: Lalin Praint State: MN Zip: 1994
Daytime Phone: 452-44-1005 Cell Phone: 614-410-1410
E-mail Address:
Signature/Date: Lynette McZaughlin Mar 07 2024
Signature/Date:
APPLICANT: Company/Individual (please print): Renaissance Fileworks Work Deachur
Company/Individual (please print): KUI WASTAN LANDING TOWN KE INVIDENTIAL COMPANY
Contact Person (please print): Manda Stoni
Mailing Address: WAY HUW TO SELD
City: State: Zip: Zip: Zip:
Daytime Phone: 101/2 1010 ASIO Cell Phone: 101/2/15/10
E-mail Address: amanda & slenity Intulaway. com
A II ŽA
Signature/Date:



1625 County Road 10 Ste D ◆ Spring Lake Park, MN 55432 Phone: 612-638-7643 ◆ www.renaissancefireworks.com

March 11, 2024

City of Columbia Heights 590 40<sup>th</sup> Ave NE Columbia Heights, MN 55421

Re: Interim Use Permit

To Whom It May Concern:

Renaissance Fireworks, Inc. (RFI) is the largest Minnesota owned and operated company in the fireworks business. For over 19 years, we have been a part of Minnesota's 4<sup>th</sup> of July celebrations and run 25-30 retail sites throughout the Twin Cities.

RFI is proposing to operate a temporary retail site at the address: 4001 Central Ave, Columbia Heights, MN 55421. The site will consist of a sales tent measuring 20 feet by 40 feet and be operated by a minimum of two contracted workers. A list of products that will be sold is attached. The tent will be set up between June 17<sup>th</sup>, 2024, and June 20<sup>th</sup>, 2024 and taken down between July 6<sup>th</sup>, 2024 and July 10<sup>th</sup>, 2024. The dates of fireworks sales will be from June 21<sup>st</sup>, 2024, to July 5<sup>th</sup>, 2024 during the hours of 9 AM and 10 PM.

Thank you.

Sincerely,

Amanda Stone

amanda@serenityventuregroup.com

Cell: 651-308-9326

Legal Description of Property: Taxable portion of all the PRT of Blk 4 Reservoir Hills & vac 41st ave Desc as fol; E 11ft of S 103.5ft of lots 32 & 33, TOG/w adj vac 41st ave & TOG/w that PRT of lot 34 & 4

#### **RFI 2024**

### Metal Storage Containers For Use At Temporary Fireworks Retail Sites

Supplied by Dart Storage









#### **CERTIFICATE OF LIABILITY INSURANCE**

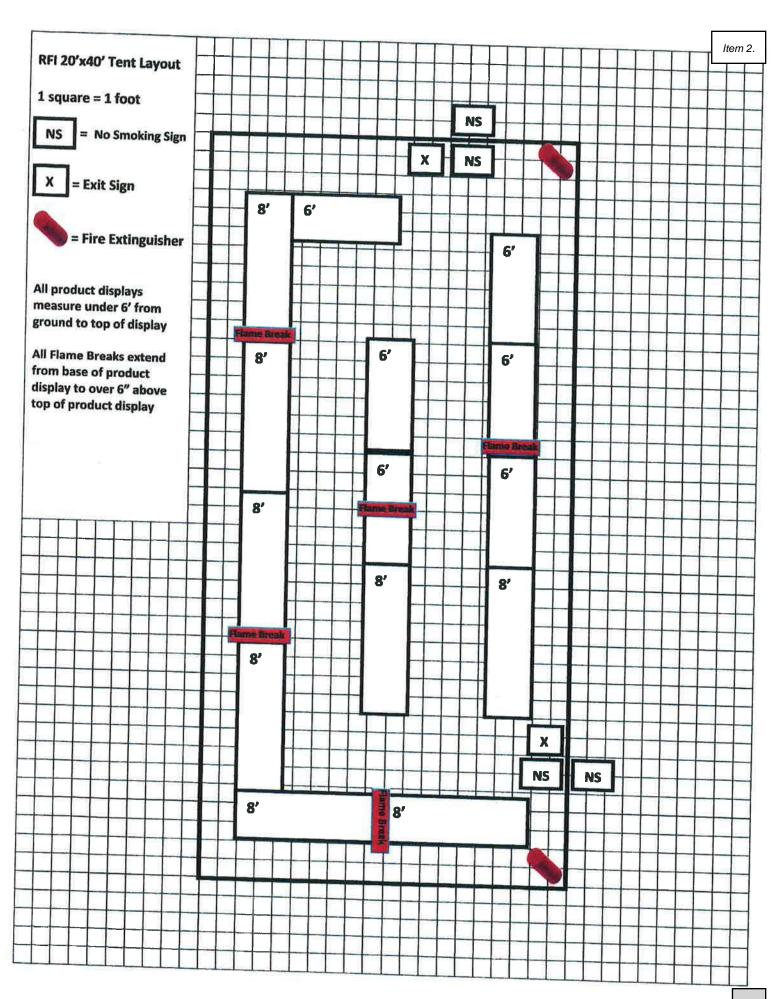
DATE (MM/DI

6/6/2023

THIS CERTIFICATE IS ISSUED AS A MATTER OF INFORMATION ONLY AND CONFERS NO RIGHTS UPON THE CERTIFICATE HOLDER. THIS CERTIFICATE DOES NOT AFFIRMATIVELY OR NEGATIVELY AMEND, EXTEND OR ALTER THE COVERAGE AFFORDED BY THE POLICIES BELOW. THIS CERTIFICATE OF INSURANCE DOES NOT CONSTITUTE A CONTRACT BETWEEN THE ISSUING INSURER(S), AUTHORIZED REPRESENTATIVE OR PRODUCER, AND THE CERTIFICATE HOLDER.

IMPORTANT: If the certificate holder is an ADDITIONAL INSURED, the policy(ies) must have ADDITIONAL INSURED provisions or be endorsed. If SUBROGATION IS WAIVED, subject to the terms and conditions of the policy, certain policies may require an endorsement. A statement on this certificate does not confer rights to the certificate holder in lieu of such endorsement(s). CONTACT NAME: Ashley Skallerud Insurance Center of Buffalo PHONE (A/C, No. Ext): E-MAIL FAX (A/C, No): 763-684-5278 P O Box 458 ADDRESS: info@insurancecenterofbuffalo.com Buffalo MN 55313 **INSURER(S) AFFORDING COVERAGE** NAIC# INSURER A : Nautilus Insurance Co. License#: 4617 INSURED RENAFIR-01 INSURER B Renaissance Fireworks Inc. INSURER C 1625 County Hwy 10, Ste D Spring Lake Park MN 55432 INSURER D : INSURER E : INSURER F : **CERTIFICATE NUMBER: 2115748788 COVERAGES REVISION NUMBER:** THIS IS TO CERTIFY THAT THE POLICIES OF INSURANCE LISTED BELOW HAVE BEEN ISSUED TO THE INSURED NAMED ABOVE FOR THE POLICY PERIOD INDICATED. NOTWITHSTANDING ANY REQUIREMENT, TERM OR CONDITION OF ANY CONTRACT OR OTHER DOCUMENT WITH RESPECT TO WHICH THIS CERTIFICATE MAY BE ISSUED OR MAY PERTAIN, THE INSURANCE AFFORDED BY THE POLICIES DESCRIBED HEREIN IS SUBJECT TO ALL THE TERMS, EXCLUSIONS AND CONDITIONS OF SUCH POLICIES. LIMITS SHOWN MAY HAVE BEEN REDUCED BY PAID CLAIMS ADDL SUBR POLICY EFF MM/DD/YYYY POLICY EXP TYPE OF INSURANCE POLICY NUMBER LIMITS X COMMERCIAL GENERAL LIABILITY NN1559743 6/5/2023 6/5/2024 EACH OCCURRENCE \$3,000,000 DAMAGE TO RENTED PREMISES (Ea occurrence) CLAIMS-MADE | X | OCCUR MED EXP (Any one person) \$ PERSONAL & ADV INJURY s GEN'L AGGREGATE LIMIT APPLIES PER: **GENERAL AGGREGATE** \$3,000,000 X | POLICY | PRODUCTS - COMP/OP AGG OTHER: \$ **AUTOMOBILE LIABILITY** OMBINED SINGLE LIMIT ANY AUTO S BODILY INJURY (Per person) SCHEDULED AUTOS NON-OWNED AUTOS ONLY OWNED **BODILY INJURY (Per accident)** AUTOS ONLY HIRED AUTOS ONLY S PROPERTY DAMAGE s (Per accident) s UMBRELLA LIAB Α Χ AN1285881 6/5/2023 OCCUR 6/5/2024 **EACH OCCURRENCE** \$2,000,000 X EXCESS LIAB CLAIMS-MADE **AGGREGATE** \$2,000,000 RETENTION \$ DED s WORKERS COMPENSATION PER STATUTE AND EMPLOYERS' LIABILITY ANYPROPRIETOR/PARTNER/EXECUTIVE OFFICER/MEMBER EXCLUDED? (Mandatory in NH) if yes, describe under DESCRIPTION OF OPERATIONS below E.L. EACH ACCIDENT N/A E.L. DISEASE - EA EMPLOYEE E.L. DISEASE - POLICY LIMIT DESCRIPTION OF OPERATIONS / LOCATIONS / VEHICLES (ACORD 101, Additional Remarks Schedule, may be attached if more space is required) Certificate holder is listed as additional insured on a primary/non-contributory basis if required by written contract. Location: 4001 Central Ave. Columbia Heights, MN 55421 **CERTIFICATE HOLDER CANCELLATION** SHOULD ANY OF THE ABOVE DESCRIBED POLICIES BE CANCELLED BEFORE THE EXPIRATION DATE THEREOF, NOTICE WILL BE DELIVERED IN ACCORDANCE WITH THE POLICY PROVISIONS. City of Columbia Heights 590 40th Ave NE AUTHORIZED REPRESENTATIVE Columbia Heights MN 55421 Coney D. 1 Bogston

© 1988-2015 ACORD CORPORATION. All rights reserved.



### Columbia Heights Center - 400\Central Ave, Columbia Heights, MN 55421





Item 2.

## Renaissance Fireworks, Inc. Product List

#### Current as of February 2024

\*products subject to change due to availability.

9.99 BOGO Fountains	Packaging	Units per Case	Case Weight (lbs)	
Classic Show	36/1	36		25
Crackling Rose	36/1	36		13
Intrepid Flame	36/1	36		13
Whistling Color Cuckoo	36/1	36		28
19.99 BOGO Fountains	Packaging	Units per Case	Case Weight (lbs)	
Bonzai Pipeline	24/1	24		37
Festiva	24/1	24		23
Firefly	24/1	24		29
Fool's Gold	24/1	24		22
Royaltini	24/1	24		24
Sassy Lassie	24/1	24		29
Vision Me	24/1	24		26
29.99 BOGO Fountains	Packaging	Units per Case	Case Weight (lbs)	
Breathless	18/1	18		32
Digital Garden	20/1	20		17
Dragon Eyes	20/1	20		17
Fire and Flash	12/1	12		31
Hot Roll	16/1	16		45
Magic In The Garden	18/1	18		36
Mesmerize	24/1	24		32
Picture Perfect	12/1	12		21
Spring Fest	12/1	12		22
39.99 BOGO Fountains	Packaging	Units per Case	Case Weight (lbs)	
Fish out Of Water	12/1	12		35
Lemon Chero/Lemon Lime Delight	12/1	12		29
Royal Garden	12/1	12		33
Worlds Highest/Strongest	18/1	18		42
Assortments	Packaging	Units per Case	Case Weight (lbs)	
#3 Novelty Assortment	24/1	24		16
All Star Bag/Kids Delight	36/1	36		39
Economy Fountain Tray	16/1	16		32
In The Mixx #5	12/1	12		35
Jumbo Value Fountain Tray	4/1	4		47
Mixx It Up #3	9/1	9		21
Mountains of Fountains	1/1	1		5
Party Bag of Fun	1/1	1		7
Party Bag of Fun and Then Some	1/1	1		9

Super Value Fountain Tray	6/1	6		31
Grab and Go Fountains	Packaging	Units per Case	Case Weight (lbs)	
#3 Cone	144/1	144		42
Barrels of Fun	72/2	72		14
Cuckoo	24/6	144		28
HN90 Fountain	18/4	72		15
Jack In The Box	30/6	180		25
Killer Bees	24/4	96		18
Royal/Grand	96/1	96		16
Novelties	Packaging	Units per Case	Case Weight (lbs)	
36" Morning Glory	72/6	72		23
5 Assorted Color Smoke Balls	20/6/12	120		40
8" Sparkler	24/12/6	288		12
Crackling Balls	4/48/6	192		18
Flashing Signal	12/24/6	288		34
Ground Bloom Flower	20/12/6	240		28
Jumping Jack	20/48/12	960		22
Magic Whip	48/12	576		30
S Tank	48/1	48		19
Sliders	6/50/12	300		16
Snakes	144/6/6	144		13
Snaps	6/50/50	300		13
Tank with Star	40/12	480		25
Finale Fountains	Packaging	Units per Case	Case Weight (lbs)	
Behemoth	9/1	9		39
Botanical Blast	4/1	4		18
Crackle Storm	4/1	4		31
Dark Science	6/1	6		18
Hot Lava - Lava Lamp	6/1	6		25
Impossible Dream	6/1	6		33
National Treasure	6/1	6		31
One Big Fountain	4/1	4		33
One Unbelievable	4/1	4		49
Psychedelic	4/1	4		38
Waking The Deaf	4/1	4		30

#### Renaissance Fireworks Inc.

#### TEMPORARY LEASE AGREEMENT

THIS FIREWORKS STAND AND LEASE AGREEMENT is made between

Property Owner (herein referred to as the "Landlord"), whose address is:

Landlord: Columbia Heights Center, LLC	Phone Number: 952-944-1665
Eden Prairie MN 55344	Contact: Tim McLauglin
	Check Payable: Columbia Heights Center

**Site Information** 

Property Name: Columbia Heights Center	Phone Number: 952-944-1665
Address: 4001 Central Ave Columbia Heights, MN 55421	Contact: Tim McLauglin

and

Renaissance Fireworks, Inc. (hereinafter referred to as the "Tenant"), whose address is:

1625 County Highway 10 Suite D

Spring Lake Park, MN 55432

LEASE OF PROPERTY. Landlord leases to Tenant the property described above at the location shown on attached EXHIBIT A, which exhibit is made a part hereof. The property is to be used for the purposes of housing a temporary sales facility from which the sale of state-legal1.4G (Class C) consumer fireworks and novelty items will be conducted in accordance with applicable law. Landlord specifically gives permission to the Tenant to locate a temporary stand, kiosk or tent on the property, which stand, kiosk or tent will be the vehicle from which the products will be sold. Such consumer fireworks shall not be lit, "set off", activated or otherwise used at the property or adjoining center.

TERM. The term is for the period: 06/21/2024 through 07/05/2024

Landlord shall allow up to 10 days before and after these dates for set up and tear down.

RENT. Tenant agrees to pay rent to the Landlord in the aggregate amount of \$1,800.00 per year, for the property named above under site information, which amount shall be paid on or before 07/20/2024

<u>TENANT'S PROPERTY</u>. All of Tenant's personal property shall be on the leased property at Tenant's sole risk.

<u>OPERATORS</u>. The Landlord acknowledges that the Tenant sometimes sublets the sale of the fireworks to independent operators. Landlord approves of all such arrangements, provided that the Tenant is not relieved from any obligations hereunder. Tenant shall be the only temporary stand, kiosk or tent engaged in firework sales on property at all times during the duration of this lease.

<u>INSURANCE</u>. Tenant shall provide general liability insurance covering the Tenant's, and its subcontractors, use and occupation of the property's, including, without limitation, product liability, bodily injury, personal injury and property damage, on an occurrence basis, with coverage in the aggregate amount of TWO MILLION DOLLARS (\$2,000,000.00). The insurance shall name the Landlord as an additional

Item 2.

insured under Tenant's insurance policy "as Landlord's interest may appear." Prior to occupancy, Tenant shall deliver a Certificate of Insurance to Landlord evidencing the insurance required hereunder.

<u>INDEMNITY</u>. Tenant shall indemnify and hold the Landlord harmless from any claims, including attorneys' fees, in connection with any injury or damage caused to any person or property arising out of Tenant's use or occupancy of the property or any breach by tenant of this agreement.

SURRENDER OF PROPERTIES & RIGHTS. Tenant agrees to surrender possession of the property to the Landlord upon termination of this agreement in as good condition and repair as the same shall be on the date Tenant first occupies the properties under this lease agreement -- ORDINARY WEAR AND TEAR EXCEPTED. The Tenant shall make any and all repairs necessary to restore any portion of the property where such restoration is necessitated by the Tenant's use of the property.

<u>CHANGE IN LAW.</u> In the event that the sale of consumer fireworks is prohibited for any portion of the term by any level of judicial, legislative or executive law, order, rule or regulation, this lease shall, upon notice from the Tenant to the Landlord, terminate, whereupon any advanced rental payment shall be returned to the Tenant on a pro rata (number of days of term occupied) basis and the Tenant shall be relieved from any further liability hereunder.

<u>PERMITTING.</u> This agreement is contingent upon Tenant securing all required local and state licenses and permits to sell 1.4g (Class C) consumer fireworks on the leases premises. If Tenant is unable to secure such license and permits this lease agreement will become null and void. Tenant shall not take possession of the property until such required licenses and permits have been secured.

<u>PROPERTY.</u> If the property is inaccessible or unusable due to construction or the like, then this lease is subject to revision.

ENTIRE AGREEMENT. This lease agreement and any incorporated exhibits or attachments contain all of the agreements between the parties and cannot be modified in any manner other than by an agreement signed by the parties with the same formalities attendant to the execution of this lease agreement. Each agreement, term and provision of this lease agreement shall be construed to be a promise, covenant and condition.

<u>PROVISIONS BINDING.</u> The agreements herein shall be binding upon and inure to the benefit of the heirs, executors, administrators, personal representatives, successors and assigns of the parties.

<u>IN WITNESS WHEREOF</u>, the Landlord and Tenant have executed this lease agreement, each party acknowledging receipt of an executed copy hereof.

Landlord:

Lynette McZaughlin

By:

Name: Lynette McLaughlin

Title: Vice president
Date: Mar 07 2024

Tenant: Renaissance Fireworks, Inc.

By:

Name: Mark Lazarchic

Title: CEO

Date: Mar 07 2024

## CITY OF COLUMBIA HEIGHTS PLANNING COMMISSION

#### **NOTICE OF PUBLIC HEARING**

Notice is hereby given that the Planning Commission of the City of Columbia Heights will conduct a public hearing in the City Council Chambers of City Hall at 3989 Central Avenue NE on Tuesday, May 7, 2024, at 6:00 p.m. The order of business is as follows:

A request for an Interim Use Permit to allow for Renaissance Fireworks to operate a temporary sales tent at 4001 Central Avenue NE, per Code Section 9.110 (F)(4)(a). Section 9.104 (I) of the Zoning Ordinance requires the Planning Commission to hold a public hearing to approve the Interim Use Permit.

Notice is hereby given that all persons having an interest will be given an opportunity to be heard. For questions, contact Andrew Boucher, City Planner, at (763) 706-3673.

Item 2.

Material Safety Data Sheet
May be used to comply with
OSHA's Flazard Communication Standard,
29 CFR 1910.1200. Standard must be
consulted for specific requirements.

U.S. Department of Labor Occupational Safety and Health Administration (Non-Mendatory Form) Form Approved

OM8 No. 1218-0072

Common Fireworks (Fir		Note: Blank spaces are not permi information is available, the	SDBCB must be mi	arked to indicate the
Section				
Manufacturer's Name		Emergency Telephone Number		
Address (Number, Street, City, State, and ZIP	Code)	Telephone Number for Information	n	
		Date Prepared		
				100
1	7.5	Signature of Preparer (optional) (optional)	)	
Section II — Hazardous Ingredients	Identity information			
Hazardous Components (Specific Chemical Ide	entity: Common Name(s))	CSHA PEL ACGIH TLY	Other Lir Recomme	
ontains pyrotechnic com	position - a	solid mixture of o	xidizer a	nd fuel t
		e classified as 1.		
S.Departement of Trans				
ring normal handling a		O CHEMICAL COMPOSI	CION 13 B	ADOSEU
	9			
		Specific Gravity (HgO = 1).		T
Section III — Physical/Chemical Chemical Chemica	naracteristics N/A			N/A
Soiling Point  Yapor Pressure (mm Hg.)		Melting Point		N/A N/A
	N/A N/A	Melting Point  Evaporation Rate		N/A
Soluting Point  /apor Pressure (mm Hg.)  /apor Density (AIR + 1)  Solutility in Water	N/A	Melting Point		
Solubility in Water STight	N/A N/A	Melting Point  Evaporation Rate		N/A
Soling Point  Vapor Pressure (mm Hg.)  Vapor Density (AIR = 1)  Solubility in Water  Slight  Appearance and Odor	N/A N/A N/A	Melting Point  Evaporation Rate (Buryl Acatals ~ 1)		N/A N/A
Soling Point  Vapor Pressure (mm Hg.)  Vapor Density (AIR - 1)  Solublity in Water  Slight  Appearance and Odor  11 Pyrotechnic Composi	N/A N/A N/A	Melting Point  Evaporation Rate (Buryl Acatals ~ 1)		N/A N/A
Soling Point  Vapor Pressure (mm Hg.)  Vapor Density (AIR - 1)  Solublity in Water  Slight  Appearance and Odor  11 Pyrotechnic Composi  Section IV — Fire and Explosion H	N/A N/A N/A	Merting Point  Evaporation Rate (Butyl Acatals = 1)  ined in a cardboar		N/A N/A
Paper Pressure (mm Hg.)  Paper Pensity (AIR + 1)  Solublity in Water Slight  Appearance and Odor  11 Pyrotechnic Composi  Section IV — Fire and Explosion H  Plant Point (Method Used)  N/A	N/A N/A N/A tion is conta	Melting Point  Evaporation Rate (Buryl Acatals ~ 1)	d casing.	N/A N/A
Paper Pensive (mm Hg.)  Paper Density (AIR = 1)  Solubility in Water  Slight  Appearance and Odor  11 Pyrotechnic Composi  Section IV — Fire and Explosion H  Plash Point (Mathod Used)  N/A	N/A N/A N/A tion is conta	Merting Point  Evaporation Rate (Butyl Acatala = 1)  ined in a cardboar  Flammable Umits N/A	d casing.	N/A N/A
Paper Pressure (mm Hg.)  Paper Pressure (mm Hg.)  Paper Density (AIR - 1)  Solublity in Walet  Slight  Appearance and Odor  11 Pyrotechnic Composi  Section (V — Fire and Explosion H  Plash Point (Method Used)  N/A  Extinguishing Media  Flood with water if sm  Special Fire Fighting Procedures	N/A N/A N/A tion is conta	Merting Point  Evaporation Rate (Butyl Acetals = 1)  ined in a cardboar  Flammable Umits  N/A  fireworks is invo	d casing.	N/A N/A
Paper Pressure (mm Hg.)  Paper Density (AIR + 1)  Solublify in Water  Slight  Appearance and Odor  All Pyrotechnic Composi  Section IV — Fire and Explosion H  Plash Point (Method Used)  N/A  Extinguishing Media  Flood with water if sm  Special Fire Fighting Procedures  Do not use suffocation	N/A N/A N/A tion is conta	MeRing Point  Evaporation Rate (Butyl Acatala = 1)  ined in a cardboar  Flammable Umits  N/A  fireworks is invo	d casing.  LEL  N/A  lved  r own oxy	N/A N/A UEL N/A
Paper Pensive (mm Hg.)  Paper Density (AIR - 1)  Solublify in Water  Slight  Appearance and Odor  11 Pyrotechnic Composi  Section (V — Fire and Explosion H  Pash Point (Method Used)  N/A  Extinguishing Media  Flood with water if sm  Special Fire Fighting Procedures	N/A N/A N/A tion is conta	MeRing Point  Evaporation Rate (Butyl Acatala = 1)  ined in a cardboar  Flammable Umits  N/A  fireworks is invo	d casing.  LEL  N/A  lved  r own oxy	N/A N/A UEL N/A

27

ltam	2

Section V -	Reactivity Data		,				, i
Stability	Justaple	Conditions to	Avoid	flames,	smoking		15.
	Stable						
incompatibility (	Materials to Avoid)	Exposure	to water	may cause	items	to deterio	orate.
	mposition or Byproduc		2 2 2 2				) (
Hazardous Polymerization	May Occur	Conditions to		las may bo	produc	ed in a fin	
	Will Not Occur		,	-			
Section VI -	Health Hazard	Data					
Route(s) at Entry	inhau	ation?	Skin	?		Ingestion?	
	Acute and Chronic) Exposure to	3 V V V 23 A	tems does	not pose	any he		
Carcinogenicity:	МТРТ	No	IAR	Monographs?	)	OSHA Regulated?	No
Signs and Sympt	oms of Exposure	N/A		2			
Madical Condition Generally Aggrav	ns eled by Exposure	N/A					
Emergency and	First Ald Procedures	N/A					
Dealles VIII	- Precautions fo	a Cata Mandillan	and Hee				
	in Case Meterial is	And the latest and th		of spille	d mate	rial. Care	fully pick
							any exposed
Waste Disposal I	chemical co	mposition w	ith a nat	ural-fiber	brush	<b>4</b>	
Avoid or	a Taken in Handling in nen flames. (eep shippin	smoking, a			es (abo	VP 120 F.	).
Other Precaution	None						
Saction Villi	- Control Meas	TPAG	-		-		
	ection (Specify Type)		and the second				
Ventilation	Local Exhaust	ne requred	when hand	Special Special	120	ems.	
	Mechanical (General)	N/A		Other	N/a		
Protective Gloves		N/A		ye Protection	N/A		
finance care disease.	None :	required	L		N/A		
Work/Hygienic Pr		N/A					
		o smoking i	n vicini	v of fire	orks		

# REPRESENTANT DOCUMENT REPRESENTING IMPORTANT DOCUMENT REPRESENTATION OF THE PROPERTY OF THE PR difficate Flame Resistance

REGISTRATION APPLICATION NUMBER

F140.1



ISSUED BY

TENT PRODUCTS DESCRIBED HEREIN MANUFACTURERS OF THE FINISHED **EVANSVILLE, INDIANA 47725** 

Order Number

Date of Manufacture

03/25/02

(or are inherently noninflammable) and were supplied to: This is to certify that the materials described have been flame-retardant treated

**EDINA MN 55439 DBA APRES PARTY RENTAL** APRES INC 7625 CAHILL RD

Certification is hereby made that:

chemical and that the application of sald chemical was done in conformance with California The method of the FR chemical application is: Fire Marshal Code, equal to exceeds NFPA 701, CPAI 84, ULC 109. The articles described on this Certificate have been treated with a flame-retardant approved

Serial #

8020630C (9)

Description of item certified: FI EXP CAT MID CUST 20x10

Flame Retardant Process Used Will Not Be Removed By Washing And Is Effective For The Life Of The Fabric

Name of Applicator of Flame Resistant Finish SNYDER MFG NEW PHILADELPHIA OH

Signed:

TENT DEPARTMENT - ANCHOR INDUSTRIES INC.

# DEPERENCE DE LE PROPERTANT DOCUMENT REPRESENTATION DE LE PROPERTIE DE LA PORTIE DEL PORTIE DE LA PORT ifficate of Flame Resistance

REGISTRATION APPLICATION NUMBER

F121.4



SSUED BY INDUSTRIES INC.

TENT PRODUCTS DESCRIBED HEREIN MANUFACTURERS OF THE FINISHED **EVANSVILLE, INDIANA 47725** 

> Date of Shipment 3/17/2006

Tent Identification

04237646

(or are inherently noninflammable) and were supplied to: This is to certify that the materials described have been flame-retardant treated

**EDINA MN 55439** 7625 CAHILL RD **DBA APRES PARTY RENTAL** APRES INC 643490

Certification is hereby made that:

Fire Marshal Code. All fabric has been tested and passes NFPA 701-99, CPAI 84, ULC 109. chemical and that the application of said chemical was done in conformance with California The articles described on this Certificate have been treated with a flame-retardant approved

Serial #

8020610C(1)

Description of item certified:

FI CATENARY EXP TOP 20X20 BLUE 1022575A/WHITE 1022505A

Flame Retardant Process Used Will Not Be Removed By Washing And Is Effective For The Life Of The Fabric

IOHN BOYLE STATESVILLE NO

<u> 리디티디티티티티디디디티티</u>

SPECIAL EVENTS DIVISION - ANCHOR INDUSTRIES INC.



# COLUMBIA -HEIGHTSREDISCOVER THE HEIGHTS

#### **PLANNING COMMISSION**

AGENDA SECTION	PUBLIC HEARINGS
MEETING DATE	MAY 7, 2024

ITEM:

Zoning Ordinance Amendment to amend 9.106 General Development Standards (M) Landscaping and Screening to include Tree Preservation and Planting Standards

**DEPARTMENT:** Community Development

BY/DATE: Andrew Boucher, City Planner
April 18, 2024

CASE NUMBER: 2024-PZ04

**APPLICANT:** The City of Columbia Heights

**LOCATION:** Citywide

**REQUEST:** Zoning Ordinance Amendment

**PREPARED BY:** Andrew Boucher, City Planner

#### INTRODUCTION:

At the April Work Session, City Council discussed a potential amendment to City Code 9.106 General Development Standards in relation to amending Landscape and Screening Requirements to include Tree Preservation and Planting Standards and directed the City Planner and Urban Forester to prepare a zoning text amendment for the May 7, 2024 Planning Commission meeting. Tree preservation ordinances were examined by peer-reviewing other cities such as Fridley, New Hope, Shakopee, St. Anthony's Village, Maple Grove, and Minneapolis for key components. Fridley, St. Anthony's Village, and Minneapolis do not have tree preservation ordinances. Additionally, staff have consulted with the League of Minnesota Cities and the City Forester for their guidance on what a model ordinance should include.

#### **SUMMARY OF CURRENT STATUS:**

At the time, staff felt it was necessary to amend the existing ordinances to establish a process to include the City Forester in development review and adopt standards aligned with industry and agency best practices as well as reflecting the securities and letter of credit language that is seen across municipalities. The ordinance currently does not reflect the most up-to-date information, standards, or processes that ensure successfully mature tree canopies or preservation of the existing canopy.

The 6<sup>th</sup> U.S. Circuit Court of Appeals in F.P. Development, LLC vs. Charter Township of Canton, Michigan found that, Canton's ordinance classification of certain trees as "significant trees", created permitting requirements, restricted tree removal, and required mitigation for removal. A property owner that removed trees was required to either pay into a town fund or replant trees; the town enforced action against a developer that removed 159 trees and argued that, under the ordinance, the developer had to replant trees or pay the town approximately \$50,000. The 6<sup>th</sup> Circuit found that the ordinance violated the Fifth Amendment's "unconstitutional conditions" doctrine, if a permit is conditioned on the waiver of constitutional rights, then the local government permitting may be found unconstitutional.

Local governments may choose whether and how a permit applicant mitigates developmental impacts, but they must establish an "essential nexus and rough proportionality to those impacts" and "make some sort of

individualized determination that the required mitigation is related both in nature and extent to the impact of the proposed development."

#### **ZONING ORDINANCE AMENDMENT**

By using the most recent versions of the ANSI A300 and ISA Best Management Practices for tree management during construction as well as the MN DNR "Pocket Guide to Planting Trees", the amendment to City Code (9.106 General Development Standards) to include tree preservation language and planting standards in the Landscaping and Screening section reflects industry and agency standards and best practices. In this regard, the following Zoning Ordinance modifications are recommended by Staff with the full draft ordinance attached:

- 1) Amending 9.106 M to read as "Tree Preservation and Planting Standards for Landscaping and Screening" and including language recognizing the value and benefits to preserving and increasing tree canopy cover of Columbia Heights by protecting and preserving mature trees during construction and development.
- 2) Adopting ANSI A300 Part 5 Management of Tres and Shrubs During Site Planning, Site Development, and Construction & ISA Best Management Practices Managing Trees During Construction and apply these industry and agency standards, definitions, and best practices to all demolition, building permit applications, land alteration permits, public or private, that require a survey. A construction tree inventory plan and tree protection plan shall be reviewed, approved, and inspected by the City Forester and replacement policy calculations shall be subject to a size-based replacement policy.
- 3) Defining criteria for the removal of protected and removable trees; protected trees may be removed within the footprint of the building pad of a new or remodeled building, or within a 10' radius of the footprint as well as within driveways and parking areas meeting all other City ordinances as well as establishing replacement requirements, exemptions, and the process for removing protected trees that are dead, diseased, or hazardous.
- 4) Establishing protected tree varieties, soil volume requirements, definitions and rules for calculating soil volume in Table 1, Table 2, and Appendix B, respectively.
- 5) Updating the letter of credit or other security language to reflect the estimated cost of landscaping and/or screening and including language stating that the property owner is responsible for continued maintenance of landscaping and screening materials to remain in compliance with the requirements of this section, plant material that shows signs of disease shall be

#### **Staff Review**

The Public Works Department, Police Department, and Fire Department have been provided copies of the application materials and had no concerns amending the Landscaping and Screening requirements to include Tree Preservation and Planting Standards. The proposed zoning text amendment is subject to review by the City Attorney for the purposes of determining if the proposed ordinance establishes an essential nexus and rough proportionality between the impact of the development and the standard required by code; the ordinance must also document an individualized determination process after the standards are applied.

Section 9.104 (F) of the Zoning Ordinance outlines certain findings of fact that must be met in order for the City to grant approval for a zoning amendment. The findings are as follows:

(a) The amendment is consistent with the comprehensive plan.

The City's 2040 Comprehensive Plan identifies community resilience, climate adaptation, public health, equity, and sustainability as Emerging Topics. One of the key land use goals identified in the 2040 Comprehensive Plan includes enhancing community gateways, prioritizing landscaping and other forms of buffering between uses, and continuing the City's participation in Tree City USA.

(b) The amendment is in the public interest and is not solely for the benefit of a single property owner.

A healthy, resilient and robust urban forest, tree canopy, and landscaping enhances the aesthetic, environmental, and economic well-being of the City by establishing buffers between non-compatible land uses, screen unsightly views, reduce noise and glare, minimize stormwater runoff as well as offer carbon sequestration, erosion mitigation, and reduction of the urban heat island effect.

(c) Where the amendment is to change the zoning classification of a particular property, the existing use of the property and the zoning classification of property within the general area of the property in question are compatible with the proposed zoning classification.

The amendment is not to change the zoning classification of a particular property and the existing use is compatible with the general area of the property.

(d) Where the amendment is to change the zoning classification of a particular property, there has been a change in the character or trend of development in the general area of the property in question, which has taken place since such property was placed in its current zoning classification. The amendment is not to change the zoning classification of a particular property.

#### **RECOMMENDATION**

Staff recommends that the Planning Commission recommend the following to the City Council:

A. Approval of the Zoning Ordinance Amendment which amends City Code 9.106 General Development Standards and establishes Tree Preservation and Planting Standards for Landscaping and Screening as presented.

#### **RECOMMENDED MOTION(S):**

**MOTION:** Move to waive the reading of draft Ordinance amendment No. 1696, there being ample copies available to the public.

**MOTION:** Move to recommend that the Planning Commission give a positive recommendation on draft Ordinance amendment No. 1696 to City Council to approve draft Zoning Ordinance Amendment No. 1696 as presented.

#### ATTACHMENT(S):

Work Session Memo from April 1, 2024 Draft Ordinance No. 1696 Application **Existing Code Proposed Code** LMC Recommendations Maple Grove Code New Hope Code Shakopee Code **Public Hearing Notice** 





#### CITY COUNCIL WORK SESSION MEETING

AGENDA SECTION	WORK SESSION ITEM
MEETING DATE	APRIL 1, 2024

ITEM: Update to 9.106 General Development Standards to Include Tree Preservation	
BY/DATE: Andrew Boucher, City Planner April 1, 2024	
apply by adding an " <b>X</b> " in front of the selected text below)	
_Thriving and Vibrant Destination Community	
_Strong Infrastructure and Public Services	
<b>X</b> Sustainable	

#### **BACKGROUND:**

Tree preservation, landscaping, and the urban canopy have been identified by the City of Columbia Heights through 2040 Comprehensive Plan goals per Land Use and Redevelopment Goals and Policies to provide a natural buffer between uses and promote community health. However, the current Zoning Code does not specifically address tree preservation or planting standards and should include measures to ensure the long-term health and safety are maintained during the development process and so trees can mature in a way that they are productive and beneficial to the urban canopy.

The City's 2040 Comprehensive Plan identifies community resilience, climate adaptation, public health, equity, and sustainability as Emerging Topics. One of the key land use goals identified in the 2040 Comprehensive Plan includes enhancing community gateways, prioritizing landscaping and other forms of buffering between uses, and continuing the City's participation in Tree City USA. By using the most recent versions of the ANSI A300 and ISA Best Management Practices for tree management during construction as well as the MN DNR "Pocket Guide to Planting Trees", the amendment to City Code (9.106 General Development Standards) to include tree preservation language and planting standards in the Landscaping and Screening section would reflect industry and agency standards and best practices.

Columbia Heights can maintain and enhance the urban canopy by:

- Applying preservation, protection, and replacement standards of Protected Trees to all permits that
  require a survey and including the City Forester in the review process to approve tree inventory and
  protection plans as well as conducting inspections.
- Establishing standards for the removal of protected and removable trees as well as newly planted and replacement trees to ensure diversity and resiliency of the canopy, soil volume requirements and formulas for calculating soil volume, and defining protected tree varieties.
- Defining replacement requirements based on size and plantings in accordance with the standards set forth in the MN Department of Natural Resources publication "Pocket Guide to Planting Trees"
- Adjusting the letter of credit or other security, as acceptable to the city, from 10% of the tree, landscaping, and screening estimated cost to an amount equal to the estimated cost. The letter of

credit or other security as acceptable to the city, or portions, thereof, shall be forfeited to maintain and/or replace materials for a period of time to include at least two growing seasons. A portion of the letter of credit or other security as acceptable to the City may be released after one growing season; after two growing seasons, the security can be released minus costs incurred through damage or replacement.

#### **SUMMARY OF CURRENT STATUS:**

At the time, staff felt it was necessary to amend the existing ordinances to establish a process to include the City Forester in development review and adopt standards aligned with industry and agency best practices as well as reflecting the securities and letter of credit language that is seen across municipalities. The ordinance currently does not reflect the most up-to-date information, standards, or processes that ensure successfully mature tree canopies or preservation of the existing canopy.

The 6<sup>th</sup> U.S. Circuit Court of Appeals in F.P. Development, LLC vs. Charter Township of Canton, Michigan found that, Canton's ordinance classification of certain trees as "significant trees", created permitting requirements, restricted tree removal, and required mitigation for removal. A property owner that removed trees was required to either pay into a town fund or replant trees; the town enforced action against a developer that removed 159 trees and argued that, under the ordinance, the developer had to replant trees or pay the town approximately \$50,000. The 6<sup>th</sup> Circuit found that the ordinance violated the Fifth Amendment's "unconstitutional conditions" doctrine, if a permit is conditioned on the waiver of constitutional rights, then the local government permitting may be found unconstitutional.

Local governments may choose whether and how a permit applicant mitigates developmental impacts, but they must establish an "essential nexus and rough proportionality to those impacts" and "make some sort of individualized determination that the required mitigation is related both in nature and extent to the impact of the proposed development."

Tree preservation ordinances were examined by peer-reviewing other cities such as Fridley, New Hope, Shakopee, St. Anthony's Village, Maple Grove, and Minneapolis for key components. Fridley, St. Anthony's Village, and Minneapolis do not have tree preservation ordinances. Additionally, staff has consulted with the League of Minnesota Cities and the City Forester for their guidance on what a model ordinance should include.

#### **STAFF RECOMMENDATION:**

Staff recommends that the City Council direct staff on whether to pursue a tree preservation and planting standards ordinance and have the City Attorney review the proposed language for purposes of determining if the ordinance establishes an essential nexus and rough proportionality and documents an individualized determination process after applying the standards.

#### **ATTACHMENT(S):**

Existing Code
Proposed Code
Tree Preservation – League of Minnesota Cities
New Hope Tree Preservation and Replacement Ordinance
Shakopee Tree Preversation Ordinance
Maple Grove Tree

#### **DRAFT**

#### **ORDINANCE NO. 1696**

# AN ORDINANCE AMENDING CHAPTER 9.106 OF THE CITY CODE OF 2005 TO AMEND GENERAL DEVELOPMENT STANDARDS AND INCLUDE TREE PRESERVATION AND PLANTING STANDARDS FOR LANDSCAPING AND SCREENING

The City of Columbia Heights does ordain:

#### Section 1

The definition of the term "Tree Preservation and Planting Standards for Landscaping and Screening," as provided in Section 9.106 of the City Code of 2005, is hereby established to read as follows:

- (M) Tree Preservation and Planting Standards for Landscaping and Screening.
  - (1) Purpose. The City of Columbia Heights recognizes the great value trees, landscaping, and screening provide to all residents of the City. A healthy, resilient, and robust urban forest enhances the aesthetic, environmental, and economic well-being of the City. Tree preservation and planting standards, landscaping and screening requirements are established to buffer non-compatible land uses, screen unsightly views, reduce noise and glare, minimize storm water runoff, and generally enhance the quality and appearance of development within the community.
    - a. Preserve and increase the tree canopy cover of Columbia Heights by protecting mature trees throughout the City.
    - b. Protect and enhance property values by conserving trees.
    - c. Improve quality of life for all stakeholders, including residents, visitors, and wildlife.
    - d. Preserve and increase the environmental services provided by the urban forest including sequestration of CO2, erosion and stormwater mitigation, reduction of air pollutants, reduction of the urban heat island effect, and reduction of noise pollution.
    - e. Protect and maintain healthy trees in the development and building permit process. Protect and maintain healthy trees by ensuring best tree protection practices during construction and development.
  - (2) Preservation, protection, and replacement of Protected Trees:
    - a. This ordinance applies to all demolition, building permit applications, and land alteration permits, public or private, that require a survey.
    - b. Definitions:
      - i. Protected Tree: Any tree variety on the List of Protected Tree Varieties as maintained and published by City staff with a diameter of 6" or greater as measured at 4.5' above ground (DBH, Diameter at Breast Height). The List of Protected Tree Varieties may be amended from time to time.
      - ii. Removable Tree: Any tree not defined as a Protected Tree.
      - iii. City-Owned Tree: Any tree originating within the City right-of-way or originating from a City park or City-owned property.
    - c. Demolition and building permit applications must include a construction tree inventory plan indicating the location, species, and diameter of the trunk at 4.5' above the ground

(DBH) for all Protected Trees on the property and City-Owned Trees on or adjacent to the construction site. The plan must also indicate any Protected Trees that are proposed to be removed, as well as their replacement tree(s) location, species, and size. Applications must also include a tree protection plan describing in detail how Protected Trees and City-Owned Trees will be preserved and protected during construction. The tree protection plan shall follow the standards as presented in the most recent version of the following publications:

- i. ANSI A300 Part 5- Management of Trees and Shrubs During Site Planning, Site Development, and Construction
- ii. ISA Best Management Practices- Managing Trees During Construction
- d. The construction tree inventory plan and tree protection plan must be reviewed and approved by the City Forester. Approved tree protection measures shall be fully installed and inspected by City staff prior to commencement of any construction activities or vehicular traffic on site.
- e. During the demolition and building process, the permit holder shall not leave any Protected Tree or adjacent City-owned tree without sufficient guards and protections to prevent injury to the protected tree during construction. Tree protection shall follow the standards as presented in the publications listed above (3.b.). City Forestry Staff monitoring is required for all projects with affected Protected Trees and/or replacement trees. Replacement trees will be monitored for three (3) years to ensure proper establishment.
- f. Protected Tree varieties that are less than 6" in caliper must be moved to another location on the property if possible. Exceptions must be granted in writing by the City Forester.
- g. If a Protected Tree is removed, except as allowed for in paragraph 5 below, it is subject to a size-based replacement policy.
  - i. Protected trees with DBH 6"-15" are subject to a 2:1, "two for one" replacement requirement.
  - ii. Protected trees with DBH 15"-20" are subject to a 3:1, "three for one" replacement requirement.
  - iii. Protected trees with DBH 20"-25" are subject to a 4:1, "four for one" replacement requirement.
  - iv. Protected trees with DBH >25" are subject to a 5:1, "five for one" replacement requirement.
  - v. Replacement trees must be varied by species and are subject to approval by the City Forester.
  - vi. Replacement trees are subject to the size and diversity requirements as outlined below.
  - vii. A payment of \$400 for each tree may be made to the City in lieu of planting replacement trees where sufficient space does not exist on the property. Payments will support the planting of replacement trees by City staff on City property.
  - viii. Replacement trees shall be planted according to the standards set forth in the MN Department of Natural Resources publication "A Pocket Guide to Planting Trees". All replacement trees are subject to inspection by City staff for a period

of 2 years beginning the day of planting. Any trees determined to be unhealthy or poorly established during this period shall be subject to replacement.

- (3) Removal of Protected and Removable Trees:
  - a. Protected Trees may be removed in the following areas:
    - i. Within the footprint of the building pad of a new or remodeled building, or within a 10' radius of the footprint.
    - ii. Within driveways and parking areas meeting all other City ordinance requirements.
  - b. Protected Trees removed in accordance with sections (i.) and (ii.) above are required to be replaced at a rate of 1:1, "one for one." Replacement trees are subject to all requirements listed in paragraph (3.) above.
  - c. Removable Trees may be removed for any development or building permit without replacement.
  - d. If Protected Trees are dead, diseased, or hazardous their removal must be approved in writing by the City Forester before removal. Dead, diseased, or hazardous trees are not subject to replacement requirements.
- (4) Exemptions from Tree Preservation Ordinance: Tree removal on property with an existing building or structure that is not being modified is exempt from this ordinance.
- (5) Standards for Newly Planted Trees and Replacement Trees
  - a. Landscaping and screening.
    - i. Landscape plan required. A landscape plan is required for all new commercial, industrial, institutional, and multi-family development. For development having an anticipated construction value in excess of \$750,000, the landscape plan must be prepared by a landscape architect registered in the State of Minnesota. Said landscape plan shall include the location, size, quantity, and species of all existing and proposed plant materials.
    - ii. *Design considerations.* The following design concepts and requirements should be considered when developing a landscape plan for submittal to the city:
      - 1. To the maximum extent possible, the landscape plan shall incorporate existing vegetative features on the site.
      - 2. The overall composition and location of landscaped areas should complement the scale of the development and its surroundings.
      - 3. The use of native species is preferred in all landscaping choices, and a minimum of 80% of all plants used shall be native to MN.
      - 4. The City of Columbia Heights is committed to enhancing the diversity and resiliency of its urban forest. A variety of trees and shrubs shall be used to provide visual interest year-round and meet diversity requirements. No more than 25% of the required number of trees or shrubs may be comprised of any one species or genus. No less than 50% of the required number of trees shall be over-story deciduous trees and no less than 10% shall be coniferous. New trees and replacement trees shall be planted according to the standards set forth in the MN Department of Natural Resources publication "A Pocket Guide to Planting Trees". All replacement trees are subject to inspection by City staff for a period of 3 years beginning the day of

- planting. Any trees determined to be unhealthy or poorly established during this period shall be subject to replacement.
- 5. Final slopes greater than 3:1 will not be permitted without special treatment such as terracing, retaining walls or special ground covers.
- 6. All plant materials shall meet the minimum size standards listed in Table 1; all planting locations shall meet the soil volume requirements for the plant material listed in Table 2. Soil volume requirements must be met by contiguous, uncompacted soil suitable for the plant type. Soil depth beyond 3 feet shall not be counted towards soil volume requirements. Landscaped areas should be of adequate size to allow proper plant growth, protect plantings from both pedestrian and vehicular traffic, and provide adequate area for plant maintenance. Definitions and rules for calculating soil volume provided in Appendix B.

Table 1: Plant Size Requirements

**Plant Type Minimum Size at Planting** Trees Evergreen-over-story 6 feet in height 6 feet in height Evergreen—ornamental 2.5 inches diameter, measured 2 feet from Deciduous-over-story base Deciduous-ornamental 2 inches diameter, measured 2 feet from base **Shrubs** 2 feet in height Evergreen Deciduous 2 feet in height 3 feet in height Screening shrubs-either

Table 2: Soil Volume

#### Requirements

Expected Tree Size at Maturity	Minimum Soil Volume Requirement (ft³)
Small trees: 10-25 ft crown spread, 8-12" mature DBH	400
Medium trees: 25-35 ft crown spread, 12-18" mature DBH	800
Large trees: 35+ ft crown spread, 18"+ mature	1200



DBI	

Appendix A: List of Protected Tree Varieties

Common Name	Botanical Name
Birch	Betula spp.
Buckeye, Ohio	Aesculus glabra
Catalpa, Northern	Catalpa speciosa
Cedar, Eastern Red	Juniperus virginiana
Cedar, Northern White	Thuja occidentalis
Elm (except Siberian/Asian elms)	Ulmus spp. (Except U. pumila)
Fir, White	Abies concolor
Hackberry	Celtis occidentalis
Hemlock, Eastern	Tsuga canadensis
Hickory	Carya spp.
Honey locust	Gleditsia triacanthos
Ironwood	Ostrya virginiana
Kentucky coffee	Gymnocladus dioica
Linden	Tilia spp.
Maple, Black	Acer nigrum
Maple, Red	Acer rubrum
Maple, Sugar	Acer saccharum
Mountain ash	Sorbus spp.
Oak	Quercus spp.
Pine, Red	Pinus resinosa
Pine, White	Pinus strobus
Spruce, Norway	Picea abies
Spruce, White	Picea glauca
Walnut, Black	Juglans nigra

Appendix B: Definitions and Rules for Calculating Soil Volume

The following definitions apply to soil media for newly planted trees in the City of Columbia Heights:

*Open soil.* Exclusively refers to either uncompacted native soils (no greater than 80% Proctor), or amended soils meeting the Minnesota Department of Transportation standards for approved topsoil, that are not covered by hardscape or paved surfaces.

Available open soil. The uncovered length by width of a planting bed, multiplied by depth of preparation up to 36 inches deep. Most unprepared urban subgrade is highly compacted and does not qualify as available.

Covered soil. Soil volume provided below hardscape or paved surfaces in the form of suspended soil cells or structural soil. Only 25% of the volume of structural soils may be counted towards soil volume requirements.

Shared soil. Soil media shared by more than one tree in a planting bed sharing open soil, or an individual tree in a planting bed that is connected to other open soils via Soil Cells or Structural Soil. Areas of shared soil must have a continuous root path that does not restrict to less than 4 feet wide or 2 feet deep.

*Isolated soil.* Soil media in a tree well or small enclosed planting bed that is not connected to other prepared soil volumes and is totally isolated by hardscape such as driveways, sidewalks, or vaults.

Connected soil. Two or more areas of open soil that are connected below hardscape with either soil cells or structural soil. These connected beds can now qualify as shared soil.

The following standards and exceptions apply to calculating soil volumes:

- 1) The total soil volume provided for a tree shall be calculated in cubic feet by adding the available open soil volume to the available covered soil volume within a 50-foot radius of the tree.
- 2) When total soil volume consists of more than one planter bed or open soil area, those areas must be connected by continuous root paths at least 4 feet wide and 2 feet deep.
- 3) Soil volumes for covered soil shall be calculated by using only the space available to roots and may not include the components providing structure. 90% of the volume of cell-type hardscape suspension systems may be counted towards total soil volume; 25% of the volume of structural soils may be counted towards total soil volume. A maximum depth of 36" may be used when calculating total soil volume; depths beyond 36" may not be counted towards soil volume requirements.
  - (6) Landscaping requirements. Landscaping shall be provided in accordance with the following requirements:
    - a. All required setbacks shall be landscaped with turf grass, native grasses, trees, shrubs, vines, perennial flowering plants, or other pervious ground cover.
    - b. A minimum of one tree shall be planted for every 50 feet of street frontage or fraction thereof. The trees shall be planted within the front yard and may be arranged in a cluster or placed at regular intervals to best complement existing landscape design patterns in the area.
    - c. A minimum of four trees shall be planted for every one acre of lot area covered by buildings, parking areas, loading areas, exterior storage areas and other impervious surfaces.
    - d. Parking areas shall have a minimum of 100 square feet of landscape area and one over- story tree for each 20 spaces or, fraction thereof. The remainder of the landscape area shall be covered with turf grass, native grasses, trees, shrubs, vines, perennial flowering plants, or other pervious ground cover.

- (7) *Screening requirements.* Screening shall be provided in accordance with the following requirements:
  - a. All off-street parking areas containing six or more parking spaces and located adjacent to a residential or residentially zoned property, the parking area shall be screened along the boundary with the residential use. Where any commercial or industrial use is located adjacent to or across a public alley from a residential or a residentially zoned property, the commercial or industrial use shall be screened along the boundary with the residential use.
  - b. Exterior storage of materials or equipment, except for allowed retail sales and temporary placement of equipment, shall be screened from all adjacent non-industrial uses and from the public right-of-way.
  - c. Required screening shall consist of a fence, wall, earthen berming and/or vegetation no less than six feet in height and no less than 80% opaque on a year round basis. Said screening shall be located as close to the property line as practicable and no closer than 15 feet from the edge of a public right-of-way.
- (8) *Installation and maintenance.* The following regulations shall govern the installation and maintenance of landscaping and screening materials.
  - a. All landscaping materials and screening materials shall be installed in conjunction with site development and prior to issuance of a final certificate of occupancy.
  - b. A letter of credit or other security as acceptable to the city shall be deposited with the Zoning Administrator, in an amount equal to 100% of the estimated cost of landscaping and/or screening. The letter of credit or other security as acceptable to the city, or portions thereof, shall be forfeited to maintain and/or replace materials for a period of time to include at least two growing seasons. A portion of the letter of credit or other security as acceptable to the city may be released after one growing season as determined by the Zoning Administrator. The property owner shall be responsible for continued maintenance of landscaping and screening materials to remain in compliance with the requirements of this section. Plant materials that show signs of disease or damage shall be promptly removed and replaced within the next planting season.
  - c. The property owner shall be responsible for continued maintenance of landscaping and screening materials to remain in compliance with the requirements of this section. Plant materials that show signs of disease or damage shall be promptly removed and replaced within the next planting season.
- (9) Screening of parking areas from adjacent properties. All parking and loading areas (including drive-through facilities, pump island service areas and stacking spaces) abutting a public street or sidewalk shall provide:
  - a. A landscaped frontage strip at least five feet wide along the public street or sidewalk. If a parking area contains over 100 spaces, the minimum required landscaped frontage strip shall be increased to eight feet in width.
  - b. Screening consisting of either a masonry wall, fence, berm or hedge or combination that forms a screen a minimum of three feet in height, a maximum of four and one half feet in height, and not less than 50% opaque on a year-round basis. For reasons of personal safety and security, parking lot screening should allow clear visibility of pedestrians above the three-foot high viewing range.

c. Trees shall be planted at regular intervals of no greater than 50 feet within the frontage strip.

#### Section 2

	This	Ordinance:	shall be in	າ full force and	effect from a	ınd after 30 dav	ys after its passag
--	------	------------	-------------	------------------	---------------	------------------	---------------------

First Reading: Offered by: Seconded by: Roll Call:	
Second Reading: Offered by: Seconded by: Roll Call:	
Date of Passage:	
Attest:	Amáda Márquez Simula, Mayor
Sara Ion, City Clerk/Council Secretary	<del></del>

Item 3.



# ZONING AMENDMENT APPLICATION ORDINANCE NO.: 9.104 (F)

This application is subject to review and acceptance by the City. Applications will be processed only if all required items are submitted.

PROPERTY INFORMATION
Project Address/Location: Citywide
Legal Description of property:
Present zoning of property:
Duamaged remines of managed in
Section Number of text to be changed: 9.106 General Development Standards - Landscaping & Screening
Company/Individual (please print):
Contact Person (please print):
Mailing Address:
City: State: Zip:
Daytime Phone: Cell Phone:
E-mail Address:
Signature/Date:
APPLICANT:
Company/Individual (please print): City of Columbia Heights - Community Development
Contact Person (please print): Andrew Boucher
Mailing Address: 3989 Central Avenue NE
City: Columbia Heights State: MN 7in: 55421
Daytime Phone: 763-706-3673 Cell Phone: aboucher@columbiaheightsmn.gov
F-mail Address: aboucher@columbiaheightsmn.gov
Signature/Date: Bo when
Disclaimer: Applicant's name, contact information and a summary of the proposed application may be made available on the city's website as part of public record.

# COLUMBIA (B) HEIGHTS

REASON FOR REQUEST (please provide a written narrative that explains how the existing use of the property and the zoning classification of other properties within the general area are compatible with the proposed zoning classification. Also describe whether there has been a change in the character or trend of development in the general area that has taken place since the property was originally placed in its current zoning classification. If applicable, provide the existing text that you are requesting be changed and provide the proposed text.)

FOR OFFICE USE ONLY		
CASE NO:		
APPLICATION REC'D BY:	DATE APPLICATION REC'D:	
\$1000 APPLICATION FEE REC'D:	RECEIPT NUMBER:	

Revised June 2017

#### (M) Landscaping and screening.

- (1) *Purpose.* Landscaping and screening requirements are established to buffer non-compatible land uses, screen unsightly views, reduce noise and glare, minimize storm water runoff, and generally enhance the quality and appearance of development within the community.
- (2) Landscape plan required. A landscape plan is required for all new commercial, industrial, institutional and multi-family development. For development having an anticipated construction value in excess of \$750,000, the landscape plan must be prepared by a landscape architect registered in the State of Minnesota. Said landscape plan shall include the location, size, quantity and species of all existing and proposed plant materials.
- (3) Design considerations. The following design concepts and requirements should be considered when developing a landscape plan for submittal to the city:
- (a) To the maximum extent possible, the landscape plan shall incorporate existing vegetative features on the site.
- (b) The overall composition and location of landscaped areas should complement the scale of the development and its surroundings.
- (c) Landscaped areas should be of adequate size to allow proper plant growth, protect plantings from both pedestrian and vehicular traffic, and provide adequate area for plant maintenance.
- (d) A variety of trees and shrubs should be used to provide visual interest year round. No more than 50% of the required number of trees or shrubs may be comprised of any one species. No less than 25% of the required number of trees shall be overstory deciduous trees and no less than 25% shall be coniferous.
- (e) Final slopes greater than 3:1 will not be permitted without special treatment such as terracing, retaining walls or special ground covers.
  - (f) All plant materials shall meet the following minimum size standards:

Plant Type	Minimum Size at Planting		
Plant Type	Minimum Size at Planting		
Trees			
Evergreen	6 feet in height		
Deciduous-over-story	2.5 inches diameter, measured 2 feet from base		
Deciduous-ornamental	2 inches diameter, measured 2 feet from base		
Shrubs	•		
Evergreen	2 feet in height		
Deciduous	2 feet in height		

Screening shrubs-either	3 feet in height

- (4) Landscaping requirements. Landscaping shall be provided in accordance with the following requirements:
- (a) All required setbacks shall be landscaped with turf grass, native grasses, trees, shrubs, vines, perennial flowering plants, or other pervious ground cover.
- (b) A minimum of one tree shall be planted for every 50 feet of street frontage or fraction thereof. The trees shall be planted within the front yard and may be arranged in a cluster or placed at regular intervals to best complement existing landscape design patterns in the area.
- (c) A minimum of four trees shall be planted for every one acre of lot area covered by buildings, parking areas, loading areas, exterior storage areas and other impervious surfaces.
- (d) Parking areas shall have a minimum of 100 square feet of landscape area and one over- story tree for each 20 spaces or, fraction thereof. The remainder of the landscape area shall be covered with turf grass, native grasses, trees, shrubs, vines, perennial flowering plants, or other pervious ground cover.
- (5) *Screening requirements.* Screening shall be provided in accordance with the following requirements:
- (a) All off-street parking areas containing six or more parking spaces and located adjacent to a residential or residentially zoned property, the parking area shall be screened along the boundary with the residential use. Where any commercial or industrial use is located adjacent to or across a public alley from a residential or a residentially zoned property, the commercial or industrial use shall be screened along the boundary with the residential use.
- (b) Exterior storage of materials or equipment, except for allowed retail sales and temporary placement of equipment, shall be screened from all adjacent non-industrial uses and from the public right-of-way.
- (c) Required screening shall consist of a fence, wall, earthen berming and/or vegetation no less than six feet in height and no less than 80% opaque on a year round basis. Said screening shall be located as close to the property line as practicable and no closer than 15 feet from the edge of a public right-of-way.
- (6) *Installation and maintenance.* The following regulations shall govern the installation and maintenance of landscaping and screening materials.
- (a) All landscaping materials and screening materials shall be installed in conjunction with site development and prior to issuance of a final certificate of occupancy.

- (b) A letter of credit or other security as acceptable to the city shall be deposited with the Zoning Administrator, in an amount equal to 10% of the estimated cost of landscaping and/or screening. The letter of credit or other security as acceptable to the city, or portions thereof, shall be forfeited to maintain and/or replace materials for a period of time to include at least two growing seasons. A portion of the letter of credit or other security as acceptable to the city may be released after one growing season as determined by the Zoning Administrator.
- (c) The property owner shall be responsible for continued maintenance of landscaping and screening materials to remain in compliance with the requirements of this section. Plant materials that show signs of disease or damage shall be promptly removed and replaced within the next planting season.
- (7) Screening of parking areas from adjacent properties. All parking and loading areas (including drive-through facilities, pump island service areas and stacking spaces) abutting a public street or sidewalk shall provide:
- (a) A landscaped frontage strip at least five feet wide along the public street or sidewalk. If a parking area contains over 100 spaces, the minimum required landscaped frontage strip shall be increased to eight feet in width.
- (b) Screening consisting of either a masonry wall, fence, berm or hedge or combination that forms a screen a minimum of three feet in height, a maximum of four and one half feet in height, and not less than 50% opaque on a year-round basis. For reasons of personal safety and security, parking lot screening should allow clear visibility of pedestrians above the three-foot high viewing range.
- (c) Trees shall be planted at regular intervals of no greater than 50 feet within the frontage strip.

#### New Hope

- 4.3 c. Tree preservation and replacement. Landscape plans associated with commercial, industrial, multiple family, or institutional uses shall include measures to preserve or replace significant, preferred trees within any site development or redevelopment projects whenever possible, in accordance with this section of the New Hope City Code.
  - 1. Inspection. With submission of a development application, the tree inspector shall conduct a site inspection and identify significant, preferred trees that may be impacted or lost due to site improvements, grading, and/or utility work associated with the project.
  - Preservation measures. The applicant shall include tree preservation measures on the landscape measures that will be put in place during site construction to protect significant, preferred trees, including:
    - a. Snow fencing or polyethylene laminar safety netting placed at the drip line or critical root zones.
    - b. Installation of signage at all tree protection areas that instructs workers to stay out.
    - c. Erosion control methods.
    - d. Tree removal procedures including directional felling away from existing trees to be saved and trenching to separate root systems prior to bulldozing trees or stumps.
    - e. Coordination of utility planning with tree preservation plan to strategically extend utility connections from the street to the building in a manner that protects trees intended to be saved.
    - f. Measures for preventing changes in soil chemistry due to concrete wash-out and leakage or spillage of toxic materials such as fuels or paints.
    - g. No soil disturbance shall occur within the lot until the tree preservation plan is approved and tree protection measures are in place.
    - h. Builders, contractors, or others working on site shall not fill, stockpile materials, or store equipment or vehicles against the trunk of the tree, in the critical root zone, or under the drip line of a tree to be saved.

#### 3. Replacement.

- a. No tree replacement is required for the following:
  - i. Removal of non-significant, preferred trees.
  - ii. Removal of non-preferred trees/invasive vegetation, nuisance plants or trees that are diseased or dead.
  - iii. Removal of significant, preferred trees within 15 feet of the building footprint of a proposed building or building addition.
- b. Tree replacement will be required for the loss of any significant, preferred trees from the site due to site grading, construction of parking lots, loading areas, open outdoor storage areas, or stormwater management features.
- c. The City will require the replacement of all trees at a one-inch to 0.5-inch ratio.
- d. Replacement trees shall consist of tree(s) from the preferred tree list as defined in section 4-2(b) of the City Code and shall meet the minimum size requirements as set forth in subsection (d)(4)b.1. of this section.

- e. The site landscape plan shall identify tree locations, species, and sizes for replacement trees being planted on site. If the site plan does not offer space for the required number of replacement trees, the city may permit off-site replacement trees planted on public property.
- f. Any replacement tree which is not alive or healthy, as determined by the tree inspector, or which subsequently dies due to construction activity within two years after the date of project closure, shall be removed by the applicant and replaced with a new healthy tree meeting the same minimum size requirements.
- 4. Compliance with plan. The applicant shall implement the tree preservation plan prior to and during any construction. The tree protection measures of the plan shall remain in place until all grading and construction activity is terminated, or until a request is made to and approved by the city. The city shall have the right to inspect the development and/or building site in order to determine compliance with the approved tree preservation plan. The city shall determine whether compliance with the tree preservation plan has been met.

#### Shakopee

#### 151.113 Tree Preservation Regulations

- 1. Purpose. The city regards natural features such as woodlands and bluffs as part of the community's identity, attracting residents and businesses to the area, City Council recognizes that not protecting these assets would have a quantifiable economic, social, and environmental loss. An objective of the city's Comprehensive Plan is to preserve, enhance, and maintain natural wooded areas within the city. This section aims to achieve this objective by encouraging responsible land development through rewarding those who use creative site design and minimize the impact to existing landscape and neighborhood character.
- 2. Regulations. The following requirements and standards shall apply to any tree removal including, a preliminary plat, final plat, minor subdivision, building permit, demolition permit, conditional use permit variance, or grading permit is required by the city on any parcel of land containing a significant tree. The city is authorized to deny or revoke any permits extended by the city for individuals or organizations in violation of this section.
- 3. *Applicability.* The following developments are exempt from the requirements for tree replacement:
  - 1. Any alteration of the tree canopy taking place on a residential property less than two and a half acres in size other than for an initial dwelling;
  - 2. Home gardens or an individual's home landscaping, repairs, and maintenance work;
  - Existing agricultural, horticultural, or silvicultural operations. Expansions of existing agricultural operations will be subject to the requirements for tree replacement;
  - 4. Emergency work to prevent or alleviate immediate damages to life, limb, property, or natural resources. In such event, if tree replacement had been required but for emergency, the obligations of this division (C) shall apply and shall be performed at the earliest reasonable time thereafter;
  - 5. Maintenance of existing infrastructure by the city is exempt from the requirements of this section.
- 4. *Definitions.* For the purpose of this section, the following definitions shall apply unless the context clearly indicates or requires a different meaning.

**APPLICANT.** Any person submitting an application to the city for any activity for which a preliminary plat, final plat, minor subdivision, building permit, demolition permit, conditional use permit, variance, or grading permit is required on land containing a significant

**BASIC INFRASTRUCTURE.** Includes roads, streets, sidewalks, rights-of-way, sanitary sewer, storm sewer, septic tanks, dram fields, water, natural gas, electric, cable television service, drainage ways, and storm ponds.

BUILDABLE LAND. Any land not considered a wetland or easement as defined in the

City Code or a bluff impact zone as defined in the design criteria.

**BUILDING PARAMETER**. The footprint of a building or structure with a distance not to exceed 20 feet in each direction thereof. The area of disturbance on either side of a driveway, when added together, shall not exceed 20 feet.

**CALIPER INCH**. The measurement of a tree trunk measured at 4.5 feet above the root ball.

**COMMON TREE**. Any of the following trees: poplar; red maple; ash; elm; cedar; mulberry; balsam fir; birch; pine; spruce; tamarack; black locust; or other fast growing deciduous trees not listed as an exceptional tree. Trees that are not included in overall tree inventory and are not required to be replaced are ash, buckthorn, willow, fruit trees, cottonwood.

**CONTIGUOUS WOODLAND.** A contiguous tree canopy greater than 2 acres regardless of land ownership.

**DEVELOPMENT**. Any activity for which a preliminary plat, final plat, minor subdivision, building permit, demolition permit, conditional use permit, variance, fence permit, or grading permit is required on land containing a tree.

**DIAMETER AT BREAST HEIGHT** or **DBH**. The diameter of the trunk of a tree measured in inches 4 1/2 feet above the ground from the uphill side of the tree.

**DIAMETER AT ROOT COLLAR** or **DRC**. Used for measuring multi-stem trees. Trees are examined to see if they have a unified crown and are counted at each stem and multiplied by .6. Single trees are measured individually if there is no shared canopy.



**EXCEPTIONAL TREE**. Any of the following trees: oak; hickory; basswood; sugar maple;

black maple; cherry; catalpa; walnut; hackberry; hornbeam; coffee tree; butternut; buckeye; or horse chestnut.

**FORESTRY SPECIALIST.** A state registered land surveyor, civil engineer, landscape architect, forester, or certified arborist, who is capable of identifying a tree by species. Only an arborist can identify and classify trees that are in poor health or considered hazardous.

**HAZARD TREE.** A tree posing a threat to property or people that has visible hazardous defects such as dead wood, cracks, weak branch unions, decay, cankers, root problems, or poor tree architecture as defined by the U.S. Department of Agriculture, Forest Service, Northeastern Area's publication How to Recognize Hazardous Defects in Trees (NA-FR-01-96).

**HIGH PRIORITY AREA**. A group of three or more exceptional trees ten inches DBH or greater with near contiguous canopies or group of any trees that provide a buffer or screening along an adjacent property or street.

**HIGH PRIORITY TREE.** An exceptional tree 15 inches DBH or greater, or any tree the city has a strong desire to preserve and is declared healthy by the city's staff.

**MULTI-STEM TREE.** A group of trees that share both a unified crown and common root stock. The diameter is recorded as the diameter at root collar.

**REPLACEMENT TREE**. A tree that replaces diameter inches of a removed tree. The number of replacement trees required is based off the number of replacement inches calculated with the "remove:replace" ratio.

**RESIDENTIAL BUILDING PERMIT**. A building permit required for the building of an initial dwelling.

**SIGNIFICANT TREE**. A living specimen of a woody plant species that is either an exceptional tree whose diameter is 4 inches or greater DBH; a common tree whose diameter is six inches or greater DBH, or a multi-stem tree with 2 or more stems measuring four inches or greater in diameter measured above the root collar.

**TREE PRESERVATION PLAN**. The tree inventory, site plan, and tree replacement sheet for a site where an applicant proposes to remove a significant tree.

**TREE PROTECTION FENCE**. Orange snow fencing or polyethylene laminate safety netting placed at the critical root zone of a tree to be preserved.

**TREE REPLACEMENT ESTIMATE**. The city's cost for a three inch balled and burlapped tree for the current year. The city is required to get three quotes per year and post the

chosen quote in the current fee schedule.

WOODLAND ALTERATION. Any private or public infrastructure and utility installation, building construction, excavation, grading, clearing, filling, or other earth change on any parcel of land, where any cutting, removal, or killing of a significant tree on any parcel of land will occur. Residential parcels of land less than two and a half acres in size are subject to the requirements in this section only if the WOODLAND ALTERATION for an initial dwelling.

#### WOODLAND ALTERATION PERMIT. A permit to allow woodland alteration.

- 5. Tree preservation plan requirements.
  - 1. *Requirements generally*. All applicants are required to submit and follow the approved tree preservation plan.
  - 2. *Requirements of the tree preservation plan*. The tree preservation plan must be completed by a forestry specialist and meet the following requirements.
    - 1. *Tree inventory*.
      - The tree inventory must include every significant tree on buildable land on the property where the permit is being applied for. In addition to trees on said property, significant trees on adjacent property which have CRZ overlapping onto said property must be inventoried. Each inventoried tree must be tagged with a unique identification number.
      - 2. In circumstances where larger areas of the site are not being altered/graded or have no flexibility in planning around significant trees, the applicant may request permission from the city's Planning Department to use a stratified random sample with a fixed area plot to calculate an estimated tree DBH and species for each stratum. The survey results must be within less than 10% of standard error for each stratum. Plots must be marked to allow for replication of survey if necessary.
      - 3. The applicant must provide a working digital copy and hard copy spreadsheet displaying the following information for each inventoried tree:
        - 1. Identification number;
        - 2. Tree size (DBH or DRC);
        - 3. Tree species;
        - 4. Tree type (common, exceptional, or high priority);
        - 5. On-site or off-site (adjacent property);
        - 6. Critical root zone (if being preserved);
        - 7. Removed or preserved;
        - 8. Whether the tree is within a contiguous woodland or high priority area; and
        - 9. The total diameter inches of both high priority trees and significant trees inventoried must be displayed.

#### 2. Site plan.

- 1. Generally. A scaled drawing of the site including:
  - The location, identification number, and tree type (common, exceptional, or high priority) of all inventoried trees;
  - 2. Proposed trees to remove and preserve:
  - 3. High priority areas and contiguous woodland area;
  - 4. Critical root zones of all trees being preserved along with any area within critical root zone that will be impacted;
  - 5. Proposed construction/grading limits, lot lines, building parameter, basic infrastructure, buildable land, and building footprint/elevation;
  - 6. Locations of tree protection fence and silt fence; and
  - 7. Soil stockpile and parking locations during construction.

#### 2. Additional requirements.

- 1. A survey of the lot meeting all possible requirements of the tree inventory and site plan must be provided to the builder of the lot. The city must be provided a digital copy of the tree survey for each individual lot.
- 2. Note areas with oak wilt, Dutch elm disease. Emerald Ash Borer, invasive plants such as buckthorn or others listed on the current year's State Department of Agriculture's noxious weed list.

#### 3. Tree replacement sheet.

- 1. The tree replacement sheet is a scaled drawing of the site depicting where the replacement trees will be planted.
- 2. The plan must include:
  - 1. Calculations for determination of required replacement trees and landscaping required by division (H) below;
  - 2. Locations of all trees and other plants being installed onsite;
  - 3. Plant list including species, size, and stock type of installed plants;
  - 4. Planting details that meet the city's tree planting specifications; and
  - 5. Easements, right-of-ways, construction limits, building pads, driveways, and basic infrastructure.
- 3. Residential building permit tree preservation plan. The applicant must complete the city's "residential building-tree preservation plan" as their tree preservation plan which includes a survey meeting all requirements of this division (E) to the city.
- 4. *Permit prerequisites*. No woodland alteration, grading, or building permits shall be issued by the city until the applicant has installed

- any required tree protection fencing and it has been inspected and approved by the city.
- 5. Changes to tree preservation plan. Any changes to the tree preservation plan shall be submitted in writing to the city by the applicant for approval. If the change includes any additional significant tree removal, an additional inspection and approval by the city of the tree protection fencing will be required.
- 6. Current tree preservation plan. All information contained in the tree preservation plan must not be more than two years old at the time of submittal. City staff may grant reasonable exceptions to this requirement for residential builders of an individual lot.
- 7. Removal of significant trees. Significant trees required to be removed pursuant to § 130.17, shall be identified as removed on the tree preservation plan and must be removed. Significant trees that are removed for this reason are exempt from the replacement requirements of this division (E).

#### 6. Allowable tree removal.

- 1. Generally.
  - 1. Developers and builders are required to save as many trees as feasible when grading or building a site.
  - 2. When developing the site plan the developer or builder shall:
    - 1. Identify high priority trees and areas (using the tree inventory) that are most worthy of preservation;
    - 2. Locate roads, buildings, utilities, parking areas, or other infrastructure so as to minimize their impacts on exceptional and high priority trees;
    - 3. Preserve trees in groves or clusters recognizing that survivability is greater for groups of trees than individuals;
    - 4. Manipulate proposed grading and the limits of disturbance by changing the elevation/location of building pads, parking lots, and streets, and consider the use of retaining walls to reduce the impact of the trees; and
    - 5. Review all construction factors that influence tree survivability.
- 2. Standards for site developments.

Type of Development	Permitted Removal	Caliper Inches Significant Trees Above Permitted Removal	Caliper Inches High Priority Trees	Excluded Trees and Trees Health Classified "Poor"/Hazard Trees
------------------------	----------------------	---	--	---

Residential buildings 6 units or less during subdivision	30% of inventoried DBH	1:1 DBH inventoried	1:1.5 (remove: replace)	None
Residential 6 units or less after subdivision	100% DBH within building parameter	None	None	None
Commercial. industrial > 6 unit residential buildings	60% of inventoried DBH	1:1 DBH inventoried	1:1.5 (remove: replace)	None
Redevelopment	60% of inventoried DBH	1:1 DBH inventoried	1:1.5 (remove: replace	None

- 1. Tree removal beyond the lot being built on is allowed only for the installation of basic infrastructure. 15% of the inventoried DBH on the buildable land for that lot may be removed without replacement; and
- 2. Removal in excess of this 15% requires replacement of 1:1.5 DBH (remove: replace).
- 3. For any applicant proposing redevelopment of a lot, 30% of the inventoried DBH on the buildable land for the lot being redeveloped is allowed to be removed without replacement. Removal in excess of this 30% requires replacement of 1:1.5 DBH (remove:replace).
- 4. Proposal to remove more than 35% of high priority trees. If an applicant proposes to remove more than 35% of the high priority trees or 25% of a contiguous woodland, based on DBH, the city must be shown site plan alternatives considered by the applicant as evidence an attempt to remove less than said amount of trees was made and an explanation as to why this plan does not work.

#### 7. Tree preservation requirements.

- 1. The applicant must preserve all trees identified to be preserved on the tree preservation plan.
- 2. For grading being done between the dates of April 1 and July 31, the CRZ for an oak tree may be increased due to threat of oak wilt. During this time, wound dressing will be applied immediately after damage of an oak tree takes place.
- 3. A tree shall be considered removed if:
  - 1. More than 30% of the CRZ is compacted over 80% of Standard Proctor or 200 PSI, cut, filled, or paved;

- 2. More than 30% of the circumference of the trunk is damaged;
- 3. The hydrology in the area of preserved trees changes due to site grading; or
- 4. Severe damage to an oak tree takes place between April 1 and July 31.
- 4. Tree protection fence shall be placed outside of the CRZ of trees being preserved. If fencing is not possible, covering and maintaining the CRZ with geotextile fabric and six plus inches of wood-chip mulch will suffice.
- 5. There may be no construction activity within the CRZ of a significant tree located on an adjacent property.

#### 8. Tree replacement standards.

- 1. A replacement tree shall not be any species presently under disease or insect epidemics, considered invasive, or a species that composes a high percentage of the city's urban forest without prior written approval from the city. Recommended species can be found in the city's Forestry Specification Manual.
- 2. Replacement trees must meet the planting size requirements for required landscaping.
- 3. All replacement trees must be installed during appropriate season for that planting stock.
- 4. Replacement trees are not to be installed until exterior construction activities are complete in that area.
- 5. If there are greater or equal to 30 trees that are required, they shall be composed of no more than 10% of one species, 20% of one genus, and 30% of one family. If there are less than 30 trees are required, one species shall make up no more than 25% of the total.
- Replacement trees shall not be planted in a location that will interfere with other infrastructure or be in extreme competition for resources with other trees at maturity.
- 7. The city may accept other vegetative or environmental alternatives proposed by an applicant if those alternatives are monetarily or ecologically equivalent to the value of the replacement trees required by this section.
- 8. Replacement trees shall be planted not more than 18 months from the date of the final approved tree replacement sheet as part of the tree preservation plan. Extensions may be requested in writing to the city.
- 9. If the number of replacement trees cannot be met on-site, the following is required:
  - A cash payment of \$400 per replacement tree shall be provided to the city for the planting of trees that are as close as possible to the site that payment was received for or to subsidize trees sold to the city's residents;
  - 2. Trees may be planted in city-owned or managed land as approved by the city;
  - 3. Replacement trees may be installed on other properties owned by the applicant within the city. If a buffer area as defined by the natural resource corridor map is on said property, replacement trees shall be planted in this area first.

- 9. Unauthorized significant tree removal.
  - Any person, firm, or corporation who removes or causes the loss of a significant tree identified to be preserved on an approved tree preservation plan or without a permit allowing woodland alteration, shall be required to complete 1 of the following as determined by the city:
    - 1. Installation of replacement trees within the same development at a 1:2 DBH (remove:replace); or
    - 2. Payment to the city of \$500 for every one inch of significant tree removed that was unauthorized. Measurement of each tree will be at DBH or diameter of the stump, whichever is readily available. This amount may be taken by the city from the financial security posted by the applicant for tree replacement, if any. A minimum of \$15,000 payment will be required if measurements are unavailable.
  - 2. This provision also applies to a conservation easement area that is disturbed during or after development as well as removing a publicly managed tree of any size without written city authorization.
  - 3. The city may withhold permits from any person, firm, or corporation who fails to complete the requirements above.

#### 10. Financial security.

- 1. The applicant shall provide the city with a cash escrow, or other form of security that the city deems acceptable, in the amount of 150% of the total tree replacement estimate.
  - 1. Formula. Number of replacement trees x tree replacement estimate x 150%= financial security due.
- The financial security required for the replacement trees is due prior to the issuance of the grading permit or the commencement of any woodland alteration activity.
- 3. All replacement trees must be warrantied to guarantee survival. The warranty period shall begin upon inspection and acceptance by city staff of the installed trees for proper planting, size, species, health, and location. If at any time during the warranty period replacement trees are found to be unhealthy by city staff they are required to be replaced with the same size and species by the applicant at the soonest appropriate planting time.
  - 1. For commercial/industrial sites and residential developers, up to 75% of the financial security may be returned upon inspection and acceptance by the city of installed trees and the submittal of a city-approved two year warranty from the landscape contractor who installed the trees. This warranty must cover tree health issues relating to excess or insufficient water. The remaining financial security will be held by the city for 2 years. When reducing the financial security, 75% will be returned unless city staff feels the trees have a heightened risk of failure.
  - 2. For builders of individual residential lots within a subdivision who receives a one-year warranty from the landscape contractor who installed the trees, 100% of the financial security will be returned upon:

- 1. Inspection and acceptance of installed trees by the city; and
- 2. Providing the lot buyer with the copy of the two-year warranty from the landscape contractor and contact information to make a claim on the warranty.
- 4. If the financial security has not been returned in full after the inspection of the installed trees, at the end of a 2-year warranty period, the applicant shall schedule a final inspection with city staff.
  - 1. Prior to scheduling the inspection, the applicant shall confirm the following conditions are met:
    - 1. All trees have 1 dominate leader, are free of deadwood, and injured branches:
    - 2. All tree wrap is removed;
    - 3. All stakes and wires are removed; and
    - 4. Trees are in leaf.
  - 2. At the time of final inspection the city shall decide to:
    - 1. Refund the financial security in full; or
    - 2. Require the planting of new trees to replace the replacement trees which do not survive or are declared unhealthy by city staff. If 25% or more of the replacement trees are required to be replaced, the appropriate amount of financial security will be held for an additional 2 years for said trees.
- 5. The financial security will be used by the city only if the applicant does not install the initial or subsequent replacement trees required in this chapter.
- 6. Any trees required to be removed per § 130.17 from a site, shall be removed and disposed of according to § 130.17 prior to release of the financial security.
- 7. The city shall be exempt from the financial security requirement of this section.

#### 11. General regulations.

- 1. If the applicant disagrees with the city staff's decision with respect to the interpretation or enforcement of this chapter, the applicant may appeal that decision by following the procedure established in § 151.016.
- 2. Land previously planted for commercial tree farm purposes shall be subject to tree replacement requirements as determined appropriate by the city with the maximum requirement being the current allowable tree removal requirements of division (F) above.
- 3. Inspections required in this chapter will be conducted by staff from the city's Natural Resources Department or other city staff as assigned.
- 12. *Effective Date.* This section becomes effective from and after its passage and publication.

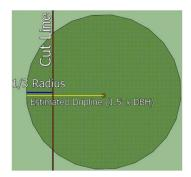
Maple Grove: **DIVISION 6. - T TREE PRESERVATION DISTRICT** 

Sec. 36-728. - Tree preservation standards associated with site development.

#### SHARE LINK TO SECTIONPRINT SECTIONDOWNLOAD (DOCX) OF SECTIONSEMAIL SECTION

Unless provided otherwise in an approved forest management plan set forth in <u>section 36-727</u>, the conditions following the submission requirements in this section shall apply to removal of trees having a trunk diameter of eight inches or more DBH.

- 1) Application. Any person desiring to develop all or part of any property within a T-zone shall submit an application (subdivision, site plan, planned unit development, among others) to the city's community and economic development department together with a filing fee as set forth in <a href="mailto:chapter">chapter</a>
  16, article XI, of this Code. Accompanying the appropriate application shall be the following:
  - a) Tree *inventory*. Tree inventory shall include the species, diameter, condition and location of all trees at least eight DBH inches and shall be prepared by a forester, natural resources specialist, certified arborist, landscape architect or another qualified individual. Such qualified individual shall require approval by the community development director.
  - b) Tree preservation *plan*. The tree preservation plan shall show and specify:
    - Total diameter inches and species composition of trees at least eight DBH inches to be preserved;
    - ii) Total number of diameter inches of trees at least eight DBH inches to be removed;
    - iii) Limits of tree clearing, tree protection zones and fencing;
    - iv) Location, size and species of replacement trees required in section;
    - v) Construction staging areas for parking and material storage including concrete washout areas;
    - vi) Location of all underground utilities;
    - vii) Dripline analysis showing the approximate location of the dripline from each tree. If a clear dripline cannot be established, said analysis shall estimate the dripline using a 1½-foot radius for the dripline for each inch of tree diameter;
    - viii) Root cutting with a vibratory plow, trencher or other device approved by the director of community and economic development must be conducted along the limits of clearing adjacent to tree preservation areas and a root cutting detail shall be provided;
    - ix) Grading in the dripline shall be no more than one-third the radius of the estimated dripline or the tree shall be counted as removed in the plan. Said grading shall be only on one side of the tree.



x) Fencing detail for any fencing required under section 36-730.

- xi) Signage details for any required signage under section 36-730.
- xii) All tree removal shall be accounted for with the initial plan and include proposed grading for all lots in a development.
- xiii) For single-family detached residential property, trees within 20 feet of the building pad may be preserved but shall not count as preserved on the retention schedule.
- c) Sequencing plan. The sequencing plan shall show the following sequencing schedule:
  - i) Root cutting;
  - ii) Installation of tree protection fence and signage;
  - iii) Grading.
- 2) Standards of preservation during development. Development means part of a development proposal under review such as, but not limited to, a planned unit development or subdivision review.

a.

Development Type	Removal limit before replacement is required (in DBH inches)
Residential (PUD or otherwise)	50%
Industrial (non- PUD)	70%
Commercial (non- PUD)	80%
Industrial and Commercial PUD's	70%

3) Replacement table for planned unit developments: The replacement for planned unit developments has a replacement ratio that gets higher as removal gets higher and puts a limit on removal. The intent is to limit removal and provide more replacement with more removal.

Residential PUD Replacement Table	Replacement Ratio (replacement inches to removal inches)
Removal up to 50% of DBH inches	0:0

Residential PUD Replacement Table	Replacement Ratio (replacement inches to removal inches)
Removal over 50—55% of DBH inches	2:1
Removal over 55—60% of DBH inches	3:1
Removal over 60—65% of DBH inches	4:1
Removal over 65—70% of DBH inches	5:1
No removal allowed over 70%	

Commercial and Industrial PUD Replacement Table	Replacement Ratio
Removal up to 70% of DBH inches	0:0
Removal over 70—75% of DBH inches	2:1
Removal over 75—80% of DBH inches	3:1
Removal over 80—85% of DBH inches	4:1
Removal over 85—90% of DBH inches	5:1
No removal allowed over 90%	

The replacement ratio shall apply to the entire replacement. For example, removal in a residential PUD of 60 percent would have a 3:1 replacement ratio, 61 percent removal would trigger at 4:1 replacement ratio.

- 4) Density bonus and transfer for residential development. As an incentive to retain trees, density bonuses can be considered for preservation. Density bonuses are based on the percentage of trees retained over 50 percent and apply to the area of a project that is in a T-zone. Density bonuses for T-zone preservation can be in addition to any density bonuses in the PUD section.
  - a. For each net acre, or portion thereof, above 50 percent of the T-zone area that is preserved, a density bonus may be considered. Wetland and floodplain areas will not count toward the calculated area of preservation as these areas already have protections.
  - b. The density bonus shall be based on two times the maximum density of the underlying land use guiding in the comprehensive plan.
  - c. At least 55 percent of the inches must be retained before the density bonus shall apply.
  - d. To calculate the total number of units allowed on a site, the bonus units would be added to the number of units using the base density multiplied by the net acres of the site for the particular land use category. The base densities are as follows and are based on historical averages for these land uses:
    - i. Low-Medium Density: 2.5 units per acre.
    - ii. Medium Density: 6.75 units per acre.
    - iii. High Density: 18 units per acre.
    - iv. Mixed Use High Density: 22 units per acre.
  - e. Example table for a low-medium density guided site:

Total T-zone Acres	10.0
Percent of T-zone acres preserved	60%
Acres over 50% preserved	1.0
Base Density	2.5 units per acre
Max Density in Comprehensive plan	4.0 units per acre
Density Bonus	8.0 units per acre
Bonus units (1 acre above 50% x Density Bonus)	8
Base units	25

Total Units with Bonus Units	33
Net Density	3.3 units per acre

- f. The additional units can be transferred to the remainder of the site or an alternative site subject to city approval.
- g. The city may consider flexibility with regard to unit types and lot sizes to accommodate the greater amount of open space that would occur with greater tree preservation. For example, smaller single-family lots or more attached housing in the low-medium residential areas could be considered.
- h. For sites that have both T-zone areas and non-T-zone areas, density bonuses shall be calculated independently from each other. Open space preservation bonuses would only be gained if open space was created in the non-T-zone area above what is required by code.
- i. The maximum density in low-medium residential guided land may not be exceeded.
- 5) Standards of preservation when not connected with a development review. This section shall govern the development of individual vacant lots and/or new construction in a T-zone in which removal was not previously accounted for through some other review process such as, but not limited to, planned unit development or subdivision review. Note that existing homes proposing additions, or other such improvements, will be subject to the requirements of <a href="section 36-731">section 36-731</a>.
  - a. Single-family detached and two-family dwellings. The builder shall be responsible for working with the community development department for the protection of the trees to be preserved on a particular lot.
    - i. The building pad shall include an area from the front lot line to a line 85 feet behind the front lot line.
    - ii. The building pad shall extend across the entire width of the lot.
    - iii. The builder shall be required to replace trees removed from within the building pad on a basis of one-half inch of replacement for each DBH inch of removal.
    - iv. Trees protected within the building pad may count toward replacement at a ratio of two inches of replacement for every DBH inch of trees protected.
    - v. If trees are removed from the area outside the building pad, they shall be replaced at a ratio of two inches of replacement for each DBH inch removed.
  - b. Other development types:

Development Type	Removal limit before replacement is required (in DBH inches)
Attached single-family dwellings and apartments	50%

Development Type	Removal limit before replacement is required (in DBH inches)
Industrial	70%
Commercial	80%

- c. Trees removed in excess of the removal limit above shall be replaced at a ratio of two inches of replacement for each DBH inch removed.
- 6) Standards of preservation in all other circumstances. Whenever trees are removed under any circumstances other than those identified in subsections (2) and (5) of this section, preservation and replacement ratios set forth in subsection (5) shall apply.

#### Sec. 36-729. - Replacement standards.

- a) As shown on a tree preservation plan required in <u>section 36-728</u> (1)b, replacement shall occur in the following order:
  - i) In the area from which the trees are removed. For single-family residential developments, or other types of development as determined by the city council, said area shall be common areas, outlots or other lots other than private, individually owned lots.
  - ii) If this is not desirable for the health or survival of the replacement trees, the trees shall be replanted elsewhere within the T-zone from which the trees were removed. For single-family residential developments, or other types of development as determined by the city council, said area shall be common areas, outlots or other lots other than private, individually owned lots.
  - iii) If this is also undesirable for the health or survival of the replacement trees, then the replanting may occur outside of the designated T-zone but shall occur within the development. For single-family residential developments, or other types of development as determined by the city council, said area shall be common areas, outlots or other lots other than private, individually owned lots.
  - iv) If this is not desirable for the health or survival of the replacement trees, then the landowner shall consult and work with the city to determine a better alternative planting location for the replacement trees.
  - v) Otherwise, at the discretion of the city council, the tree conservation fee shall be paid to the city in an amount as is set forth by the city council in the adopted fee schedule. Funds received by the tree conservation fee will be maintained within a separate account and used to replant trees on public lands or within forest preservation lands.
- b) Any replanting shall be done with overstory trees of the primary species of the affected forest. No more than 20 percent of the replacement trees shall be composed of any one genus. At planting, the trunks of deciduous trees shall be at least 2½ inches DBH. Coniferous trees shall be at least five feet in height.
- c) Replacement trees shall be identified as such until they are eight inches in DBH, shall be considered at least eight inches in DBH regardless of size and shall be treated accordingly for purposes of this division.

- d) A coniferous tree replacement shall be counted at a ratio of one inch DBH for every two feet in height of the coniferous tree.
- e) If any replanting is to occur outside the limits of the T-zone, the parcel on which the replanting occurs shall be rezoned so as to be governed by the provisions of the T-zone.
- f) Any replacement tree required to be planted by <u>section 36-728</u> shall be in addition to trees required to be planted on any residential lot, including single-family detached, twofamily or any lot needing to comply with the requirements of <u>section 36-831</u>, Required landscaping.

#### Sec. 36-730. - Requirements before and during construction.

- a) Tree protection and preservation standards.
  - i) Trees designated for preservation shall be protected by a highly visible fence or other temporary structure deemed acceptable by the city. The protection area shall be defined by the projection of the tree dripline downward to the ground. If less protection is necessary due to the proximity of building structures or infrastructure, such reduced protection area shall require approval by the city prior to any construction activity taking place.
  - ii) The location and means of tree protection shall require inspection and approval by the city prior to any construction activity taking place, including any grading work on the site. The city shall also inspect the construction site during construction. The tree protection shall remain in place until the city has conducted an inspection of the lot and has approved the removal of the fencing.
  - iii) No equipment, chemicals, soil deposits or construction materials shall be placed within a protective barrier.
  - iv) Any landscaping activity subsequent to the removal of the barriers shall be accomplished with hand labor.
  - v) If, during construction, activities take place in areas designated for preservation in violation of the above standards, trees in the impacted area may be deemed removed and subject to the penalties in <a href="section 36-722">section 36-722</a> and any necessary replacement requirements.
  - vi) Any tunneling under trees for utilities should be a minimum of two feet underground from the top of the tunnel to minimize root loss.
- b) Site signage.
  - (1) Prior to any tree being removed pursuant to subsections 36-728(2) or (3), the property owner shall cause to be posted on the perimeter of the site involved in the development, subdivision, excavation or construction activity signs readily visible to and understandable by the public identifying the trees and activity on the site as being subject to the provisions of T-zone regulations of the city.
  - (2) Such signs will be provided by the city, shall be placed in proximity to planned entrances to the development and shall remain in place until the activity has passed final approval by the city departments monitoring it.
  - (3) In addition, the property owner shall securely attach signs to the tree protection fence required under section 36-730 every 50 feet of protection fencing or portion thereof. Such signs will be provided by the city.

- (4) All site activity that would impact trees shall cease if signage and/or fencing are not in place, until said signage and fencing are deemed adequate by the monitoring city departments.
- c) Performance guarantee.
  - 1) Based upon the replacement trees identified in section 36-729, and prior to any construction activity taking place, the applicant shall submit a cash escrow, letter of credit or other surety acceptable to the city in the amount of 100 percent of the cost of the replacement trees proposed for the project area. Such surety shall remain in force for two full growing seasons following installation of the replacement trees to guarantee survival. At the end of the second growing season or subsequent two-year period, the city shall review the project area in coordination with the applicant and shall make a determination to:
    - a. Refund the appropriate performance surety; or
    - b. Require the planting of new trees to replace the replacement trees which did not survive the initial or subsequent two full growing seasons or subsequent periods until such time as the replacement trees have survived two full growing seasons.
  - 2) For purposes of this section, all trees shall be alive and in satisfactory growing condition at the end of two full growing seasons. The growing season shall include the period May 1 through September 30. The two-year guarantee period for plant materials installed after the growing season ends shall commence the following year.
- d) Survey of trees prior to issuance of building permit. Prior to the issuance of a building permit by the city for a lot within a development subject to the requirements of this section, the applicant for such building permit shall provide a certified survey of the lot or lots for which the building permit is to be issued identifying the location, size and species of all trees eight inches DBH or larger in size. Such survey shall indicate trees that are to be removed, those that are to be saved and any required replacement trees. Diagrams of protective fencing shall be shown on the survey consistent with <a href="section 36-730">section 36-730</a>. If required by the city, a tree replacement plan shall be provided complying with the provisions of this section.
- e) Survey of trees prior to approval of occupancy. Prior to the city approving final occupancy for any structure contained within a T-zone, the applicant for such occupancy shall provide a certified survey of the lot verifying the information required in subsection (e) of this section. If the city determines that additional tree inches are removed after the completion of site improvements based on the survey, the city shall require additional tree replacement.
- f) Further requirements during subdivision are set forth in <u>chapter 30</u>, pertaining to subdivisions, and include, but are not limited to, <u>section 30-16(3)m</u>.

#### Sec. 36-731. - Tree preservation standards after site development.

a) For all development types, except for single-family detached homes, the tree preservation plan associated with that development shall govern and additional tree removal shall be compared with the removal in the original approval. Any required replacement shall be subject to the requirements of this chapter. b) For single-family detached homes, after a certificate of occupancy has been granted, additional removal of trees eight inches in diameter at breast height (DBH) shall require the replacement of one tree for each tree removed. Replacement trees shall meet the requirements of <u>section 36-729</u>.

#### Sec. 36-732. - Exceptions.

The provisions of this division shall not apply to:

- 1) The removal of trees from commercial nurseries or horticultural properties, such as tree farms, orchards or commercial forests. This exception shall not be interpreted to include lumber harvesting incidental to imminent development of the land.
- 2) The removal of trees on public rights-of-way conducted by or on behalf of a federal, state, county, municipal, or other governmental agency in pursuance of its lawful activities or functions in the construction or improvement of public rights-of-way.
- 3) The removal of trees deemed to be diseased, dying, or dead. Said determination shall be made by a certified arborist, landscape architect or other natural resource professional.
- 4) The removal of any tree which has become or threatens to become a danger to human life or property.
- 5) The removal of any tree by a public utility when such tree has the reasonable potential of endangering the facilities operated by the utility.



## Constitutional Law: Make Sure Your City's Regulations Don't Bark Up the Wrong Tree

By Sam Ketchum and Joe Sathe



We Minnesotans love our trees almost as much as we love our loons, the State Fair, and our sports teams. This love sometimes translates into laws, such as local tree preservation requirements.

Last October, a Michigan town's tree preservation ordinance was the center of a decision by the 6th U.S. Circuit Court of Appeals in F.P. Development, LLC v. Charter Township of Canton, Michigan, 16 F. 4th 198 (6th Cir. 2021).

While Minnesota is in the 8th Circuit, where the impact of this decision is unclear, the decision provides insight on the constitutional limits of all local tree regulations. If your city has or is considering tree regulations, you should ensure they don't, well, bark up the wrong tree.

## Canton decision summary

Canton's ordinance classified certain trees as "significant trees," created permitting requirements, restricted tree removal, and required mitigation for removal. A property owner that removed trees was required to either pay into a town fund or replant trees.

The town's legal problems began after it brought an enforcement action against a developer that removed 159 trees. The town argued that, under its ordinance, the developer was required to either replant trees or pay the town approximately \$50,000.



The developer sued the town and alleged that the ordinance was (1) an unconstitutional taking under the Fifth and 14th Amendments, (2) an unreasonable seizure under the Fourth and 14th Amendments, and (3) an excessive fine under the Eighth and 14th Amendments.

After a district court decision and appeals, the 6th Circuit determined that Canton's ordinance violated the Fifth Amendment's "unconstitutional conditions" doctrine. Under the doctrine, local government permitting may be found unconstitutional if a permit is conditioned on the waiver of constitutional rights.

Additionally, while local governments may choose whether and how a permit applicant mitigates developmental impacts, they are prohibited from enforcing requirements that "lack an essential nexus and rough proportionality to those impacts."



The judge concluded that the town's enforcement of its mitigation requirement was not proportional and, therefore, was an unconstitutional condition. He stated that the town was required to "make some sort of individualized determination that the required [mitigation] is related both in nature and extent to the impact of the proposed development."

So, what's an "individualized determination?" The 6th Circuit noted that Canton's required payment was based on outdated calculations. It also noted that the town did not demonstrate that the specific tree removal would cause environmental degradation or improve the surrounding environment.

This suggests that the town was required to consider site- and tree-specific factors. Practically speaking, a local government's ability to consider and document such factors may be a barrier to enforcing local tree regulations.

## Tree regulations under Minnesota law

Again, it's unclear exactly how the Canton decision impacts Minnesota. The 8th U.S. Circuit Court of Appeals and Minnesota state courts have not addressed this issue. But the case received national attention and provides insight into the constitutional limits of local government permitting, especially regarding tree regulations.

Also, Minnesota courts have dealt with other tree issues. For example, the Minnesota Supreme Court has upheld the denial of a subdivision plat on the basis that the project would threaten vegetation on the lot and surrounding property, increase the possibility of disease and wind damage, and disrupt wildlife habitat. The Minnesota Supreme Court has also determined that townships must provide due process prior to removing trees from a public right of way.

In addition, Minnesota statutes authorize and limit local governments' involvement with trees. State legislation permits local regulations to address "vegetation" and "ecologic features." This legislation has generally been cited to support local tree regulation.

Minnesota statutes also provide requirements for certain tree removal on public rights of way. And local governments generally have authority to manage trees on public property, such as parklands.

## **Takeaways**

Local tree regulation is complex and implicates some constitutional issues. While the Canton decision likely doesn't invalidate your local tree regulations, it also doesn't mean they won't face a similar legal challenge.

Cities should carefully consider enforcement of any tree regulations. For example, they may want to ensure that any mitigation requirement is proportional to the specific site and that any individual determination for mitigation is well-documented.



Finally, local governments should consult their legal counsel, staff, and consultants about what is appropriate before enacting or modifying their tree regulations.

Sam Ketchum and Joe Sathe are attorneys at the law firm of Kennedy & Graven, Chartered (<u>www.kennedy-graven.com</u>). Kennedy & Graven is a member of the League's Business Leadership Council (<u>www.lmc.org/sponsors</u>).

# Your LMC Resource

Minnesota Cities magazine is published bimonthly by the League of Minnesota Cities.

- Subscribe to Minnesota Cities (pdf)
- Advertise in Minnesota Cities

For editorial questions:

**Contact Rachel Kats** 

Publications & Web Editor (651) 215-4032 rkats@lmc.org



Not Actual Size

#### CITY OF COLUMBIA HEIGHTS PLANNING COMMISSION

# NOTICE OF PUBLIC HEARING

Notice is hereby given that the Planning Commission of the City of Columbia Heights will conduct a public hearing in the City Council Chambers of City Hall at 3989 Central Avenue NE on Tuesday, May 7, 2024, at 6:00 p.m. The order of business is as follows:

A request for a Zoning Text Amendment from the City of Columbia Heights proposing to amend City Code 9.106 General Development Standards (M) Landscaping and Screening and establish Tree Preservation and Planting Standards allowing the Urban Forester to review public and private projects that require a certificate of survey. Section 9.104 (F) of the Zoning Ordinance requires the Planning Commission to hold a public hearing on the zoning amendment and make findings before submitting a recommendation to City Council

Notice is hereby given that all persons having an interest will be given an opportunity to be heard. For questions, contact Andrew Boucher, City Planner, at (763) 706-3673.

Published in The Life April 19, 2024 1388209



# -Public Notice Ad Proof-

This is the proof of your ad scheduled to run on the dates indicated below. Please proof read carefully. If changes are needed, please contact us prior to deadline at Cambridge (763) 691-6000 or email at publicnotice@apgecm.com

Publications:

BSLP Col Hght Frid Life

Date: 04/12/24

Account #: 414681

Customer: CITY OF COLUMBIA HEIGHTS

Address: 3989 CENTRAL AVE NE

COLUMBIA HEIGHTS

Telephone: (763) 767-6580

Fax: (763) 706-3637

Ad ID: 1388209

Copy Line: May 7 PH Zoning Text Amendment

PO Number:

Start: 04/19/24 Stop: 04/19/2024 Total Cost: \$57.50 # of Lines: 44 Total Depth: 4.917 # of Inserts: 1 Ad Class: 150

Phone # (763) 691-6000

Email: publicnotice@apgecm.com

Rep No: CA700

Contract-Gross



# COLUMBIA AGENDA SECTION PUBLIC HEARING

AGENDA SECTION	PUBLIC HEARINGS
MEETING DATE	MAY 7, 2024

ITEM: Zoning Ordinance Amendment to amend 9.107 Specific Development Standards (16) Day Care Centers

DEPARTMENT: Community Development

BY/DATE: Andrew Boucher, City Planner
April 25, 2024

CASE NUMBER: 2024-PZ05

**APPLICANT:** JDA Design Architects, Inc. on behalf of Mohamed Abdulle (2201 37<sup>th</sup> Avenue NE)

**LOCATION:** Citywide

**REQUEST:** Zoning Ordinance Amendment

**PREPARED BY:** Andrew Boucher, City Planner

#### INTRODUCTION:

JDA Design Architects, Inc. representing Mohamed Abdulle has requested approval of a Zoning Ordinance Amendment to amend the Specific Development Standards in City Code 9.107 for Day Care Centers. The applicant is specifically proposing to modify (16)(c): a requirement for child day care centers to provide at least 75 sq. ft. of outdoor play area for each child under care to allow for the submission of a written plan to use an adjacent public park to satisfy this requirement subject to approval by the City Manager or their designee. The proposed text amendment would make the City Code less restrictive and bring local requirements into alignment with MN State Statute 9502.0425 (Physical Environment) which allows day cares to use public parks if the on-site play areas are not sufficient.

Staff have worked with the owner of 2201 37<sup>th</sup> Avenue NE, a block south of Prestemon Park, on a proposed child day care center building permit application through administrative review under the current code requirements providing a 2,700 sq. ft. on-site play area as well as on the proposed zoning text amendment which would allow the applicant to serve a greater number of children. The proposed zoning text amendment changes the child day care outdoor play area language to reflect the standards that allow adult day care facilities to use an adjacent park subject to approval of a written plan reviewed by the City Manager or their designee.

Family Day Cares as defined in City Code 9.103 Definitions as "a facility that provides care, protection, and supervision of children in a private residence for periods of less than 24 hours" or "Home Day Cares" as defined in City Code 9.107 Specific Development Standards are not included in the scope of this zoning text amendment as these have a different set of requirements and pertain to day care operations within residential houses.

### **SUMMARY OF CURRENT STATUS:**

Staff has determined that the proposal is identical to a similar zoning text amendment the City processed and approved in 2017 to allow adult day care facilities use of an adjacent public park to satisfy outdoor play area requirements after this development standard was expressed to be a barrier to entry for a perspective day

care facility at the time. Staff recommended approval of the amendment so that an alternative approach to providing on-site outdoor space could be considered, which was approved by the City Council.

In review of the zoning text amendment application, staff examined existing day care facilities and their outdoor play areas, zoning districts that allow child and adult day care facilities as uses, and identifying parks that would be within the 1,500-foot distance from any commercially zoned properties to better understand the impact of the proposed zoning text amendment.

There are approximately 11 existing day care centers that this amendment would apply to, but each of these centers appears to provide on-site play areas or are on a site, such as a place of worship or school facility, that has those facilities readily available. Existing day care centers would be able to expand their operations if their occupancy is currently limited by the on-site play area, but this amendment would likely be more applicable to future day care centers.

The proposed zoning text amendment would be applicable to only city parks that have a commercially zoned property within 1,500 feet of them where a future child day care center could propose a written plan for review to use the park. These parks are:

- Edgemoor Park
- Gauvitte Park
- Huset Park
- Labelle Park
- Prestemon Park
- Sullivan Lake Park

The remaining parks are either outside the distance allowed for a day care to use the park or the parks do not have any commercial zones where a child day care center would be allowed. The property owners within 350 feet of each of these six parks were sent a Notice of Public Hearing regarding the zoning text amendment because staff determined it was appropriate, within the scope of the zoning text amendment, to give the public ample notice of the application and provide time for adequate public comment. Staff has received multiple written comments, phone calls, and in-person visits from residents at the writing of this report regarding the proposed zoning text amendment, these have been included as part of the public record. Any additional public comments received after this report is published will be read into the public record at the May 7, 2024 Planning Commission and included in the staff report as additional exhibits.

Staff also examined the city code requirements of Andover, Big Lake, Maple Grove, Minneapolis, Minnetonka, Richfield, Roseville, and Saint Paul to better understand how cities are regulating day care facilities in relation to MN State Statute 9502.0425. Cities such as Andover, Richfield, and Roseville do not have specific development standards for day care centers and adhere to the state requirements. Big Lake, Maple Grove, and Saint Paul require play areas for day cares to be enclosed with a fence. Minneapolis allows for public parks to be used accessory to a child care center.

# **ZONING ORDINANCE AMENDMENT**

It is the opinion of staff that the proposed zoning text amendment, as presented, is consistent with the 2040 Comprehensive Plan and would bring city code requirements in alignment with MN State Statute 9502.0425 governing the physical environments of day care facilities. The proposed text amendment is identical to a previous zoning ordinance amendment from 2017 that was approved by City Council and the requirement of

approved written plan will benefit providers as well as the City to ensure that public access of the parks is not compromised.

In this regard, the following Zoning Ordinance modification to City Code 9.107 Specific Development Standards is recommended by Staff and is highlighted in red:

- 1. The existing specific development standards for *Day Care Centers* shall be amended to include additional language for "child day care facilities" that specifies that if a subject property does not have sufficient outdoor play area on-site, then the property owner must submit a written proposal that demonstrates that recreational activities for adults under the facility's care will be provided off-site subject to approval or denial by the City Manager or their designee.
  - (C) Specific development standards. The following uses are subject to specific development standards:

# (16) Day care center

(c) For child day care facilities, at least 75 square feet of outdoor play area shall be provided for each child under care. If there is not sufficient space for an outdoor play area on-site, then the property owner must submit a written proposal that demonstrates recreational activities for children under the facility's care will be provided off-site within 1,500 feet of the facility.

#### **Staff Review**

The Public Works Department, Police Department, and Fire Department have been provided copies of the application materials and had no concerns regarding the amendment to allow child day care facilities to use a public park in lieu of an on-site play area. The City Attorney does not have any concerns regarding liability as these businesses are required to carry appropriate insurance to cover any potential damages. The City Building Official prepared a memorandum of understanding regarding the importance of accessible playground equipment at daycare facilities highlighting inclusivity, physical development, social interaction, legal compliance, and community engagement as reasons to consider maintaining the existing code, this memo is included as an attachment.

# **FINDINGS OF FACT**

Section 9.104 (F) of the Zoning Ordinance outlines certain findings of fact that must be met in order for the City to grant approval for a zoning amendment. The findings are as follows:

(a) The amendment is consistent with the comprehensive plan.

The City's 2040 Comprehensive Plan identifies establishing and maintaining a strong sense of community, strengthening the identity and image of the community as a desirable place to live, work, and play, and promoting the safety of residents and ensure a safe environment for pedestrians, bicyclists, and other vulnerable roadway users as some of the land use goals and policies.

(b) The amendment is in the public interest and is not solely for the benefit of a single property owner.

The amendment is in the public interest and not solely for the benefit of a single property owner as the property owner has demonstrated a willingness to comply with the current code requirements and this has been a barrier to entry for numerous perspective day care providers to the extent that a previous zoning text amendment was approved for adult day care facilities. The proposed amendment will allow for more child care capacity and remove a barrier to entry for future day care providers while also providing the City with greater understanding how public parks are being used.

(c) Where the amendment is to change the zoning classification of a particular property, the existing use of the property and the zoning classification of property within the general area of the property in question are compatible with the proposed zoning classification.

The amendment is not to change the zoning classification of a particular property and the existing use is compatible with the general area of the property.

(d) Where the amendment is to change the zoning classification of a particular property, there has been a change in the character or trend of development in the general area of the property in question, which has taken place since such property was placed in its current zoning classification.

The amendment is not to change the zoning classification of a particular property.

## RECOMMENDATION

Staff recommends that the Planning Commission recommend the following to the City Council:

A. Approval of the Zoning Ordinance Amendment which amends City Code 9.107 Specific Development Standards for (16) Day Care Centers, allowing for the owner of a child day care center to submit a written plan, in lieu of providing an on-site play area, to use an adjacent public park for recreational activities subject to approval or denial by the City Manager or their designee.

# **RECOMMENDED MOTION(S):**

**MOTION:** Move to waive the reading of draft Ordinance amendment No. 1697, there being ample copies available to the public.

**MOTION:** Move to recommend that the Planning Commission give a positive recommendation on draft Ordinance amendment No. 1697 to City Council to approve draft Zoning Ordinance Amendment No. 1697 as presented.

# **ATTACHMENT(S):**

Draft Ordinance No. 1697
Application
Applicant Narrative
Site Location
Existing Code
Proposed Code
State Statute 9502.0425

Examples of Other City Codes
Letter to Neighbors
Public Hearing Notice
Memorandum of Understanding from the Building Official
Email from Donna Conwell at 1001 41<sup>st</sup> Avenue NE
Email from Jen Kane at 250 44<sup>th</sup> Avenue NE
Email from Renee Gowen at 542 Huset Parkway NE
Email from Steven Stromquist – 649 51<sup>st</sup> Avenue NE
Email from Randall Schmit at 3983 Arthur Street NE

# DRAFT

# **ORDINANCE NO. 1697**

# AN ORDINANCE AMENDING CHAPTER 9.107 OF THE CITY CODE OF 2005 RELATING TO CHILD DAY CARE ZONING REGULATIONS

The City of Columbia Heights does ordain:

# Section 1

# § 9.107 SPECIFIC DEVELOPMENT STANDARDS.

City Code of 2005, is proposed to include the following addition and shall hereafter read as follows, to wit:

(C)(16)(c) For child day care facilities, at least 75 square feet of outdoor play area shall be provided for each child under care. If there is not sufficient space for an outdoor play area on-site, then the property owner must submit a written proposal that demonstrates recreational activities for children under the facility's care will be provided off-site within 1,500 feet of the facility. The City Manager, or his or her designee, is authorized to approve or deny this proposal.

# Section 2

First Reading: Offered by: Seconded by: Roll Call:	
Second Reading: Offered by: Seconded by: Roll Call:	
Date of Passage:	
Attest:	Amáda Márquez Simula, Mayor

This Ordinance shall be in full force and effect from and after 30 days after its passage.

Sara Ion, City Clerk/Council Secretary

Item 4.



# ZONING AMENDMENT APPLICATION ORDINANCE NO.: 9.104 (F)

This application is subject to review and acceptance by the City. Applications will be processed only if all required items are submitted.

PROPERTY INFORMATION		
PROPERTY INFORMATION		
Project Address/Location: 120 317 AVE N.E		
Legal Description of property: WALTONS SUNNI ACRES 2ND ADDITION		
- PD 36-30-24-44-0014		
Present zoning of property: GB GEHRAL BUSINESS		
Proposed zoning of property: 68 WCIP		
Section Number of text to be changed:		
PROPERTY OWNER (As it appears on property title):		
Company/Individual (please print): AM BUSINESS CHAPPER		
Contact Person (please print): MOHAMED ABOULE		
Mailing Address: 2201 25TH AVE NE		
Ciny COLLINEIA HOCALE CO. N.		
Daytime Phone: Cell Phone: 6/2/39/6/3168		
E-mail Address: MABIDILLE 08 @ MAL, COM		
- Maria de la companya de la company		
Signature/Date: 1// 3/11/24		
Signature/Date.		
APPLICANT:		
Company/Individual (please print): DA DESIGN ARCHITECTS INC		
Contact Person (please print): TOHA ANDOLSON		
Mailing Address: 90/ 4th STREET N		
City: 104C/NS State: 11 Zip: 55343		
Daytime Phone: 6/6/8/1/0050 Cell Phone: SAME		
E-mail Address: JOHN ON JUA DESIGN ARCHMENTS		
Signature/Date:		
Disclaimer: Applicant's name, contact information and a summary of the proposed application may be made		
available on the city's website as part of public record.		
200 34 N • December 200 (1997)		

# COLUMBIA ( HEIGHTS

REASON FOR REQUEST (please provide a written narrative that explains how the existing use of the property and the zoning classification of other properties within the general area are compatible with the proposed zoning classification. Also describe whether there has been a change in the character or trend of development in the general area that has taken place since the property was originally placed in its current zoning classification. If applicable, provide the existing text that you are requesting be changed and provide the proposed text.)

F	OR OFFICE USE ONLY
CASE NO:	
APPLICATION REC'D BY:	DATE APPLICATION REC'D:
\$1000 APPLICATION FEE REC'D:	RECEIPT NUMBER:

Revised June 2017

# City of Columbia Heights, Minnesota

# **Petition to Amend City Code Findings**

We are seeking to amend the City Code to allow **offsite** outdoor play areas for day care facilities in the City of Columbia Heights, Minnesota. To allow much needed neighborhood child daycares to utilize adjacent parks to meet the outdoor play area requirement thereby making the **Code consistent with State Statute**. That there is **currently a shortage of daycare facilities** in the city of Columbia Heights current market, and we believe the City may want to consider making this change to the Code to help address this need.

- (a) Amendment to the city code is consistent with the 2040 Comprehensive Plan.
  - 1. Population and household size have both grown, and are on the rise again.
  - The goal is to promote the safety of residents and ensure a safe environment for pedestrians and provide accessible and safe pedestrian connections to destination points within the community.
  - 3. Parks and trails are essential in promoting community wellness, connecting the individual to ecological value and stewardship. The comprehensive plan plays a key role in identifying ways to maximize the use of park and trail facilities.
  - 4. One of the goals of the comprehensive plan is to provide a park and open space system that serves the wide-ranging recreation, health, and leisure needs of the community.
  - 5. As part of the Comprehensive Plan the City of Columbia Heights needs to consider how trends will affect facility and programming needs. For example, the changing demand for traditional facilities. Diverse communities tend to use parks differently with a focus on gatherings. The use of parks generally comes in groups rather than as individuals. Need to introduce diverse populations to outdoor recreational opportunities and encourage continued participation.
  - Community outreach and feedback in the planning process confirmed the importance of parks
    and trails for the community. Spending time in nature improves creativity and problem-solving
    abilities.
- (b)
  This amendment **IS** in the public interest. This amendment would allow the much-needed day care facilities a location to utilize adjacent parks to meet the outdoor play area requirement. Not just this facility, but for all current and future day care facilities located within the city of Columbia Heights
- (c) This amendment is NOT intended to change the zoning classification of a particular property.
- (d) This amendment is **NOT** intended to change the zoning classification of a particular property.

<mark>under care.</mark>

From: Sent: To: Subject:	John D Anderson <jdadesignarch@gmail.com> Tuesday, March 26, 2024 12:01 PM Andrew Boucher Re: johnny five</jdadesignarch@gmail.com>
Follow Up Flag: Flag Status:	Follow up Flagged
Hi Andrew, and thank you for	your follow up.
Here is the text we are propo	sing. It matches the state statues very closely.
child under care. The outdoo Outdoor activity area: Outdo per child; If offsite, be within	lities, at least 75 square feet of outside play area shall be provided for each r play area provided shall be either on the premises, or offsite. or space must be at least 1,500 square feet total and at least 75 square feet 2000 feet of the center; be enclosed if adjacent to traffic and other hazards ards; and have the required outdoor large muscle equipment."
Indoor space: The licensed c feet is required for each child	apacity is limited by the amount of indoor space. A minimum of 35 square
Please let me know if you hav	ve any questions.
Thank Andrew	
On Tue, Mar 26, 2024 at 10:5	7 AM Andrew Boucher < <u>ABoucher@columbiaheightsmn.gov</u> > wrote:
John,	
I just wanted to confirm that yo	ou received my email yesterday;
(16) Day care center.	
(a) The building and any e in the zoning district in which t	exterior fenced areas shall meet the setback requirements for a principal structure he use is located.
(b) The play area shall be	located away from the main entrance to day care, and shall be contained with a

fence constructed of masonry, painted or treated wood or metal, at least five feet in height.

(c) For child day care facilities, at least 75 square feet of outside play area shall be provided for each child

1

Item 4.

(d) For adult day care facilities, at least 150 square feet of outdoor area for seating or exercise shall be provided. If 150 square feet of outdoor is not available on the site, the property owner must submit a written proposal that demonstrates that recreational activities for adults under the facility's care will be provided off-site. The City Manager, or his or her designee, is authorized to approve or deny this proposal.

(e) The use shall provide a designated area for the short-term parking of vehicles engaged in loading and unloading of children or adults under care. The designated area shall be located as close as practical to the principal entrance of the building and shall be connected to the building by a sidewalk.

(f) To the extent practical, new construction or additions to existing buildings shall be complementary and compatible with the scale and character of the surroundings and exterior materials shall be compatible with those used in the immediate neighborhood.

(g) An appropriate transition area between the use and adjacent property shall be provided by landscaping, screening or other site improvements consistent with the character of the neighborhood.

(h) The facility shall meet all applicable housing, building and fire codes and be licensed as required by the State of Minnesota.

(i) Day care centers located in a school or religious institution building originally constructed for use as a school or religious institution shall be considered a permitted accessory use, provided the standards contained herein are met.

(j) Day care centers located within an existing commercial or industrial facility and used only by employees of the operation conducted on the site shall be considered a permitted accessory use, provided the standards contained herein are met.

Here is the existing text, please let me know what you would like the proposed language to be.

Thanks,

Andrew

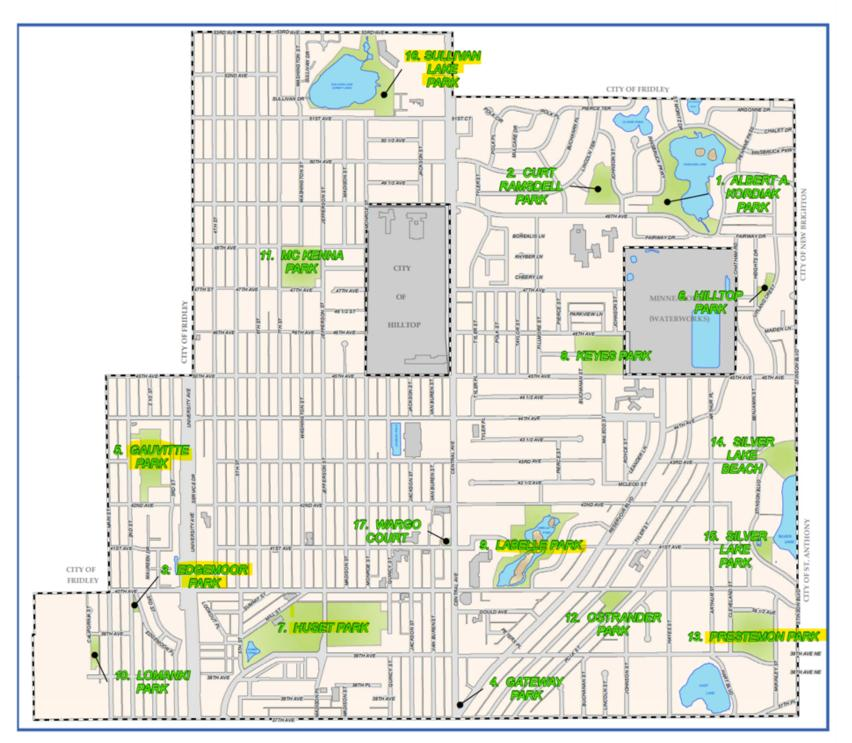
From: John D Anderson < idadesignarch@gmail.com >

**Sent:** Monday, March 25, 2024 3:40 PM

To: Andrew Boucher < ABoucher@columbiaheightsmn.gov>

**Subject:** Re: johnny five

Hi Andrew,



## 9502.0425 PHYSICAL ENVIRONMENT.

- Subpart 1. **Indoor space.** The licensed capacity of the day care residence must be limited by the amount of usable indoor space available to children. A minimum of 35 square feet of usable indoor space is required per child.
- A. Bathrooms, closets, space occupied by major appliances, and other space not used by children may not be counted as usable space. Space occupied by adult furniture, if it is used by children, may be counted as usable indoor space.
- B. Usable indoor space may include a basement if it has been inspected by a fire marshal, is free of hazard, and meets the minimum exiting standards specified in subpart 4.
- Subp. 2. **Outdoor play space.** There must be an outdoor play space of at least 50 square feet per child in attendance, adjacent to the residence, for regular use, or a park, playground, or play space within 1,500 feet of the residence. On-site supervision must be provided by a caregiver for children of less than school age when play space is not adjacent to the residence. Enclosure may be required by the agency to provide protection from rail, traffic, water, or machinery hazard. The area must be free of litter, rubbish, toxic materials, water hazards, machinery, unlocked vehicles, human or animal wastes, and sewage contaminants.
- Subp. 3. **Water hazards.** Swimming and wading pools, beaches, or other bodies of water on or adjacent to the site of the residence must be inaccessible to children except during periods of supervised use. Wading pools, as defined in chapter 4717, must be kept clean. When children use a swimming pool, as defined in chapter 4717, or beach, an attendant trained in first aid and resuscitation shall be present. Any public swimming pool, as defined in chapter 4717, used by children must meet the requirements of chapter 4717.
  - Subp. 4. [Repealed, L 2019 1Sp9 art 2 s 134]
- Subp. 5. Occupancy separations. Day care residences with an attached garage must have a self-closing, tight fitting solid wood bonded core door at least 1-3/8 inch thick, or door with a fire protection rating of 20 minutes or greater and a separation wall consisting of 5/8 inch thick gypsum wallboard or its equivalent on the garage side between the residence and garage.
- Subp. 6. **Vertical separations.** For group family day care homes with a licensed capacity of more than ten children, a 1-3/4 inch solid wood core door or a door and frame with at least a 20-minute fire protection rating, must be provided whenever more than two floors of the residence are connected. These doors must be equipped with self-closing devices.
- Subp. 7. **Heating and venting systems.** The following heating and venting guidelines must be met:
  - A. Stove and heater locations must not block escape in case of a fire.
- B. Gas, coal, wood, kerosene, or oil heaters must be vented to the outside in accordance with the State Building Code.

2

- C. Combustible items must not be located within 36 inches of the furnace or other heating sources.
- D. Whenever in use, fireplaces, wood-burning stoves, solid fuel appliances, space heaters, steam radiators, and other potentially hot surfaces, such as steam pipes, must be protected by guards to prevent burns. All fireplaces, wood-burning stoves, space heaters, steam radiators, and furnaces must be installed according to the State Building Code.
- E. The furnace, hot water heater, and workshop area must be inaccessible to children. Separation may be by a door, partition, or gate. There must be allowance for air circulation to the furnace.
- F. Ventilation of usable space must meet the requirements of the State Building Code. Outside doors and windows used for ventilation in summer months must be screened when biting insects are prevalent.
- Subp. 8. **Temperature.** A minimum temperature of 62 degrees Fahrenheit must be maintained in indoor areas used by children.
- Subp. 9. **Infant and newborn sleeping space.** There must be a safe, comfortable sleeping space for each infant and newborn. A crib, portable crib, or playpen with waterproof mattress or pad must be provided for each infant or newborn in care. The equipment must be of safe and sturdy construction that conforms to volume 16, parts 1508 to 1508.7 and parts 1509 to 1509.9 of the Code of Federal Regulations, its successor, or have a bar or rail pattern such that a 2-3/8 inch diameter sphere cannot pass through. Playpens with mesh sidings must not be used for the care or sleeping of infants or newborns.
  - Subp. 10. Stairways. All stairways must meet the following conditions.
    - A. Stairways of three or more steps must have handrails.
- B. Any open area between the handrail and stair tread must be enclosed with a protective guardrail as specified in the State Building Code. The back of the stair risers must be enclosed.
- C. Gates or barriers must be used when children between the ages of 6 and 18 months are in care.
  - D. Stairways must be well-lighted, in good repair, and free of clutter and obstructions.
- Subp. 11. **Decks.** Decks, balconies, or lofts used by children more than 30 inches above the ground or floor must be surrounded by a protective guardrail and be constructed in accordance with the State Building Code. Wooden decks must be free of splinters and coated with wood preservative, paint, or constructed with treated wood.
  - Subp. 12. Locks and latches. Door locks and latches must meet the following guidelines:
- A. a closet door latch must be made so that children can open the door from inside the closet;

9502.0425

- B. every bathroom door lock must permit opening of the locked door from the outside and the opening device must be readily accessible to all caregivers; and
  - C. double cylinder (key required both sides) locks on exit doors are prohibited.
- Subp. 13. **Sewage disposal.** Day care residences must have toilet facilities and sewage disposal systems that conform to the State Building Code or local septic system ordinances. The toilets must flush thoroughly. Outdoor toilets are permissible when local ordinances allow.
- Subp. 14. **Construction, remodeling.** During construction or remodeling, children shall not have access to dangerous construction or remodeling areas within or around the residence.
- Subp. 15. **Interior walls and ceilings.** The interior walls and ceilings within the residence, as well as corridors, stairways, and lobbies must have a flame spread rating of 200 or less.
  - Subp. 16. [Repealed, L 2019 1Sp9 art 2 s 134]
  - Subp. 17. [Repealed, L 2019 1Sp9 art 2 s 134]
  - Subp. 18. Electrical services. The following electrical guidelines must be met:
- A. all electric receptacles accessible to children under first grade must be tamper-proof or shielded when not in use;
- B. all major electrical appliances must be properly installed, grounded in accordance with the state electric code, and in good working order;
- C. extension cords shall not be used as a substitute for permanent wiring; extension cords and flexible cords shall not be affixed to structures, extended through walls, ceilings, floors, under doors or floor coverings, nor be subject to environmental damage or physical impact; and
  - D. electrical wiring must be sized to provide for the load and be in good repair.
- Subp. 19. **Smoking prohibited in group family child care home.** Pursuant to Minnesota Statutes, section 144.414, subdivision 2, smoking is prohibited in a group family child care provider's home during hours of operation.

**Statutory Authority:** MS s 14.386; 14.388; 245A.09; 252.28

**History:** 9 SR 2106; 10 SR 2617; 30 SR 585; L 2019 1Sp9 art 2 s 134

Published Electronically: October 30, 2019



# City of Columbia Heights | Community Development

3989 Central Avenue NE, Columbia Heights, MN 55421 • Ph: 763-706-3670 • Fax: 763-706-3671 • www.columbiaheightsmn.gov

# Subject: Importance of Accessible Playground Equipment at Daycare Facilities

Dear City Council,

I am writing to bring to your attention an important aspect of daycare facilities that requires consideration: the accessibility of playground equipment. New daycare centers with on-site playgrounds have an opportunity to provide equipment which is inclusive and accessible to all children. This may not be the case with city, county, or state parks. Children with physical disabilities are limited in their abilities to explore or interact with their environment and are deprived of normal childhood experiences. A newly constructed daycare facility has an opportunity to provide adaptable playground equipment at the time of construction.

Accessibility is not just a matter of compliance; it is a fundamental aspect of creating an environment where every child feels valued and included. By incorporating accessible playground equipment, we not only meet the needs of children with disabilities but also foster a sense of belonging and camaraderie among all children. It promotes empathy, understanding, and respect for individual differences from a young age.

Here are several reasons why keeping daycare playground equipment on site is crucial:

- Inclusivity: Accessible playground equipment allows children with disabilities to actively participate in outdoor play alongside their peers, fostering a sense of belonging and friendship. Leaving this in the hands of the proprietor provides faster on-site control of necessary adaptations to the equipment.
- 2. Physical Development: Outdoor play is vital for the physical development of children. Accessible equipment ensures that all children can engage in physical activities that promote gross motor skills, balance, and coordination.
- 3. Social Interaction: Playgrounds are spaces where children learn valuable social skills such as cooperation, communication, and teamwork. Accessible equipment encourages interaction among children of diverse abilities, promoting empathy and understanding.
- 4. Legal Compliance: Ensuring accessibility is not just a moral imperative but also a legal requirement. By providing accessible playground equipment on-site, we demonstrate our commitment to complying with accessibility standards and regulations.

5. Community Engagement: An inclusive environment not only benefits the children in their care but also fosters positive relationships with parents, caregivers, and the wider community. It showcases our dedication to providing quality care for all children.

Considering the importance of accessibility and inclusivity, I urge you to consider keeping outdoor daycare playgrounds on-site and in the hands of the proprietor so the equipment and conditions can be quickly adapted to the needs of the children served.

Keeping daycare playgrounds on site will not only enhance the experiences of the children in their care but also uphold our commitment to providing a welcoming and inclusive environment for all.

Thank you for your attention to this matter. If you have any questions or would like to discuss this further, please do not hesitate to contact me.

Sincerely,

Ryan Smith - Building Official

City of Columbia Heights

- a. The use is public or semi-public.
- b. The use meets the minimum setback requirements for principal structures.
- 6. Daycare facility. A state licensed facility, either as a primary, stand alone or accessory use provided that:
  - a. Outdoor Play Area.
    - i. Outdoor play areas and parking areas are landscaped and screened from abutting residential properties and arterial and collector roadways in compliance with Section 1006.06 of this Ordinance.
    - ii. Outdoor play areas are fenced and enclosed.
    - iii. Outdoor play areas are not allowed within the required front yard setbacks.
  - b. Street Access. The site and related parking and service are served by a street of sufficient capacity to accommodate the traffic which will be generated.
  - c. Parking. Adequate off-street parking is provided in a location separated from any outdoor play area(s). Adequate short-term parking or drop off area is provided within close-proximity to the main entrance
  - d. State Regulations. The conditions of all applicable Minnesota rules and regulations are satisfactorily met. No facility shall begin operation without a State license. Proof of approved applicable State licenses shall be provided to the Zoning Administrator.
- 7. Daycare as a conditional accessory use.
  - Accessory Use. The day care facility is an accessory use, located within the building of the principal permitted use and provided for employees of the principal use.
  - b. Outdoor Play Area. Outdoor play areas and parking areas are landscaped and screened from abutting residential properties in compliance with Section 1006.06 of this Ordinance.
- 8. Detached off-site accessory building associated with a single family residential use provided that:
  - a. The land upon which the accessory building is to be located is under the same ownership as the land to which it is to be an accessory.
  - b. All applicable building setback and performance standards of this Ordinance are satisfactorily met.
  - c. The lot upon which the principal structure (detached single-family dwelling) exists does not comply with minimum area requirements of the zoning district in which it is located.

545.420. - Allowed accessory uses and structures.

Item 4.

- (a) *In general.* Accessory uses and structures shall be allowed as identified in sections <u>545.430</u> through <u>545.680</u>.
  - (b) *Public parks.* The following individual uses, use categories, and structures shall be allowed accessory to public parks, subject to the specific primary and accessory use standards in this chapter. Additional accessory uses may be permitted as determined by the zoning administrator.
    - (1) Amphitheater.
    - (2) Botanical garden.
    - (3) Child care center.
    - (4) Coffee shop.
    - (5) Community centers.
    - (6) Community garden.
    - (7) Community provisions facility.
    - (8) Conservatory.
    - (9) Farmer's market.
    - (10) Indoor recreation area.
    - (11) Museum.
    - (12) Office.
    - (13) Outdoor recreation area.
    - (14) Performing or visual arts school.
    - (15) Public Safety and Welfare uses except for pretrial detention facilities.
    - (16) Reception or meeting hall.
    - (17) Recreational facilities.
    - (18) Rental of recreational equipment.
    - (19) Restaurant.
    - (20) Sports and health facility.
    - (21) Street and equipment maintenance facility for Park Board operations.
  - (c) Additional allowed accessory uses and structures. In addition to the accessory uses and structures listed in sections 545.430 through 545.680, the zoning administrator may allow other accessory uses and structures, provided the zoning administrator determines that the proposed accessory use or structure is substantially similar to an accessory use or structure listed above in the manner provided for in this article, governing determination of substantially similar uses, or the zoning administrator determines that the proposed accessory use or structure meets the standards as specified in section 545.310 above.

# 3. Specific standards in the B-1, Office Business District.

Item 4.

In addition to the standards specified in subdivision 2, no conditional use permit shall be granted unless the city council determines that each of the following specific standards will be met.

- a) Business service uses normally associated with office developments and containing limited retail activity:
- 1) shall not result in any exterior building modifications, including truck docks, separate entrances, freestanding signs or overnight truck parking; and
  - 2) shall not exceed more than 25 percent of the gross floor area.
- b) Residential dwelling units:
  - 1) building and site design shall provide a quality residential environment which is compatible with the permitted use;
  - 2) residential uses must be within an existing building or constructed as part of a mixed use development;
- 3) at least two off-street parking spaces must be provided for the dwelling unit, with such parking to be in a garage, carport or on a paved area specifically intended for that purpose, but not within a required turnaround;
  - 4) the dwelling unit must be in compliance with all applicable building, housing, electrical, plumbing, heating and related city codes;
- 5) the use will be permitted only where the dwelling unit will not have an undue adverse impact on adjacent properties and where there will not be a substantial alteration of the neighborhood character; and
  - 6) the city may require buffering or screening if needed.
- c) Restaurants and cafeterias incorporated within a principal structure and oriented predominantly towards serving the needs of employees of the surrounding area but excluding drive-up and exterior walk-up facilities:
  - 1) only wall mounted signs, subject to the limitations of section 325 of the code of city ordinances, shall be permitted;
  - 2) shall not exceed 15 percent of the gross floor area or 3,000 square feet, whichever is less;
- 3) parking and vehicular circulation shall be in compliance with the requirements of section 300.28 of this ordinance and shall be adequate to accommodate the restaurant;
- 4) shall only be permitted when it can be demonstrated that operation will not significantly lower the existing level of service as defined by the institute of traffic engineers on streets and intersections; and
  - 5) hours of operation shall be limited to 8:00 a.m. to 9:00 p.m.
- d) Storage, assembly or servicing incidental to the principal use:
  - 1) shall not require any exterior modifications to the structure.
- e) Hospitals and medical clinics:
  - 1) shall not be adjacent to low density residential areas;
  - 2) site shall have direct access to collector or arterial street as defined in the comprehensive plan; and
  - 3) emergency vehicle access shall not be adjacent to or located across a street from any residential use.
- f) Minor manufacturing or assembly incidental to the principal use:
  - 1) shall be no outside storage of materials or trucks;
  - 2) truck deliveries shall only be permitted when it is evident that they will not detract from the site or adjoining residential areas; and
  - 3) shall not exceed 25 percent of the gross floor area.
- g) Heliports:
  - 1) shall conform to all applicable federal aviation administration regulations;
  - 2) shall establish and utilize approach and departure routes over non-residential areas to the maximum extent possible;
  - 3) hours of operation limited to 7:00 a.m. to 9:00 p.m., inclusive, excluding emergencies;
  - 4) shall not be located within 500 feet of residential areas; and
  - 5) shall be provided with a dust free landing pad.
- h) Hotels and motels:
  - 1) shall not be located adjacent to any low density residential parcels as identified in the comprehensive plan;
  - 2) shall be developed to serve primarily the office district in which the use is located; and
  - 3) shall only be permitted when it can be demonstrated that operation will not significantly lower the existing level of service as

Item 4.

- i) Financial institutions, with or without drive-up facilities: drive-through facilities and stacking areas are subject to the following requirements:
  - 1) must not be located adjacent to any residential lot lines;
  - 2) must be provided with a suitable visual screen from adjacent properties;
  - 3) stacking for a minimum of six cars per aisle must be provided within applicable parking lot setbacks;
- 4) will only be permitted when it can be demonstrated that operation will not significantly lower the existing level of service as defined by the institute of traffic engineers on streets and intersections; and
  - 5) must be subordinate to and associated with a permitted use located within a building on the site.
- j) Licensed day care facilities:
  - 1) shall have loading and drop-off points designed to avoid interfering with traffic and pedestrian movements;
- 2) outdoor play areas shall be located and designed in a manner which mitigates visual and noise impacts on adjoining residential areas;
  - 3) one parking space for each six children based on the licensed capacity of the center; and
  - 4) shall obtain all applicable state, county and city licenses.
- k) Cemeteries:
  - 1) minimum lot size of five acres;
- 2) located in proximity to a collector or arterial roadway as identified in the comprehensive plan or otherwise located so that access can be provided without conducting significant traffic on local residential streets;
  - 3) direct views from all adjoining residential parcels shall be buffered by appropriate means; and
  - 4) site and building plan subject to review pursuant to section 300.27 of this ordinance.
- 1) Marinas:
  - 1) minimum lot size of two acres;
- 2) located in proximity to a collector or arterial roadway as identified in the comprehensive plan or otherwise located so that access can be provided without conducting significant traffic on local residential streets;
  - 3) direct views from all adjoining areas shall be screened, with particular attention to screening exterior storage;
  - 4) approval by city fire marshal and by all governmental agencies having jurisdiction over adjacent body of water; and
  - 5) site and building plan subject to review pursuant to section 300.27 of this ordinance.
- m) Public buildings or facilities and cabinets larger than 150 cubic feet that hold utility equipment:
  - 1) site and building plan subject to review pursuant to section 300.27 of this ordinance.
- n) Telecommunications facilities are subject to the provisions of Section 300.34.
- o) Utility poles and appurtenances (such as wires) that are over 60 feet in height and freestanding upon the ground, transmission lines that are not subject to state review under the Minnesota power plant siting act, and substations and other related facilities:

## Phase I (Application for Conditional Use Permit):

- 1) The applicant must first participate in a task force study with city staff. The task force may also include landowners representing residential interests that may be affected. The task force will review alternatives for the proposed location. The applicant must submit an alternatives analysis to the task force that includes:
- a. documentation demonstrating the need and purpose for such a facility so that alternatives to the facility can be adequately assessed;
  - b. all of the alternatives considered by the applicant;
  - c. alternative locations;
- d. a "no-build" alternative that discusses measures that could be taken in an attempt to meet the documented need without construction of the facility; and
  - e. designation of the applicant's preferred location.
- 2) The city may retain an independent technical expert paid for by the applicant to assist the task force. The expert must be acceptable to the applicant, who may not unreasonably withhold this acceptance. The applicant will have five business days to reject the city's selected expert after receiving notice from the city. If the applicant does not reject the expert within that time, the expert will be deem 95

to be acceptable. The task force will conduct an analysis of the alternatives and present its report to the city council. The council narrow the alternatives to two for each facility. One of those alternatives may be a no-build alternative.

Item 4.

- 3) The applicant will then submit an application for a conditional use permit with the following information for each alternative selected by the city council:
  - a. the cost;
  - b. the amount of vegetation that would be removed or damaged;
- c. for an electrical transmission line or substation, a summary of current research regarding the health effects of EMF levels, conducted by health and scientific professionals, including those who do and do not receive utility sponsorship;
- d. for an electrical transmission line or substation, EMF levels under maximum and average anticipated loading at the base of the utility poles, underneath the wires between the poles, at ground level above underground wires, at the edge of the property line, at the edge of the closest habitable building, and at the point above ground where there would be the greatest EMF level;
- e. for an electrical transmission line or substation, reasonable and prudent measures to minimize EMF levels along all alternative routes; and
  - f. depictions of the views of the proposed facility, if above ground, from at least two directions selected by city staff.
- 4) All alternative routes for transmission lines must comply with the following unless the applicant shows that this is not reasonable or prudent:
- a. the routes must be on or along corridors presently used for public roads, public trails, railroads, or above-ground utilities, or on corridors which were previously used for such purposes and which are being retained for future public or utility purposes;
- b. arterial or collector streets must be used instead of local roadways, except that local roadways may be used where above-ground electrical lines already exist; and
- c. platted utility easements in residential zones which do not abut public roads or roadway easements may not be used, unless the lines are placed underground.
- 5) After receiving a complete application, the planning commission must hold a public hearing on the application. At least 10 days before this hearing, the city must mail notice of the hearing to all owners of property wholly or partially within a 400-foot radius of any portion of the alternative locations to be presented to the planning commission.
- 6) The planning commission will recommend a preferred alternative to the city council. The city council will select an alternative for each facility by a majority vote of the members present. The planning commission and council may impose reasonable conditions as part of the approval to protect adjacent property and people.
  - 7) In making their decisions, the planning commission and city council must consider the following factors:
    - a. the potential adverse aesthetic, economic, environmental, social, health, and safety impacts on adjacent properties or people;
    - b. the potential interference with public use of public property;
    - c. the applicant's need to adequately and reliably serve customers within the relevant service area now and in the foreseeable future;
    - d. compliance with the requirements in subparagraph 4;
    - e. cost; and
    - f. the purposes in section 300.01 and the general standards in section 300.16, subd. 2 and section 300.21, subd. 2.
- 8) The applicant may notify the city and request selection of a different alternative after the council's action if the applicant believes that it cannot use the selected alternative because of a reason that was beyond its own control and not apparent during the selection process. The council will choose a different alternative if it finds that the applicant is prevented from the using the selected location.

# Phase II (Site Plan Review):

- 9) The applicant must apply for site plan approval after receiving the conditional use permit and before beginning construction. At the applicant's request, the city council may choose to consider the site plan at the time of the conditional use permit. The application must comply with the conditions specified in paragraphs (9) through (13). The applicant must obtain sufficient interest in the property needed for that alternative before applying for the approval. The city planner must reject an application for a location other than the selected alternative, and it will not be considered.
- 10) The applicant must submit a landscape plan prepared by a registered landscape architect. The plan must be designed to mitigate the amount of trees removed for the facility and must minimize the visual impact on abutting properties caused by the facility. The landscape plan will be subject to review and approval by the city pursuant to section 300.27, subd. 14 through subd. 19 of this code, except the minimum landscape requirements in subd. 15(a). The applicant must submit financial security acceptable to the city to ensure compliance and must install and maintain the landscaping in compliance with those code provisions and the plan as approved by the city. With the concurrence of the abutting property owner, the landscape plan may include plantings on abutting property. In that case, the applicant will be responsible for installation, and the abutting property owner will be responsible for the maintenance of the landscaping.
- 11) The applicant must design the facility to minimize its visual impact. The applicant must submit configuration, material and co options that are technically feasible. The city may require the applicant to design the facility in a manner that reduces the visual impa

of the project, including regulating the height and spacing of utility poles. Utility poles may not exceed 80 feet in height, except needed to cross a major roadway such as a freeway.

Item 4.

- 12) The facility must not interfere with the use of public right-of-way, including use for vehicular and pedestrian travel, snow storage, and lateral support.
- 13) The applicant and any subsequent owner must continually maintain the facility in good condition, including repainting or restaining deteriorated surface finishes, securing poles and guy wires to the ground, and replacing poles that are in a deteriorated condition.

(Amended by Ord. 2016-08, effective May 23, 2016; Amended by Ord. 2014-07, adopted March 24, 2014; amended by Ord. 2012-07, adopted June 25, 2012; Ord. 2011-02, adopted April 18, 2011; amended by Ord. No. 2023-02, effective February 27, 2023)

# 1009.02 CONDITIONAL USES

- A. Purpose: Several land uses and structures have been designated as conditional uses in certain zoning districts; the purpose of the conditional use review process is to ensure that proposed conditional uses will satisfy applicable standards and criteria established for the protection of the public health, safety, and general welfare. Particular conditional uses may be subject to specific requirements in addition to the general standards and criteria pertaining to all conditional uses, and any conditional uses may be approved with conditions considered reasonable and necessary to enhance compatibility with surrounding uses.
- B. Applications: The owner of property on which a conditional use is proposed shall file an application for approval of the conditional use by paying the fee set forth in Chapter 314 of this Code and submitting a completed application form and supporting documents as set forth on the application form. In addition, for applications pertaining to City-owned land in a Park and Recreation District, the proposed conditional use shall be reviewed for recommendation by the Parks and Recreation Commission prior to submission of an application for approval. Complete applications shall be reviewed in a public hearing before the Planning Commission and acted upon by the City Council according to the process set forth in Chapter 108 of this Code. If a proposed conditional use is denied, an application for substantially the same conditional use on the same property shall not be accepted within 1 year of the date of the denial.
- C. General Standards and Criteria: When approving a proposed conditional use, the Planning Commission and City Council shall make the following findings:
  - 1. The proposed use is not in conflict with the Comprehensive Plan;
  - 2. The proposed use is not in conflict with any Regulating Maps or other adopted plans;
  - 3. The proposed use is not in conflict with any City Code requirements;
  - 4. The proposed use will not create an excessive burden on parks, streets, and other public facilities; and
  - 5. The proposed use will not be injurious to the surrounding neighborhood, will not negatively impact traffic or property values, and will not otherwise harm the public health, safety, and general welfare.
- D. Specific Standards and Criteria: When approving the conditional uses identified below, all of the additional, specific standards and criteria shall apply.
- 1. Animal Boarding, Animal Day Care, Kennel: If outside exercise runs or other outdoor activities are contemplated, the following standards shall be met:
  - a. Outdoor dog runs or exercise areas shall be located at least 100 feet from a residentially zoned property or property in residential use or shall have, at the time of application for conditional use approval, the written support of all owners of such properties within 100 feet; and
  - b. Any portion of an outdoor kennel facing an adjacent property shall be screened from view by a solid fence, hedge or similar plant material.
- 2. Bank, Financial Institution: There are no specific standards for this use.
- 3. Bed and Breakfast Establishment:
  - a. The use shall only be conducted in a one-family dwelling and shall be limited to a maximum of 4 sleeping rooms.

- b. Breakfast is the only meal that may be served, and it shall be limited to registered guests.
- c. Length of stay shall not exceed 21 consecutive days for each registered guest.
- 4. Building Height Increase: There are no specific standards for increased building height where allowed by the applicable zoning district requirements
- 5. Caretakers Dwelling: There are no specific standards for this use.
- 6. College, or Post-secondary School, Campus:
  - a. A facility established after the effective date of this ordinance shall have vehicular access to a collector or higher classification street.
  - b. A campus master plan shall be required to address the management of pedestrian, bicycle and vehicular circulation, relationship to surrounding land uses, and buffering and screening of adjacent uses to mitigate any impacts of a new or expanded/intensified campus.
- 7. Communications Equipment Shortwave Radio and TV Antennas: There are no specific standards for this use.
- 8. Community Residential Facility, State Licensed, Serving 7-16 Persons: there are no specific standards for this use.
- 9. Day Care Center: There are no specific standards for this use.
- 10. Day Care Facility, Group Family: There are no specific standards for this use.
- 11. Dormitory: There are no specific standards for this use.
- 12. Drive-through Facilities:
  - a. Drive-through lanes and service windows shall be located to the side or rear of buildings and shall not be located between the principal structure and a public street, except when the parcel and/or structure lies adjacent to more than one public street and the placement is approved by the Community Development Department.
  - b. Points of vehicular ingress and egress shall be located at least 60 feet from the street right-of-way lines of the nearest intersection.
  - c. The applicant shall submit a circulation plan that demonstrates that the use will not interfere with or reduce the safety of pedestrian and bicyclist movements. Site design shall accommodate a logical and safe vehicle and pedestrian circulation pattern. Queuing lane space shall be provided, sufficient to accommodate demand, without interfering with primary driving, entrance, exit, pedestrian walkways, or parking facilities on site. The circulation plan shall be made a condition of approval and shall survive any and all users of the drive-through and may need to be amended from time to time to ensure continued compliance with this condition. Said amendments to the circulation plan will require an amendment to the conditional use.(Ord 1575, 07-22-2019)
  - d. Speaker box sounds from the drive-through lane shall not be loud enough to constitute a nuisance on an abutting residentially zoned property or property in residential use. Notwithstanding this requirement, such speaker boxes shall not be located less than 100 feet from an existing residentially zoned property or property in residential use. (Ord. 1563, 8-27-2018)
  - e. Drive-through canopies and other structures, where present, shall be constructed from the same materials as the primary building and with a similar level of architectural quality and detailing.

Sec. 65.222. - Day care.

The care of one (1) or more children on a regular basis, for periods of less than twenty-four (24) hours per day, in a place other than the child's own dwelling unit. Day care includes family day care, group family day care and child care centers, as hereinafter defined.

- (1) Family day care. A day care program providing care for not more than ten (10) children at one (1) time, and which is licensed by the county as a family day care home. The licensed capacity must include all children of any caregiver when the children are present in the residence.
- (2) *Group family day care.* A day care program providing care for no more than fourteen (14) children at any one (1) time of which no more than ten (10) are under school age and which is licensed by the county as a group family day care home. The licensed capacity must include all children of any caregiver when the children are present in the residence.
- (3) Child care center. A day care program licensed by the state or the city as a child care center. Child care centers include programs for children known as nursery schools, day nurseries, child care centers, play groups, day care centers for school age children, after school programs, infant day care centers, cooperative day care centers, preschool and Head Start programs.

Standards and conditions:

- (a) In RL-H1 residential districts, a child care center shall be located in a nonresidential structure currently or formerly occupied by a church, community center, school or similar facility. In industrial districts, a child care center must be accessory to a principal use permitted in the district.
- (b) A fence at least three and one-half (3½) feet in height shall surround all play areas located in a front yard or adjacent to a public or private street.

(Ord 18-1, § 1, 1-24-18; Ord 22-3, § 1, 1-19-22; Ord 23-43, § 6, 10-18-23)

**Editor's note**— See editor's note, § 65.221.

Item 4.



# City of Columbia Heights | Community Development Department

3989 Central Avenue NE, Columbia Heights, MN 55421 • Ph: 763-706-3670 • Fax: 763-706-3671 • www.columbiaheightsmn.gov

# **NOTICE OF PUBLIC HEARING**

Date of Hearing: May 7, 2024

Subject: Public Hearing Notice – Zoning Text Amendment from JDA Design Architects and Mohamed

Abdulle proposing to amend City Code 9.107 Specific Development Standards related to Day

Care Centers.

Dear Resident/Affected Property Owner:

The City of Columbia Heights has received a Zoning Text Amendment application from JDA Design Architects and Mohamed Abdulle proposing to amend 9.107 Specific Development Standards (C)(16) for Day Care Centers and allow for child day care centers to use an adjacent public park within 1,500 feet of the property in lieu of an on-site play area. Section 9.104 (F) of the Zoning Ordinance requires the Planning Commission to hold a public hearing on the zoning amendment and make findings before submitting a recommendation to City Council.

You are receiving this notice because the property that you own (Affected Property), and/or reside in, is located within 350 feet of the Subject Property. The Planning Commission of the City of Columbia Heights will hold a Public Hearing on this matter on <u>Tuesday</u>, <u>May 7, 2024 at 6:00 p.m.</u> in the City Council Chambers of Columbia Heights City Hall, located at 3989 Central Avenue NE. A map of the Subject Property is attached. A full copy of the application is on file at City Hall and is available for review upon request.

You are welcomed and encouraged to participate in the Public Hearing for this matter by attending the May 7, 2024 Planning Commission meeting. If you cannot attend the meeting, but would like to provide input, you can submit correspondence via email to abouther@columbiaheightsmn.gov or by mail at:

City of Columbia Heights Attn: Community Development 3989 Central Avenue NE Columbia Heights, MN 55421

You can participate in the meeting live and online by using Microsoft Teams at the login link below or call-in:

# Join Microsoft Teams Meeting Online

Meeting ID: 252 58 988 371

Passcode: ugquG3

# **Dial-in for Microsoft Teams Meeting**

+1-312-626-6799

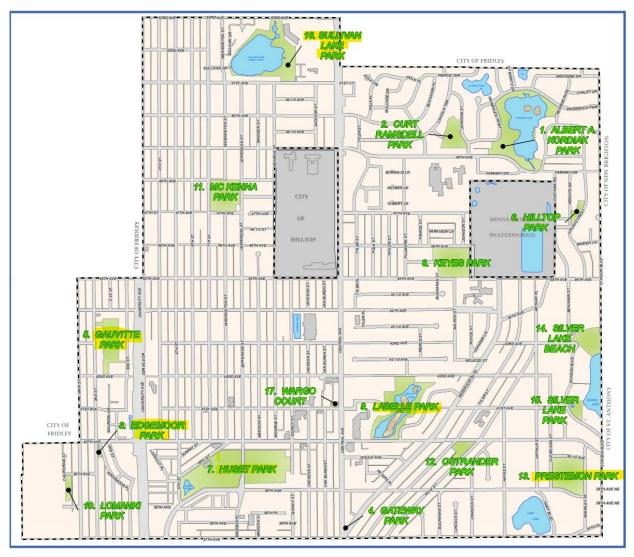
If you have any questions about this proposal, please do not hesitate to contact the City of Columbia Heights Community Development Division at (763) 706-3673.

Andrew Boucher Community Development Planner, City of Columbia Heights

\*\* Landowners (Commercial and Residential): If you do not reside on the Affected Property, located 350 feet from the Subject Property, it is your responsibility to share this notice with your tenants. This notice should be posted in a public place on your property or mailed directly to the tenants residing or leasing space on the Affected Property.

# -SUBJECT PROPERTY LOCATION-(Highlighted in yellow)

FIGURE 7-1. CITY PARKS



Source: City of Columbia Heights



Not Actual Size

#### CITY OF COLUMBIA HEIGHTS PLANNING COMMISSION

# NOTICE OF PUBLIC HEARING

Notice is hereby given that the Planning Commission of the City of Columbia Heights will conduct a public hearing in the City Council Chambers of City Hall at 3989 Central Avenue NE on Tuesday, May 7, 2024, at 6:00 p.m. The order of business is as follows:

A request for a Zoning Text Amendment from the JDA Design Architects and Mohamed Abdulle proposing to amend City Code 9.107 Specific Development Standards (C)(16) Day Care Centers and include language allowing child day care facilities to utilize an adjacent public park to the property within 1,500 feet. Section 9.104 (F) of the Zoning Ordinance requires the Planning Commission to hold a public hearing on the zoning amendment and make findings before submitting a recommendation to City Council.

Notice is hereby given that all persons having an interest will be given an opportunity to be heard. For questions, contact Andrew Boucher, City Planner, at (763) 706-3673.

Published in The Life April 19, 2024 1388296



# -Public Notice Ad Proof-

This is the proof of your ad scheduled to run on the dates indicated below. Please proof read carefully. If changes are needed, please contact us prior to deadline at Cambridge (763) 691-6000 or email at publicnotice@apgecm.com

Publications:

BSLP Col Hght Frid Life

Date: 04/15/24

Account #: 414681

Customer: CITY OF COLUMBIA HEIGHTS

Address: 3989 CENTRAL AVE NE

COLUMBIA HEIGHTS

Telephone: (763) 767-6580

Fax: (763) 706-3637

Ad ID: 1388296

Copy Line: May 7 PH Zoning Text Amendment

PO Number:

Start: 04/19/24 Stop: 04/19/2024 Total Cost: \$57.50 # of Lines: 44 Total Depth: 4.917 # of Inserts: 1 Ad Class: 150

Phone # (763) 691-6000

Email: publicnotice@apgecm.com

Rep No: CA700

Contract-Gross

From: Donna Conwell <dsc01@comcast.net>
Sent: Wednesday, April 24, 2024 11:09 AM

**To:** Andrew Boucher

**Subject:** Regarding Public Hearing Notice to Amend City Code 9.107 Related to Day Care Centers

SUBJECT: Public Hearing Notice - Zoning Text Amendment from JDA Design Architects and Mohamed Abdulle proposing to amend City Code 9.107 Specific Development Standards related to Day Care Centers (Date of hearing May 7, 2024)

# To Whom It May Concern:

I am writing in response to a notice of public hearing I recently received related to the subject cited above. The notice states the amendment relates to specific development standards for day care centers and would "allow for child day care centers to use an adjacent public park within 1,500 feet of the property in lieu of an on-site play area. While I am in full support of children and their right and need to play, I am do not support using public park space by day care centers, including private or public schools, for this purpose. These businesses should provide their own recreational facilities and equipment for use by the children they are paid to care for. Public parks are for the use of all residents and their individual children. To have access to recreational equipment (e.g., swings, slides, etc.) essentially obstructed by a day care center business for use by its customers is not an acceptable use of these public areas, facilities, and equipment. For the record, I have no objection to day care operated out of someone's individual home using a local public park for the benefit of the children in their care.

Respectfully,

Donna Conwell (Columbia Heights, MN, Labelle Park area resident)

From: Jennifer Kane <jekane32@gmail.com>
Sent: Monday, April 22, 2024 11:28 AM

**To:** Andrew Boucher

**Subject:** Re: FW: Zoning Text Amendment

Hi Andrew,

Questions I have:

What degree of full park access will the daycare children have: will it be possible that the children approach fence lines in their play (and thereby potentially trigger unsupervised dogs in those back yards). I have a large dog. He is protective of his yard and will charge and bark at unknown people who approach the backyard gate to my property. We have a Beware of Dog sign on the gate.

What hours will daycare children be at play in the park. Will there be a predictable schedule that the daycare follows (that we can follow or be aware of also).

Can property owners or community citizens use the park at will (with dogs and children/grandchildren) while daycare children are there playing.

Discussion of increase in discarded trash or forgotten clothing/toys if this moves ahead.

A benefit of the proposal: this could result in the park maintenance schedule being attended to with more diligence. 1) the dandelions being sprayed; 2) the park being mowed regularly; 3) sticks and brush being raked and collected from the large sandbox area; 4) basketball hoops being repaired; and 5) the interior park fence lines being maintained and trimmed.

Thanks Andrew,

Jen Kane 250 44th Avenue NE Columbia Heights

On Mon, Apr 22, 2024 at 11:00 AM Andrew Boucher <ABoucher@columbiaheightsmn.gov> wrote:

> >

>

- > ----Original Message-----
- > From: Andrew Boucher
- > Sent: Friday, April 19, 2024 12:05 PM
- > Cc: Aaron Chirpich < A Chirpich@columbiaheightsmn.gov >; Mitchell Forney
- > <MForney@columbiaheightsmn.gov>
- > Subject: RE: Zoning Text Amendment

>

From: RENEE GOWAN <rcgowan@comcast.net>

**Sent:** Monday, April 22, 2024 3:04 PM

To: Andrew Boucher
Cc: Aaron Chirpich

**Subject:** Re: FW: Zoning Text Amendment

#### Andrew

Thank you for speaking with me today and providing input regarding day care centers and the use of public parks. My question are as follows:

Would the addition of these day care centers be a burden to what I can assume are limited crews for maintenance and trash removal? As I stated to you, I live directly across from Huset Park and the children and parents leave an enormous amount of trash daily which I pick up so I am not ashamed of where I live.

Are there monies designated for daily clean up in these parks?

How many people will be supervising the children daily? We have had buses of children at Huset Park who took over the entire play area and other children would just leave the area. Also how will our residents be able to walk dogs or want to have picnics on the grounds at the same time? Will our Association be paying higher taxes for the centers? Thank you and I look forward to meeting you on May 7.

On 04/22/2024 2:14 PM CDT Andrew Boucher <a href="mailto:aboucher@columbiaheightsmn.gov">aboucher@columbiaheightsmn.gov</a> wrote:

# Renee,

Thank you for reaching out. The zoning text amendment is associated with a redevelopment project at 2201 37th Ave NE, which had previously received a Conditional Use Permit for a banquet hall/event space last July, but the owner (Mohamed Abdulle) also had some other speculative spaces for retail and office space before ultimately finding a tenant interested in opening a day care center. During the development process, there were difficulties in accommodating the on-site play area requirement for child day care centers. Mr. Abdulle engaged the services of JDA Design Architects to prepare some of their plans for the building construction as well as the prepare the zoning text amendment

From: STEVEN STROMQUIST <s7even.roy@icloud.com>

**Sent:** Friday, April 19, 2024 12:56 PM

**To:** Andrew Boucher

Cc: Aaron Chirpich; Mitchell Forney
Subject: Re: Zoning Text Amendment

Follow Up Flag: Follow up Flag Status: Flagged

Thank you, Mr. Boucher for your quick and informative response. I'll have to read it over again to really understand it! I certainly support additional affordable daycare for our city.

Steve

# Sent from my iPhone

> On Apr 19, 2024, at 12:05 PM, Andrew Boucher <ABoucher@columbiaheightsmn.gov> wrote:

>

> Hey Steve,

>

> Thank you for reaching out. The zoning text amendment is associated with a redevelopment project at 2201 37th Ave NE, which had previously received a Conditional Use Permit for a banquet hall/event space last July, but the owner (Mohamed Abdulle) also had some other speculative spaces for retail and office space before ultimately finding a tenant interested in opening a day care center. During the development process, there were difficulties in accommodating the on-site play area requirement for child day care centers. Mr. Abdulle engaged the services of JDA Design Architects to prepare some of their plans for the building construction as well as the prepare the zoning text amendment to amend the City Code and bring it into alignment with MN State Statute 9502.0425 (Physical Environment) which allows for a public park to be used if on-site outdoor play areas are not feasible on the subject property.

>

> This zoning text amendment would apply to all day care centers, but not necessarily all parks because some city parks are outside the maximum distance of 1,500 feet from commercially zoned properties where day care centers would be allowed; the parks that this zoning text amendment would apply to are:

>

- > Edgemoor Park
- > Gauvitte Park
- > Huset Park
- > Labelle Park
- > Prestemon Park
- > Sullivan Lake Park

>

> The remaining parks are either outside the distance allowed for a day care to use the park or the parks do not have any zones where day cares would be allowed. There are approximately 11 day care centers in Columbia Heights that this would apply to, but from my analysis, the vast majority of these day care centers already have on-site play areas or other built in amenities. Day care centers do not pay the city for licensure as they are licensed through the state, but they do pay city taxes. I've included our Community Development Coordinator, Mitch Forney, on this email so we can look further into the taxes, but they likely pay the same or similar taxes to what other businesses do.

>

> This is not the first time a zoning text amendment has been applied for, the City processed and approved a zoning text amendment for Adult Day Care Centers on June 12, 2017 allowing them to prepare a written proposal demonstrating

Item 4.

recreational activities for adults under the facility's care provided off-site. I've attached a copy of that ordinance chell the language for adult day care centers to be able to use a public park to meet their outdoor area requirements, I anticipate that this zoning text amendment would be identical to the one that was previously approved given that the uses are incredibly similar and in alignment with State Statute requirements in 9502.0425.

```
> Please let me know if you have any questions and I'm happy to discuss
> this further,
> Thanks,
>
> Andrew
>
>
> Andrew Boucher, AICP | City Planner
> City of Columbia Heights | Community Development Department
> 3989 Central Avenue NE | Columbia Heights, MN 55421
> aboucher@columbiaheightsmn.gov
>
>
> Direct: 763-706-3673 | Main: 763-706-3670
>
>
>
>
>
> -----Original Message-----
> From: STEVEN STROMQUIST <s7even.roy@icloud.com>
> Sent: Friday, April 19, 2024 11:10 AM
> To: Andrew Boucher < ABoucher@columbiaheightsmn.gov>
> Subject: Zoning Text Amendment
>
> Re: May 7 Hearing
> Where exactly are the properties located? Several widely spaced parks are highlighted on map.
> Is new construction planned?
> Who is JDA Design Architects & why are they involved? Who is Mohamed Abdullah? Is he a Columbia Heights resident.
Is he owner of said day care centers? Would this amendment apply to all day care providers? How many daycare
providers are there in Heights to which this amendment would apply? How much to daycare facilities pay to the city for
certification? Do they pay city taxes & employment taxes & property taxes?
> Given that there may be many daycare facilities in Heights homes, is this the first time a N Zoning Text Amendment has
been applied for?
> Thank you,
> Steve Stromquist
> 649 51st Ave NE
> COLUMBIA HEIGHTS
>
> Sent from my iPhone
```

Item 4.

> Disclaimer: Information in this message or attachment may be government data and thereby subject to the Minn Government Data Practices Act; may be subject to attorney-client or work product privilege; may be confidential, privileged, proprietary, or otherwise protected. The unauthorized review, copying, retransmission, or other use or disclosure of the information is strictly prohibited. If you are not the intended recipient of this message, please immediately notify the sender of the transmission error and then promptly delete this message from your computer system.

><1641.pdf>

#### **Andrew Boucher**

From: Randy Red <rps4thejob2015@gmail.com>

**Sent:** Sunday, April 28, 2024 3:28 AM

**To:** Andrew Boucher

**Subject:** Zoning Text Amendment - JDA Design Architects and Mohamed Abdulle

I Randall Schmit residing at 3983 Arthur Street NE, am against the proposal to amend 9.107 Specific Development Standards (C) (16) for Day Care Centers.

I vote no to allow Day Care Centers to use an adjacent public park within 1500 feet of the property in lieu of an on site play area.

Sincerely,

Randall P. Schmit



## COLUMBIA -HEIGHTSREDISCOVER THE HEIGHTS

#### **PLANNING COMMISSION**

AGENDA SECTION	PUBLIC HEARINGS
MEETING DATE	MAY 7, 2024

ITEM: Minor Subdivision for 5085 Central Avenue NE

**DEPARTMENT:** Community Development BY/DATE: Andrew Boucher, City Planner

**CASE NUMBER:** 2024-0507

**APPLICANT:** Terron Wright of the Architects Partnership, LTD on behalf of Chase Bank

**DEVELOPMENT:** Minor Subdivision of a portion of the parking lot of La Casita (5085 Central Avenue NE)

to create a separate lot for a new construction Chase Bank with a drive-thru ATM.

**LOCATION:** 5085 Central Avenue NE

**REQUEST:** Minor Subdivision

**PREPARED BY:** Andrew Boucher, City Planner

#### **INTRODUCTION:**

The Architects Partnership, LTD on behalf of Chase Bank and La Casita has requested approval of a Minor Subdivision proposing to split a portion of the La Casita parking lot into two separate parcels and in preparation of construction of a new 3,365 square foot banking facility with a drive-thru ATM on the proposed parcel located at 5085 Central Avenue NE (between 51st Ave/CT NE and Central Avenue NE).

The applicant is proposing to subdivide the existing 1.67 acre parcel and remove 52 of the 135 parking spaces on-site to create two separate lots, the La Casita parcel would be 1.18 acres and the Chase Bank parcel (5075 Central Avenue) would be 0.48 acres. The subject site is located at the northern end of the municipal boundary along Central Avenue and the surrounding adjacent properties are all zoned for Commercial use through the General Business District; further to the south, east, and west of those commercial properties are pockets of multi-family, duplexes, and single-family residential zoning adjacent to Central Avenue. The subject site is zoned, General Business District, and the use as a financial institution with a drive-thru ATM is permitted use in the district subject to Specific Development Standards 9.107 (18) for a drive-up facility.

The proposed subdivision would reduce the required parking for the restaurant to 83 parking spaces which is below the minimum requirements of 91 parking spaces for the restaurant, a deficit of 8 spaces. A total of 20 parking spaces are required for the financial institution, one (1) per 300 gross floor area and up to nine (9) employees at any one time; the applicant is proposing 14 parking spaces creating a combined deficit of 14 spaces. A shared parking agreement is a necessary condition of approval subject to approval by the City Attorney and filed with the Anoka County Recorder's Office within 60 days after approval of the shared parking use to ensure that both uses have compliant parking. As conditioned, the proposed minor subdivision meets subdivision regulations in accordance with City Code.

#### **COMPREHENSIVE PLAN**

The City's 2040 Comprehensive Plan guides the subject site, as well as properties to the north, south, east and west for "commercial land use" with "medium density and low density residential" further to the south and east of the commercial parcels. The Plan describes the "commercial" designation as follows:

The Commercial land use designation is primarily located along major transportation corridors and includes a variety of retail uses, services, and office uses.

The subject site also lies within "Opportunity Area #2B" of the Comprehensive Plan which overlays the segment of the Central Avenue from 37<sup>th</sup> Avenue NE to the Fridley Border, specifically between Central Avenue NE and 49<sup>th</sup> Avenue NE. In this regard, the Plan identifies the area as having development potential for future commercial use. Some of the guiding principles for redevelopment include commercial uses with appropriate parking and pedestrian accesses to Central Avenue and emphasizing on businesses that provide goods or services that appeal to the community at large as well as the adjacent neighborhoods. This area is described as having an emphasis on providing sidewalks, four season landscaping, and lighting.

## MINOR SUBDIVISION ISSUES AND ANALYSIS

**Lot Requirements.** According to Section 9.110(C) of the Zoning Ordinance, lots within the GB District must have a minimum lot area of 6,000 sq. ft. and a minimum lot width of 40 feet. Presently, the La Casita parcel (5085 Central Avenue) measures 72,834 sq. ft. with a width of 245 feet. As a result of the proposed minor subdivision, the La Casita would retain 51,834 sq. ft. (1.18 acres) and an additional lot would be created measuring 21,000 sq. ft. (.48 acres) and a width of 210 feet. Both proposed lots meet the minimum lot area and width requirements of the General Business (GB) District.

**Setbacks.** The proposed minor subdivision will result in changes to the setbacks as La Casita had corner lot setback requirements which are now applicable to the proposed lot. The General Business district parking and structure setbacks are as follows:

	Parking S	Setbacks:			Building S	Setbacks:	
Front:	Corner	Rear:	Side:	Front:	Corner	Rear:	Side:
15 feet	Side:	5 feet	5 feet	15 feet	Side:	20 feet	0 feet
	15 feet				15 feet		

The proposed minor subdivision configuration would result in the following setbacks for La Casita and Chase Bank, respectively:

La Casita Parking Setbacks:			La Casita Building Setbacks:				
Front:	Corner	Rear:	Side:	Front:	Corner	Rear:	Side:
15 feet	Side:	5 feet	5 feet	48.7 feet	Side:	81.2 feet	84 feet and
	N/A				N/A		9 feet

Chase Bank Parking Setbacks:			(	Chase Bank Bui	Ilding Setback	s:	
Front: 18 feet	Corner Side:	Rear: 5 feet	Side: 15 feet	Front: 42 feet	Corner Side:	Rear: 35 feet	Side: 15 feet
	15 feet				15 feet		

Both parcels will have building and parking lot setbacks that conform with 9.110 Commercial Districts (C) Lot dimension, height, and bulk requirements. The lot area, setback, height and lot coverage proposed satisfy these requirements.

**Easements.** Easements for drainage and utilities are required to be shown and cover any new drainage way or utility on the subject properties. No easements are being proposed to be vacated. As a condition of approval, the applicant is responsible for filing and recording any proposed easement with Anoka County Recorder's Office. As a condition of approval, a cross access easement for vehicular movement is required to be filed and recorded to provide access perpetually for all current and future owners.

The mutual nonexclusive driveway easement recorded in Doc. No. 664049 guarantees that both properties have access to right-of-way service, the City Attorney confirming that the recorded easement provides both parcels adequate access to the right-of-way.

**Recording.** As a condition of minor subdivision approval, the applicant will be responsible for the filing the approved subdivision with the Anoka County Recorder's Office. If the minor subdivision is not filed with the Anoka County recorder's Office within one year of the date of City Council approval, it will become invalid.

#### FINDINGS OF FACT

Section 9.104 (K) of the Zoning Code outlines specific conditions for the City Council to approve a minor subdivision. They are as follows:

1. The proposed subdivision of land will not result in more than three lots.

The proposed subdivision will result in two conforming lots as conditioned.

2. The proposed subdivision of land does not involve the vacation of existing easements.

No vacation of existing easements will occur because of the minor subdivision.

3. All lots to be created by the proposed subdivision conform to lot area and width requirements established for the zoning district in which the property is located.

Both newly created lots will conform to the lot width and lot area requirements of the applicable GB zoning designation.

4. The proposed subdivision does not require the dedication of public rights-of-way for the purpose of gaining access to the property.

The proposed subdivision does not require the dedication of public rights-of-way for the purpose of gaining access to the property.

5. The property has not previously been divided through the minor subdivision provisions of this article.

The subject property has not previously been subdivided via a minor subdivision process.

6. The proposed subdivision does not hinder the conveyance of land.

The proposed subdivision will not hinder the conveyance of land.

7. The proposed subdivision does not hinder the making of assessments or the keeping of records related to assessments.

The proposed subdivision is not expected to hinder the making of assessments or the keeping of records related to assessments.

8. The proposed subdivision meets all the design standards specified in Section 9.116.

As a condition of minor subdivision approval, all applicable design standards of Section 9.116 of the Zoning ordinance must be satisfied.

#### **STAFF REVIEW**

The Public Works Department, Police Department, and Fire Department have been provided copies of the application materials and the comments from each respective department are attached, if applicable.

In review of the application materials, Public Works/Engineering provided their department's requirements and comments on the proposed plat in a memo dated April 17, 2024, which is referenced as a condition of approval. General comments and plat requirements include:

- 1. Scheduling a pre-construction conference prior to any land alteration activities beginning;
- 2. Showing proposed drainage and utility easements over any new drainage way/utility;
- 3. All stormwater best management practices (BMPs) shall have designated drainage and utility easements recorded with the Plat or as a separate document at Anoka County.

Public Works and Engineering reviewed the erosion control plan and SWPPP as part of the submitted plan sets and had additional comments and requirements that are included in the attached memo, dated April 17, 2024 and added as conditions of approval for both the minor subdivision and site plan review.

#### RECOMMENDATION

Staff recommends that the Planning Commission recommend the following to the City Council:

- A. Approval of the Minor Subdivision of property located at 5085 Central Avenue NE (PID: 25-30-24-22-0065) into two separate parcels subject to the following conditions of approval:
  - 1. A shared parking agreement between La Casita and Chase Bank shall be proposed and subject to approval by the City Attorney and filed with the Anoka County Recorder's Office within 60 days after approval of the shared parking use to ensure that both uses have compliant parking.
  - 2. The applicant shall be responsible for filing the approved subdivision with the Anoka County Recorder's Office. The approved minor subdivision shall become invalid if the subdivision is not filed with the Anoka County Recorder's Office within one year of the date of City Council approval.
  - 3. The applicant shall adhere to the requirements and comments provided by the City Public Works and Engineering Departments in a memo dated April 17, 2024. The applicant is responsible for filing and recording any proposed easements with Anoka County Recorder's Office.
  - 4. A cross access easement for vehicular movement is required to be filed and recorded with Anoka County Recorder's Office to provide access perpetually for all current and future owners.

#### **RECOMMENDED MOTION(S):**

**MOTION:** Move to waive the reading of draft Resolution No. 2024-036, a Minor Subdivision for 5085 Central Avenue NE, there being ample copies available to the public.

**MOTION:** Move to recommend the Planning Commission give a positive recommendation to draft Resolution No. 2024-036, a Minor Subdivision for 5085 Central Avenue NE, and recommend City Council approve draft Resolution No. 2024-036 as presented and subject to the conditions of approval listed in the draft resolution.

#### **ATTACHMENT(S):**

Draft Resolution No. 2024-036
Minor Subdivision Application
Applicant Narrative
Existing Conditions
Proposed Lot Split
Recorded Document No. 664049 – Driveway access
Fire Department Comments
Engineering/Public Works Comments
Public Notice to Newspaper
Public Notice to Neighbors

#### **RESOLUTION NO. 2024-036**

A resolution of the Planning Commission for the City of Columbia Heights, Minnesota, recommending approval of a Minor Subdivision for the property located at 5085 Central Avenue NE (PID: 25-30-24-22-0065) in the City of Columbia Heights, MN;

**Whereas,** a proposal (Planning Case # 2024-0507) has been submitted by Terron Wright of the Architects Partnership, LTD on behalf of Chase Bank and La Casita as the property owner to the Planning Commission requesting approval of a Minor Subdivision at the following location:

ADDRESS: 5085 Central Avenue NE (PID: 25-30-24-22-0065)

#### **EXISTING LEGAL DESCRIPTION:**

That part of Lot 1, Block 1, COLUMBIA COURT, Anoka County, Minnesota, lying Westerly of a line described as follows:

Commencing at the Northeast corner of said Lot 1, thence South 89 degrees 56 minutes 00 seconds West, assumed basis for bearings, 150.00 feet along the North line of said Lot 1, to the point of beginning of the line to be described, thence South 00 degrees 31 minutes 23 seconds East a distance of 236.51 feet, thence South 89 degrees 35 minutes 09 seconds West a distance of 35.00 feet, thence South 00 degrees 31 minutes 23 seconds East a distance of 80.00 feet to a point on the South line of said Lot 1, distance of 185.00 feet Westerly from Southeast corner of said Lot 1, and said line there terminating.

#### PROPOSED LEGAL DESCRIPTIONS:

Parcel 1 (5085 Central Avenue NE)

That part of Lot 1, Block 1, COLUMBIA COURT, Anoka County, Minnesota, lying Westerly of a line described as follows:

Commencing at the Northeast corner of said Lot 1, thence South 89 degrees 56 minutes 00 seconds West, assumed basis for bearings, 150.00 feet along the North line of said Lot 1, to the point of beginning of the line to be described, thence South 00 degrees 31 minutes 23 seconds East a distance of 236.51 feet, thence South 89 degrees 35 minutes 09 seconds West a distance of 35.00 feet, thence South 00 degrees 31 minutes 23 seconds East a distance of 80.00 feet to a point on the South line of said Lot 1, distance of 185.00 feet Westerly from Southeast corner of said Lot 1, and said line there terminating.

Excepting the west 210 feet of the south 100 feet thereof.

Parcel 2 (5075 Central Avenue – Chase Bank Parcel)

The west 210 feet of the south 100 feet of that part of Lot 1, Block 1, COLUMBIA COURT, Anoka County, Minnesota, lying Westerly of a line described as follows.

Commencing at the Northeast corner of said Lot 1, thence South 89 degrees 56 minutes 00 seconds West, assumed basis for bearings, 150.00 feet along the North line of said Lot 1, to the point of beginning of the line to be described, thence South 00 degrees 31 minutes 23 seconds East a distance of 236.51 feet, thence South 89 degrees 35 minutes 09 seconds West a distance of 35.00 feet, thence South 00 degrees 31 minutes 23 seconds East a distance of 80.00 feet to a point on the South line of said Lot 1, distance of 185.00 feet Westerly from Southeast corner of said Lot 1, and said line there terminating.

#### THE APPLICANT SEEKS THE FOLLOWING:

1. Minor Subdivision to subdivide a 1.67 acre lot into two separate 1.18 and 0.48 acre parcels to accommodate a new construction banking facility and maintaining the existing restaurant and parking lot in accordance with City Code Section 9.104 (K).

**Whereas,** the Planning Commission held a public hearing as required by the City Zoning Code on May 7, 2024;

Whereas, the Planning Commission has considered the advice and recommendations of the Planning Commission regarding the effect of the proposed minor subdivision upon the health, safety, and welfare of the community and its Comprehensive Plan, as well as any concern related to traffic, property values, light, air, danger of fire, and risk to public safety, in the surrounding area;

**Now, therefore,** in accordance with the foregoing, and all ordinances and regulations of the City of Columbia Heights, the City of Columbia Heights Planning Commission makes the following:

#### **FINDINGS OF FACT**

- 1. The proposed subdivision of land will not result in more than three lots.
- 2. The proposed subdivision of land does not involve the vacation of existing easements.
- 3. All lots to be created by the proposed subdivision conform to lot area and width requirements established for the zoning district in which the property is located.
- 4. The proposed subdivision does not require the dedication of public rights-of-way for the purpose of gaining access to the property.
- 5. The property has not previously been divided through the minor subdivision provisions of this article.

- 6. The proposed subdivision does not hinder the conveyance of land.
- 7. The proposed subdivision does not hinder the making of assessments or the keeping of records related to assessments.
- 8. The proposed subdivision meets all the design standards specified in Section 9.116.

#### CONDITIONS

- A shared parking agreement between La Casita and Chase Bank shall be proposed and subject to approval by the City Attorney and filed with the Anoka County Recorder's Office within 60 days after approval of the shared parking use to ensure that both uses have compliant parking.
- 2. The applicant shall be responsible for filing the approved subdivision with the Anoka County Recorder's Office. The approved minor subdivision shall become invalid if the subdivision is not filed with the Anoka County Recorder's Office within one year of the date of City Council approval.
- 3. The applicant shall adhere to the requirements and comments provided by the City Public Works and Engineering Departments in a memo dated April 17, 2024. The applicant is responsible for filing and recording any proposed easements with Anoka County Recorder's Office.
- 4. A cross access easement for vehicular movement is required to be filed and recorded with Anoka County Recorder's Office to provide access perpetually for all current and future owners.

Passed this 7 <sup>th</sup> day of May, 2024	
Offered by: Seconded by: Roll Call:	
ROII Call:	Clara Walfa Chair
Attest:	Clara Wolfe, Chair
Andrew Boucher, City Planner	



Community Development Department 590 40<sup>th</sup> Ave. NE. Columbia Heights, MN 55421 Phone: (763) 706-3670

## MINOR SUBDIVISION (LOT SPLIT) APPLICATION ORDINANCE NO. 9.104 (K), 9.116 (C), 9.116 (D)

This application is subject to review and acceptance by the City. Applications will be processed only if all required items are submitted.

PROPERTY INFORMATION			
Project Address/Location: 5085 Central A	ve NE.		
Legal Description of property: See attached.			
Present use of property: Restaurant's parking	lot		
Proposed use of property: Financial institution			
Does the proposed lot split create a buildab	le lot? X	YesNo	
PROPERTY OWNER (As it appears on prope	rty title):		
Company Name/Individual (please print):	SAH Partnerhip_		
Contact Person (please print):Chac			
Mailing Address:4737 CR 101, Suite 243			
City:Minnetonka	State:MN_	Zip:	_55345
Daytime Phone:612-385-3797	Cell Phone:	612-385-3797	, 
Email Address: _chadanvary@outlook.com_			
Signature/Date: 4/3/24			
APPLICANT:			
Company Name/Individual (please print): The state of the	ne Architects Partner	ship, LTD.	
Contact Person (please print): Terron Wright			
Mailing Address: 200 S Michigan Ave.			
	State: IL	Zip: 60604	
City: Chicago  Daytime Phone: 561-628-9845	Cell Phone	 :	
Email Address: wright@tapchicago.com			
Signature/Date: 03/26/2024			

# COLUMBIA ( HEIGHTS

REASON FOR REQUEST (please attach a written narrative that describes how the proposed subdivision will be comparable to those lots already existing in the immediate neighborhood. There are some platted residential lots within the City that are different than the current standards. In reviewing requests for approval of lot splits in such areas, the City is particularly interested in determining that the lots to be created will be consistent with the character of the surrounding area.

	FOR OFFICE USE ONLY
CASE NO:APPLICATION REC'D BY:	DATE APPLICATION REC'D:
\$275.00 APPLICATION FEE REC'D:	RECEIPT NUMBER:
	Approved by Planning & Zoning Commission on
	Approved by City Council on

Revised June 2017



Aaron Chirpich Community Development Director City of Columbia Heights 3989 Central Ave. NE Columbia Heights, MN

April 01, 2024

Re: Project narrative for the property NEC Central Ave. and 51st Ave.

Dear Mr. Chirpich,

This letter is to detail our application for Site plan Review and Minor subdivision to build a new single-story +/- 3,384 SF freestanding retail banking center with an attached ATM drive up lane.

The proposed Chase Bank building, DU ATM lane and associated parking lot will be located at the northeast corner of Central Avenue and 51<sup>st</sup> Avenue. The new parking and landscaping will be implemented to improve the aesthetics of the area. The proposed bank intends to complement the architecture of the area to boost commercial activity within the Village. Secondly, the aim of this branch is to bring more job opportunities to the area to contribute to the economic growth of the community.

As previously mentioned, the design intent of the proposed Chase Bank is to complement the surrounding architecture of the area. The proposed Banking Center is comprised of cultured stone (hewn stone color), fiber cement panels in color "Ash" and "Bark", ACM in "DG Silver", along with a black anodized storefront system, and clear glassing. All the exterior cladding options are modern finishes and are long lasting cladding materials that will mesh well with the development growth of the area. Additionally, the proposed floor to ceiling glazing was incorporated to provide connectivity to the retail customers navigating the area and pedestrians traversing the adjacent public thoroughfares.

#### **Lighting Design and Locations:**

To provide the best and most efficient lighting design and locations, a photometric study has been developed and included in this submittal. A fully new layout of site lighting will be proposed along with complementary architectural lighting within the building which will enrich the architectural design of the site at night and will also add to the security for the users during night hours.

#### **Sustainability Components:**

The project will contain the following components which would contribute to sustainability practices the Village is encouraging:

- Installation of additional trees/landscaping within development area
- LED lighting
- Future use of solar panels
- Project Sustainability goal LEED Silver certification



The proposed schedule has construction commencing by late Summer – early Fall 2024 (pending regulatory approvals) and an anticipated occupancy date of Winter 2025.

Parties Involved:

<u>Applicant</u>

The Architects Partnership, LTD (TAP)

Architect of Record

**Timothy Meseck** 

The Architects Partnership, LTD (TAP)

**Property Tenant** 

Theodore Foggy

Obo JPMorgan Chase Bank, N.A.

Landscape & Civil Engineer

Matthew Lingam

Kimley-Horn and Associates, INC.

**Application Contact** 

Terron Wright

The Architects Partnership, LTD (TAP)

#### **Zoning Classification:**

The property in question is in a zoning district classified as GB – General Business.

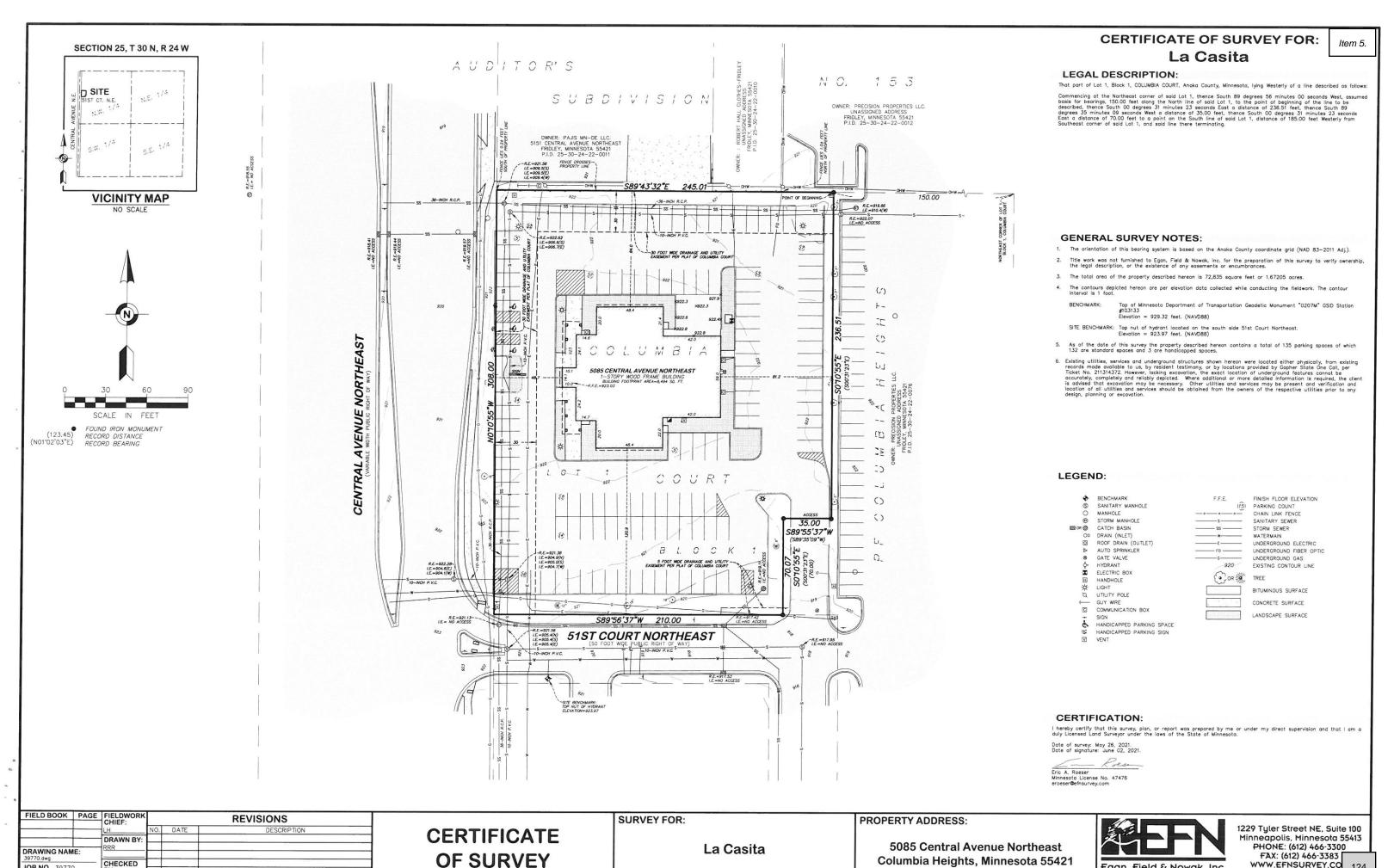
#### **Type of Business:**

The type of business is a retail banking center. The hours of operation will be Monday – Friday 9 AM – 6 PM and Saturday 9 AM – 2 PM. The total number of employees and any one time will be nine. The nine employees will consist of two (2) teller, one (1) lead teller, two (2) bankers, one (1) branch manager, one (1) mortgage loan office, one (1) financial advisor and one (1) business banker.

Timothy R. Meseck

The Architects Partnership, LTD.

Kunfille



JOB NO. 39770

FILE NO.

WWW.EFNSURVEY.CO Egan, Field & Nowak, Inc. COPYRIGHT @ 2021 By EGAN, FIELD & land surveyors since 1872

## **SECTION 25, T 30 N, R 24 W** AUDITOR'S N O. 1 5 3 SITE 51ST CT. N.E. SUBDIVISION OWNER: PRECISION PROPERTIES LLC. UNASSIGNED ADDRESS FRIDLEY, MINNESOTA 55421 P.I.D. 25-30-24-22-0012 OWNER: PAJIS MN-DE LLC. 5151 CENTRAL AVENUE NORTHEAST FRIDLEY, MINNESOTA 55421 P.I.D. 25-30-24-22-0011 -R.F. = 921.56I.E. = 909.5(S)I.E. = 909.4(W)S89°43'32"E 245.01 150.00 **VICINITY MAP** 36-INCH R.C.P. NO SCALE 1.E. = 910.4(W)I.E.=NO\_ACCESS I.E.=906.6(S) I.E.=906.7(E) ---30-FOOT WIDE DRAINAGE AND UTILITY EASEMENT PER PLAT OF PF COLUMBIA HEIGHTS PATIO AREA NORTHEAS C O L U W B *5085 CENTRAL AVENUE NORTHEAST* 1-STORY WOOD FRAME BUILDING BUILDING FOOTPRINT AREA=8,494 SQ. FT. PROPOSED PARCEL 1 SCALE IN FEET HEIGHT=17.0 FEET • FOUND IRON MONUMENT (123.45) RECORD DISTANCE (N01°02'03"E) RECORD BEARING VIII N89°56'37"E 210.00 \_S010'55"E 29.94 35.00 --35.00 S89°55'37"W (S89°35'09"W) PROPOSED PARCEL 2 5 FOOT WIDE DRAINAGE AND— UTILITY EASEMENT PER PLAT OF COLUMBIA COURT I.E.=904.7(W) I.E.=904.6(E) I.E.=904.1(W) I.E.=909.6(E) I.E.=909.5(S) S89°56'37"W 210.00 I.E.=909.6(N) I.E.=912.6(NE) I.E.=912.3(S) I.E.=909.12(SE) 51ST COURT NORTHEAST I.E.=905.4(N) I.E.=905.4(S) I.E.=905.4(E) .I.E.=9159(W) (S) I.E.=908.85(S) I.E.=908.8(W) 10-INCH P.V.C. ELEVATION=923.97 FT. (NAVD88)

## CERTIFICATE OF SURVEY FOR: KIMLEY-HORN AND ASSOCIATES

#### **EXISTING LEGAL DESCRIPTION:**

That part of Lot 1, Block 1, COLUMBIA COURT, Anoka County, Minnesota, lying Westerly of a line described as follows:

Commencing at the Northeast corner of said Lot 1, thence South 89 degrees 56 minutes 00 seconds West, assumed basis for bearings, 150.00 feet along the North line of said Lot 1, to the point of beginning of the line to be described, thence South 00 degrees 31 minutes 23 seconds East a distance of 236.51 feet, thence South 89 degrees 35 minutes 09 seconds West a distance of 35.00 feet, thence South 00 degrees 31 minutes 23 seconds East a distance of 70.00 feet to a point on the South line of said Lot 1, distance of 185.00 feet Westerly from Southeast corner of said Lot 1, and said line there terminating.

#### PROPOSED LEGAL DESCRIPTIONS:

Parcel 1:

That part of Lot 1, Block 1, COLUMBIA COURT, Anoka County, Minnesota, lying Westerly of a line described as follows:

Commencing at the Northeast corner of said Lot 1, thence South 89 degrees 56 minutes 00 seconds West, assumed basis for bearings, 150.00 feet along the North line of said Lot 1, to the point of beginning of the line to be described, thence South 00 degrees 31 minutes 23 seconds East a distance of 236.51 feet, thence South 89 degrees 35 minutes 09 seconds West a distance of 35.00 feet, thence South 00 degrees 31 minutes 23 seconds East a distance of 70.00 feet to a point on the South line of said Lot 1, distance of 185.00 feet Westerly from Southeast corner of said Lot 1, and said line there terminating.

Excepting the west 210 feet of the south 100 feet thereof.

Parcel 2:

The west 210 feet of the south 100 feet of that part of Lot 1, Block 1, COLUMBIA COURT, Anoka County, Minnesota, lying Westerly of a line described as follows

Commencing at the Northeast corner of said Lot 1, thence South 89 degrees 56 minutes 00 seconds West, assumed basis for bearings, 150.00 feet along the North line of said Lot 1, to the point of beginning of the line to be described, thence South 00 degrees 31 minutes 23 seconds East a distance of 236.51 feet, thence South 89 degrees 35 minutes 09 seconds West a distance of 35.00 feet, thence South 00 degrees 31 minutes 23 seconds East a distance of 70.00 feet to a point on the South line of said Lot 1, distance of 185.00 feet Westerly from Southeast corner of said Lot 1, and said line there terminating.

#### **GENERAL SURVEY NOTES:**

- 1. The orientation of this bearing system is based on the Anoka County coordinate grid (NAD 83—2011 Adj.).
- 2. Title work was not furnished to Egan, Field & Nowak, Inc. for the preparation of this survey to verify ownership, the legal description, or the existence of any easements or encumbrances.
- 3. The total area of the property described hereon is 72,834 square feet or 1.6720 acres. The areas for proposed Parcels 1 and 2 are as follows:

 Parcel 1:
 21,000 Square Feet
 0.4821 Acres

 Parcel 2:
 51,834 Square Feet
 1.1899 Acres

4. The contours depicted hereon are per elevation data collected while conducting the fieldwork. The contour

BENCHMARK: Top of Minnesota Department of Transportation Geodetic Monument "0207M" GSID Station

Elevation = 929.32 feet. (NAVD88)

SITE BENCHMARK: Top nut of hydrant located on the south side 51st Court Northeast. Elevation = 923.97 feet. (NAVD88)

- 5. As of the date of this survey the property described hereon contains a total of 135 parking spaces of which 132 are standard spaces and 3 are handicapped spaces.
- 6. Existing utilities, services and underground structures shown hereon were located either physically, from existing records made available to us, by resident testimony, or by locations provided by Gopher State One Call, per Ticket No. 211314372. However, lacking excavation, the exact location of underground features cannot be accurately, completely and reliably depicted. Where additional or more detailed information is required, the client is advised that excavation may be necessary. Other utilities and services may be present and verification and location of all utilities and services should be obtained from the owners of the respective utilities prior to any design, planning or excavation.

### LEGEND:

<b>4</b>	BENCHMARK	F.F.E.	FINISH FLOOR ELEVATION
<b>♥</b> ⑤	SANITARY MANHOLE	( <del>15</del> )	PARKING COUNT
_		(13)	
0	MANHOLE		CHAIN LINK FENCE
ST	STORM MANHOLE	s	SANITARY SEWER
₩ OR Ø	CATCH BASIN	ss	STORM SEWER
OD	DRAIN (INLET)		WATERMAIN
0	ROOF DRAIN (OUTLET)	———Е——	UNDERGROUND ELECTRIC
>	AUTO SPRINKLER	FO	UNDERGROUND FIBER OPTIC
$\otimes$	GATE VALVE	G	UNDERGROUND GAS
<b></b>	HYDRANT	920	EXISTING CONTOUR LINE
$\blacksquare$	ELECTRIC BOX	\(\sigma\) \(\sigma\)\(\sigma\)	
H	HANDHOLE	{ <b>●</b> OR <b>¾</b> .	TREE
*	LIGHT		BITUMINOUS SURFACE
Ď	UTILITY POLE		BITOMINOUS SON AGE
$\leftarrow$	GUY WIRE	4	CONCRETE SURFACE
C	COMMUNICATION BOX		
-	SIGN		LANDSCAPE SURFACE
<u></u>	HANDICAPPED PARKING SPACE		
н̈́С	HANDICAPPED PARKING SIGN		

### CERTIFICATION:

∨ENT

I hereby certify that this survey, plan, or report was prepared by me or under my direct supervision and that I am aduly Licensed Land Surveyor under the laws of the State of Minnesota.

Date of survey: May 26, 2021. Date of signature: February 28, 2024

Christopher A. Terwedo Minnesota License No. 53536 cterwedo@efnsurvey.com

CERTIFICATE OF SURVEY

FIELD BOOK | PAGE | FIELDWORK

**DRAWING NAME:** 

**JOB NO**. 39770

FILE NO.

39770 2024 Lot Split.dwg

**DRAWN BY** 

CHECKED

**REVISIONS** 

DATE

DESCRIPTION

SURVEY FOR:

KIMLEY-HORN AND ASSOCIATES

**PROPERTY ADDRESS:** 

5085 Central Avenue Northeast Columbia Heights, Minnesota 55421



1229 Tyler Street NE, Suite 100
Minneapolis, Minnesota 55413
PHONE: (612) 466-3300
FAX: (612) 466-3383
WWW.EFNSURVEY.COM
COPYRIGHT © 2024 By EGAN, FIELD & NOWAK, INC.

Corporation or Partnership

Item 5.

664049

No delinquent taxes and transfer entered; Certificate of Real Estate Value ( ) filed ( ) not required
Certificate of Real Estate Value No
Charles & Feder
by County Auditor
Deputy
STATE DEED TAX DUE HEREON: \$ 297.00

Date: <u>As of August 30</u>, 19 <u>84</u> (reserved for recording data)

FOR VALUABLE CONSIDERATION, FIRST EDITION, INC. under the laws of \_,a <u>corporation</u> \_, Grantor, hereby conveys and warrants to <u>5085\_BUILDING\_PARTNERSHIP</u> \_, Grantee, a under the laws of \_\_\_\_Ninnesota\_ \_ , real property in partnership\_ \_County, Minnesota, described as follows: That part of Lot 1, Block 1, Columbia Court, according to the recorded plat thereof, lying Westerly of a line described as follows: Commencing at the northeast corner of said Lot 1; thence South 89 degrees 56 minutes 00 seconds West, assumed basis for bearings, 150.00 feet along the north line of said Lot 1, to the point of beginning of the line to be described; thence South O degrees 31 minutes 23 seconds East a distance of 236.51 feet; thence South 89 degrees 35 minutes 09 seconds West a distance of 35,00 feet; thence South 0 degrees 31 minutes 23 seconds East a distance of 70.00 feet to a point on the south line of said Lot 1, distant 185.00 feet westerly from the southeast corner of said Lot 1, and said line there terminating. Together with an easement appurtenant for driveway purposes created and described on Exhibit A attached hereto and incorporated hereth hereto together with all hereditaments and appurtenances belonging thereto, subject to the following exceptions: Subject to a certain mortgage executed by Grantor in favor of Robert G. Ostlund and Donald W. Ostlund, dated March 28, 1984, filed April 4, 1984, as Document No. 639462, to secure an original principal amount of \$233,552.21, which mortgage Grantee hereby assumes and agrees to pay in accordance with its terms, and subject to a certain mortgage executed (see reverse side for further exceptions) FIRST EDITION, INC. 6921100 Frankling

Its <u>President</u> Its

STATE OF MINNESOTA

COUNTY OF HENNEPIN

day of Jane The foregoing was acknowledged before me this. by <u>James Domoracki</u> and President .>and \_\_\_First\_Edition, Inc. corporation under the laws of \_\_\_\_Ninnesota\_ comporation

NOTARIAL STAMP OR SEAL (OR OTHER TITLE OR RANK)

DAVID J. VAN HOUSE STARY PUBLIC - MINNESOTA MENNEPIN COUNTY nission Expires Nov. 14, 1989

THIS INSTRUMENT WAS DRAFTED BY (NAME AND ADDRESS):

GUSTAFSON & ADAMS, P.A. 7400 Metro Boulevard, Suite #411 Edina, Minnesota 55435 (612) 835-7277

SIGNATURE OF PERSON TAKING ACKNOWLEDGMENT


Tax Statements for the real property described in this instrument should be sent to (Include name and address of Grantee):

Grantee: 5085 Building Partnership P.O. Box 24073 Edina, MN 55424

by Grantor in favor of George O. Holm and John W. Holm, dated May 18, 1984, filed May 24, 1984, as Document No. 643778, to secure an original principal amount of \$1,050,000.00, which mortgage Grantee hereby assumes and agrees to pay in accordance with its terms, up to an aggregate principal amount of \$850,000.00, plus accrued interest thereon.

City of Columbia Heights
Date: 1-11-85

By: La Main Plut



#### EXHIBIT A

Grantor does hereby grant to Grantee, and reserves unto itself, a nonexclusive mutual easement appurtenant for driveway purposes, both vehicular and pedestrian, over real property located in Anoka County, Minnesota, and legally described as follows:

The Westerly 35.00 feet of the Southerly 70.00 feet of the following described property:

That part of Lot 1, Block 1, Columbia Court, according to the recorded plat thereof, lying Easterly of a line described as follows:

Commencing at the northeast c rner of said Lot 1; thence 89 degrees 56 minutes 00 seconds West, assumed basis for bearings, 150.00 feet along the north line said Lot 1, to the point of beginning of the line described; thence South 0 degrees 31 minutes distance of 236.51 feet; East thence seconds a South 89 degrees 35 minutes 09 seconds West a distance of 35.00 feet; thence South O degrees 31 minutes 23 seconds East a distance of 70.00 feet to a point on the south line l, distant 185.00 feet westerly said Lot from southeast corner of said Lot 1, and said line there terminating.

STATE OF MINNESDIA, COUNTY OF ANOKA ment was filed in this office for record in the JAN 25 1985 A.D., 19 I hereby certify that the within instru-OFFICE OF COUNTY RECORDER

MM, and was duly recorded 19:10 o'clock on the\_

in book

B

129

7/



#### **DEVELOPMENT STAFF REVIEW FORM**

**PROJECT TITLE:** Chase Bank Minor Subdivision and Site Plan Review (Site under

one acre)

**ADDRESS:** 5085 Central Avenue NE, Columbia Heights, MN 55421

**PROJECT DESCRIPTION:** The Architects Partnership, Ltd. representing Chase Bank are

proposing to subdivide a portion of the La Casita parking lot to build a new retail banking center with an attached ATM drive up

lane.

**PUBLIC MEETING SCHEDULE:** 

EDA: NA

**P/Z:** May 7, 2024

Work Session: NA

City Council: May 13, 2024

**PROJECT MANAGER:** Andrew Boucher

STAFF REVIEW FORM DUE: April 17, 2024

REVIEWER: Daniel O'Brien

#### **RECOMMENDED FOR APPROVAL:**

\_\_\_Yes ✓Yes, with conditions No

#### **COMMENTS/ CONDITIONS:**

Shall ensure that a 20 foot fire lane between La Casita and new structure.

Applicant will require final approval by AHJ for location of Fire Department keybox, fire alarm panel, fire annunciator, and FDC connection.



#### **DEVELOPMENT STAFF REVIEW FORM**

PROJECT TITLE:	Chase Bank Minor	Subdivision and	l Site Plan	Review (S	ite under
----------------	------------------	-----------------	-------------	-----------	-----------

one acre)

**ADDRESS:** 5085 Central Avenue NE, Columbia Heights, MN 55421

**PROJECT DESCRIPTION:** The Architects Partnership, Ltd. representing Chase Bank are

proposing to subdivide a portion of the La Casita parking lot to build a new retail banking center with an attached ATM drive up

lane.

**PUBLIC MEETING SCHEDULE:** 

EDA: NA

**P/Z:** May 7, 2024

Work Session: NA

City Council: May 13, 2024

**PROJECT MANAGER:** Andrew Boucher

STAFF REVIEW FORM DUE: April 17, 2024

REVIEWER: Public Works - Engineering

**RECOMMENDED FOR APPROVAL:** 

\_\_\_Yes
X Yes, with conditions
No

**COMMENTS/ CONDITIONS:** Attached Plan Review.

## CITY OF COLUMBIA HEIGHTS Public Works Department

TO: ANDREW BOUCHER

**CITY PLANNER** 

FROM: SULMAAN KHAN

**CITY ENGINEER** 

DATE: April 17<sup>th</sup>, 2024

SUBJECT: Chase Bank – Minor Subdivision – Site Plan

I have reviewed the <u>site/civil plan</u> submittal packet dated 4/1/2024 and have the following requirements/comments for final approval by PW/Engineering:

#### **General / Plat**

- The City shall require a pre-construction conference prior to any land alteration activities beginning.
- Easements for drainage and utilities are required. Please show a drainage and utility easement over any new drainage way / utility.
- Comments herein are based on the City submittal plans. Final review comments will be based on from revised or final construction plan set.
- All stormwater best management practices (BMP's) shall have designated drainage and utility easements recorded with the Plat or as a separate document at Anoka County.

#### Grading

- The plan sets erosion control plan and SWPPP, meet the City and MWMO requirements.
- Prior to any site disturbance activities, please provide the city with a copy of Site NPDES Construction Permit.
- Perimeter and entrance erosion control measures must be installed and inspected by the Engineering department prior to site grading activities beginning. Coordinate erosion control measures with the Engineering department if building construction is initiated prior to general site grading.
- The bio log shown across the site entrance must be relocated. Traffic impacts to LaCasita must not be impacted. Once a new location is determined the bio log must be functional, any damage to the bio log must be repaired to restore proper function.
- Site access during construction shall be limited to 51<sup>st</sup> Court. Parking and deliveries along Central Ave (T.H. 65) shall be prohibited.
- All slopes greater than 4:1 shall be provided erosion control blanket.
- Catch basin inlet protection, such as Wimco's or equivalent shall be provided on catch basins until restoration is completed. The low point CB's / structures at the BMP's shall also be protected.
- Tree protection must be fully assembled and approved by the City Forester prior to the beginning of demolition activities for all trees that will not be removed during the project. Tree protection must follow standards set forth in the tree protection detail in the landscaping plan, any changes must be approved in advance by the City Forester.

#### **ROW / Utilities / Paving**

- The location of the existing sanitary and water does not extend north beyond 51<sup>st</sup> Court. The location of the new sanitary and water service is not a feasible option.
  - For the water service the City would suggest hooking up to either the 10" watermain at the southwest corner of the property or the 8" watermain in 51st Court.
  - For the sanitary sewer the City would suggest hooking up to either the 10" running north and south on the west side of the property or the 8" running east and west along 51<sup>st</sup> Court. The City of Columbia Heights does not allow services to be tied into a manhole so the manhole in the southwest corner of the property is not an option for the sanitary service.
- All utilities and storm water features serving the Development shall be privately owned and maintained. All utilities shall meet the City of Columbia Heights specifications for materials and installation.
- Site/Civil work shall be inspected by the City Engineering Department (connection to existing utility system). **24-hour advance notice of an inspection is required.**
- Please provide material type for 2" water service. The City of Columbia Heights does not allow PVC as a material type in the ROW water main must be DIP.
- Is a 6" fire suppression required? Where will this be?
- All stormwater best management practices (BMP's) shall have designated drainage and utility easements recorded with the Plat or as a separate document at Anoka County.
- Utility disconnects must be made at the main and inspected by the utility department.
- Location of tree installations (landscape plan) and utility locations should be coordinated to maintain 10' separation from all utilities.
- Provide a set of as-built drawings meeting City requirements at the completion of site/civil construction in both hardcopy and electronic format.
- Is the parking stall with the concrete wheel stop an adequate length? Will cars impede the drive lane? Would a sign for compact cars only be warranted?
- Only 13 parking spaces were counted, if 9 employees will be at the site that leaves 4 public parking spaces. Is the acceptable / enough?

Please provide one full size and one 11x17 set of <u>Revised Plans</u> to the Engineering department for final approval. If you have any questions or need further information, please contact me at (763) 706-3705.

C: Lauren Letsche, Storm Water Specialist Liam Genter, City Forester

133





## -Public Notice Ad Proof-

This is the proof of your ad scheduled to run on the dates indicated below. Please proof read carefully. If changes are needed, please contact us prior to deadline at Cambridge (763) 691-6000 or email at publicnotice@apgecm.com

Date: 04/12/24

Account #: 414681

Customer: CITY OF COLUMBIA HEIGHTS

Address: 3989 CENTRAL AVE NE

COLUMBIA HEIGHTS

Telephone: (763) 767-6580

Fax: (763) 706-3637

Ad ID: 1388218

Copy Line: May 7 PH Minor Subdivision

PO Number:

Start: 04/19/24 Stop: 04/19/2024 Total Cost: \$63.25 # of Lines: 46 Total Depth: 5.139 # of Inserts: 1

Ad Class: 150

Phone # (763) 691-6000

Email: publicnotice@apgecm.com

Rep No: CA700

Publications:

BSLP Col Hght Frid Life

2021 001118.111

Contract-Gross

#### CITY OF COLUMBIA HEIGHTS PLANNING COMMISSION

### NOTICE OF PUBLIC HEARING

Notice is hereby given that the Planning Commission of the City of Columbia Heights will conduct a public hearing in the City Council Chambers of City Hall at 3989 Central Avenue NE on Tuesday, May 7, 2024, at 6:00 p.m. The order of business is as follows:

A request for a Minor Subdivision and Site Plan Review for The Architects Partnership, LTD on behalf of Chase Bank to subdivide a portion of the parking lot of 5085 Central Avenue NE (La Casita) and create a separate lot for a new construction Chase Bank facility with a drive-thru ATM, per Code Section 9.110 Commercial Districts (E). Section 9.104 (K) and (N) of the Zoning Ordinance requires the Planning Commission to hold a public hearing to review the Minor Subdivision and Site Plan Review and make findings before submitting a recommendation to the City Council.

Notice is hereby given that all persons having an interest will be given an opportunity to be heard. For questions, contact Andrew Boucher, City Planner, at (763) 706-3673.

Published in The Life April 19, 2024 1388218

Item 5.



#### City of Columbia Heights | Community Development Department

3989 Central Avenue NE, Columbia Heights, MN 55421 • Ph: 763-706-3670 • Fax: 763-706-3671 • www.columbiaheightsmn.gov

### **NOTICE OF PUBLIC HEARING**

Date of Hearing: May 7, 2024

Subject: Public Hearing Notice – Minor Subdivision and Site Plan Review for The Architects

Partnership, LTD representing Chase Bank

Subject Property: 5085 Central Avenue NE

Columbia Heights, MN 55421

Dear Resident/Affected Property Owner:

The City of Columbia Heights has received an application for a Minor Subdivision and Site Plan Review from The Architects Partnership, LTD representing Chase Bank to subdivide a portion of the parking lot of 5085 Central Avenue NE and create a separate lot for a new construction Chase Bank facility with a drive-thru ATM, per Code Section 9.110 Commercial District (E) General Business. Section 9.104 (K & N) of the Zoning Ordinance requires the Planning Commission to hold a public hearing to approve the Minor Subdivision and Site Plan Review.

You are receiving this notice because the property that you own (Affected Property), and/or reside in, is located within 350 feet of the Subject Property. The Planning Commission of the City of Columbia Heights will hold a Public Hearing on this matter on <u>Tuesday</u>, <u>May 7, 2024 at 6:00 p.m.</u> in the City Council Chambers of Columbia Heights City Hall, located at 3989 Central Avenue NE. A map of the Subject Property is attached. A full copy of the application is on file at City Hall and is available for review upon request.

You are welcomed and encouraged to participate in the Public Hearing for this matter by attending the May 7, 2024 Planning Commission meeting. If you cannot attend the meeting, but would like to provide input, you can submit correspondence via email to <a href="mailto:aboucher@columbiaheightsmn.gov">aboucher@columbiaheightsmn.gov</a> or by mail at:

City of Columbia Heights Attn: Community Development 590 40<sup>th</sup> Ave NE Columbia Heights, MN 55421

You can participate in the meeting live and online by using Microsoft Teams at the login link below or call-in:

#### Join Microsoft Teams Meeting Online

Meeting ID: 252 58 988 371

Passcode: ugquG3

#### **Dial-in for Microsoft Teams Meeting**

+1-312-626-6799

If you have any questions about this proposal, please do not hesitate to contact the City of Columbia Heights Community Development Division at (763) 706-3673.

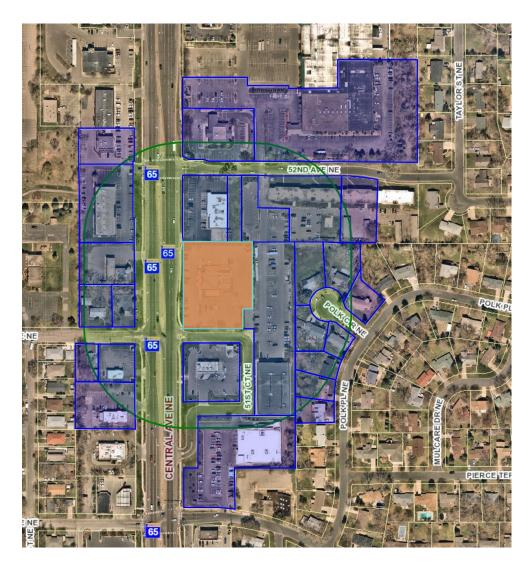
Sincerely,

Andrew Boucher Community Development Planner, City of Columbia Heights

\*\* Landowners (Commercial and Residential): If you do not reside on the Affected Property, located 350 feet from the Subject Property, it is your responsibility to share this notice with your tenants. This notice should be posted in a public place on your property or mailed directly to the tenants residing or leasing space on the Affected Property.

#### -SUBJECT PROPERTY LOCATION-

(Highlighted in orange)





## COLUMBIA -HEIGHTSREDISCOVER THE HEIGHTS

#### **PLANNING COMMISSION**

AGENDA SECTION	PUBLIC HEARINGS
MEETING DATE	MAY 7, 2024

ITEM: | Site Plan Review for 5085 Central Avenue NE

**DEPARTMENT:** Community Development BY/DATE: Andrew Boucher, City Planner

**CASE NUMBER:** 2024-0508

**APPLICANT:** Terron Wright of the Architects Partnership, LTD on behalf of Chase Bank

**DEVELOPMENT:** Site Plan Review of a newly platted parcel from a portion of the parking lot of La Casita

(5085 Central Avenue NE) to create a separate lot and establish a new construction

Chase Bank with a drive-thru ATM.

**LOCATION:** 5085 Central Avenue NE

**REQUEST:** Site Plan Review (contingent upon successful application of a Minor Subdivision)

**PREPARED BY:** Andrew Boucher, City Planner

#### **INTRODUCTION:**

The Architects Partnership, LTD on behalf of Chase Bank and La Casita has requested approval of a Site Plan Review proposing to establish a new 3,365 square foot banking facility with a drive-thru ATM located at the newly created parcel from a portion of 5085 Central Avenue NE (between 51<sup>st</sup> Ave/CT NE and Central Avenue NE). The Site Plan Review will be contingent upon the successful application of a Minor Subdivision as a condition of approval since the subdivision will have to be approved by the City Council apart from the Site Plan Review, which only requires Planning Commission approval.

The applicant is proposing to subdivide the existing 1.67 acre parcel and remove 52 of the 135 parking spaces on-site to create two separate lots, the La Casita parcel would be 1.18 acres and the Chase Bank parcel (5075 Central Avenue) would be 0.48 acres. The subject site is located at the northern end of the municipal boundary along Central Avenue and the surrounding adjacent properties are all zoned for Commercial use through the General Business District; further to the south, east, and west of those commercial properties are pockets of multi-family, duplexes, and single-family residential zoning adjacent to Central Avenue.

The subject site is zoned, General Business District, and the use as a financial institution with a drive-thru ATM is permitted use in the district subject to Specific Development Standards 9.107 (18) for a drive-up facility. The proposed site plan demonstrates compliance with those standards as it is accessory to the financial institution use and served by a major collected or higher functional classification of roadway.

The proposed subdivision and site plan would reduce the required parking for the restaurant to 83 parking spaces which is below the minimum requirements of 91 parking spaces for the restaurant, a deficit of 8 spaces. A total of 20 parking spaces are required for the financial institution, one (1) per 300 gross floor area and up to nine (9) employees at any one time; the applicant is proposing 14 parking spaces creating a combined deficit of 14 spaces. A shared parking agreement is a necessary condition of approval subject to approval by the City Attorney and filed with the Anoka County Recorder's Office within 60 days after approval



of the shared parking use to ensure that both uses have compliant parking. As conditioned, the proposed minor subdivision and site plan shall accommodate vehicle access and stacking, performance standards, and subdivision regulations in accordance with City Code.

#### **COMPREHENSIVE PLAN**

The City's 2040 Comprehensive Plan guides the subject site, as well as properties to the north, south, east and west for "commercial land use" with "medium density and low density residential" further to the south and east of the commercial parcels. The Plan describes the "commercial" designation as follows:

The Commercial land use designation is primarily located along major transportation corridors and includes a variety of retail uses, services, and office uses.

The subject site also lies within "Opportunity Area #2B" of the Comprehensive Plan which overlays the segment of the Central Avenue from 37<sup>th</sup> Avenue NE to the Fridley Border, specifically between Central Avenue NE and 49<sup>th</sup> Avenue NE. In this regard, the Plan identifies the area as having development potential for future commercial use. Some of the guiding principles for redevelopment include commercial uses with appropriate parking and pedestrian accesses to Central Avenue and emphasizing on businesses that provide goods or services that appeal to the community at large as well as the adjacent neighborhoods. This area is described as having an emphasis on providing sidewalks, four season landscaping, and lighting.

#### SITE PLAN REVIEW

#### 1. Access

Access to the site is proposed from the southeast via 51<sup>st</sup> Court NE, a 50-foot wide public right of way, and a 27.3 foot existing driveway with directional marking proposed splitting a 24 foot drive aisle between the properties and marking the eastern egress as Do Not Enter for one-way traffic. There is a recorded nonexclusive mutual easement appurtenant, no. 664049.0 for driveway purposes, both vehicular and pedestrian, over the property that will provide access to both parcels from 51<sup>st</sup> Court NE. As a condition of approval, a cross access easement for vehicular movement is required to be filed and recorded to provide access perpetually for all current and future owners.

As shown on the submitted site plan, a row of 90-degree off-street parking stalls are located in the western corner of the site, along Central Avenue NE. In this regard, access to such row of parking is provided via a 24 foot divided aisle between the La Casita and Chase Bank structures, with the remaining spots located on the eastern side of the property.

#### 2. Off-Street Parking

<u>Supply Requirements.</u> The submitted site plan illustrates a total of 14 off-street parking stalls. The Zoning Ordinance requires 1 space per 300 sq. ft., gross floor area plus 6 stacking spaces for the one drive-through lane. The Zoning Ordinance also specifies that that employee parking is only required when the parking requirements are based on employee counts, as such, the parking requirements for financial institutions are determined by gross floor area/stacking spaces and not employee counts.

		Stalls	
Restaurant (8,494 sq. ft.)	30% of building capacity	91	83 (-8)
Financial Institution with a drive-through ATM (3,365 sq. ft.)	1 space per 300 gross square feet; plus six (6) stacking spaces	11	14 (+3)
Total		102 spaces	97 spaces (-5)

The proposed subdivision and site plan would reduce the amount of required parking for the restaurant to 83 parking spaces which is below the minimum requirements of 91 parking spaces for the restaurant, a deficit of eight (8) spaces. A total of 11 parking spaces are required for the financial institution, one (1) per 300 gross floor area; the applicant is proposing 14 parking spaces, a surplus of three (3) spaces creating a combined deficit of 5 spaces. Appropriately, two off-street parking spaces on the site has been designated as a disability stall (in accordance with the American Disability Act).

A shared parking agreement and transportation management plan are necessary conditions of approval and shall be subject to approval by the City Attorney and filed with the Anoka County Recorder's Office within 60 days after approval of the shared parking use to ensure that both uses have compliant parking. As conditioned, the proposed minor subdivision and site plan shall accommodate vehicle access and stacking, performance standards, and subdivision regulations in accordance with City Code.

<u>Dimensional Requirements.</u> The proposed off-street parking stalls meet the minimum dimensional requirements of the Ordinance (9 feet in width and 20 feet in depth, 18 feet for stalls which abut curbs) and the provided 24 foot-wide drive aisle is the minimum width required by the Ordinance.

Building and Parking Area Setbacks. Within GB zoning districts, the following parking area setbacks are imposed:

Parking Setbacks:				Building Setbacks:			
Front:	Corner	Rear:	Side:	Front:	Corner	Rear:	Side:
15 feet	Side:	5 feet	5 feet	15 feet	Side:	20 feet	0 feet
	15 feet				15 feet		

The proposed minor subdivision and site plan configuration would result in the following setbacks for La Casita and Chase Bank, respectively:

La Casita Parking Setbacks:				La Casita Building Setbacks:			
Front:	Front: Corner Rear: Side:				Corner	Rear:	Side:
15 feet	Side:	5 feet	5 feet	48.7 feet	Side:	81.2 feet	84 feet and
	N/A				N/A		9 feet

15 feet	Side: N/A	5 feet	5 feet	48.7 feet	Side: N/A	81.2 feet	84 feet and 9 feet	1

Chase Bank Parking Setbacks:



Front:	Corner	Rear:	Side:	Front:	Corner	Rear:	Side:
18 feet	Side:	5 feet	15 feet	42 feet	Side:	35 feet	15 feet
	15 feet				15 feet		

Both parcels will have building and parking lot setbacks that conform with 9.110 Commercial Districts (C) Lot dimension, height, and bulk requirements. The lot area, setback, height and lot coverage proposed satisfy these requirements.

#### 3. Business Hours

It is understood that the financial institution is proposing traditional business hours of operation, Monday through Friday from  $9 \, \text{AM} - 6 \, \text{PM}$  and Saturday from  $9 \, \text{AM} - 2 \, \text{PM}$ , with a 24 hour drive-thru ATM. The operating hours are anticipated to have peak demands occurring opposite the peak demands of the restaurant.

#### 4. Trash

A trash enclosure is shown on the site plan on the eastern side of the property alongside a portion of the parking lot and in the architectural renderings as being 6 feet, 6 inches from the slab and surrounded by at least three sides with screening walls that are similar to the construction material used on the banking facility. The open side of the enclosure shall not face any public street or the front yard of any adjacent property.

#### 5. Signage

The applicant has not submitted drawings for on-site signage. Signs are required to have a building permit and are subject to review for compliance by City Staff. As a condition of approval, all signage shall be reviewed by the City for approval.

#### 6. Fire Access

The fire lane shall be marked with yellow curb paint and signage that states "No Parking – Fire Lane". As a condition of approval, this will be required to remain.

#### 7. Pedestrian and Bicycle Access

The site has existing pedestrian access along the western side of the property in alignment with Central Ave, the applicant is proposing sidewalk from the edge of the right-of-way connection as well as crosswalk areas across the parking lot to connect the parking area to the building and the City's sidewalk system so pedestrians may access the site. It does not appear that the site provides access or parking of bicycles. The 2040 Comprehensive Plan land use goals state that sites should have pedestrian and bicycle access. Pedestrian access is satisfied, but the site should incorporate a bicycle parking area to satisfy this goal. Staff is recommending that a bicycle rack capable of accommodating four bicycles be a condition of approval.

#### 8. Exterior Lighting

The applicant has provided a lighting plan and specifications for the proposed lighting fixtures satisfying the requirements of 9.106 General Development Standards (K) and addresses potential security concerns from Public Safety.

#### 9. Loading Area

The applicant is not proposing any discernable loading areas and the code requirements for off-street loading spaces apply to non-residential uses receiving or distributing materials or merchandise by trucks or sin 140

vehicles and has a gross floor area of 5,000 sq. ft. or more are not applicable to this proposal, the loading area requirements are satisfied per 9.106 General Development Standards (L) (12).

#### 10. Landscaping and Screening

The landscaping and screening requirements described in 9.106 General Development Standards (M) includes submission of a landscaping plan showing location, size, quantity, and species of all existing and proposed plant materials subject to design standards and considerations reviewed by the Urban Forester. The applicant is proposing maintaining the two trees along 51st Court NE and two along Central, adding the required two trees along 51st Court NE, and adding landscaping in a five-foot-wide strip along the street and sidewalk as well as providing landscaping along the parking lot and frontage containing native bee lawn seed and low maintenance turf seed. The combination of items described above meets the requirements of 9.106 General Development Standards (M). All rooftop or mechanical equipment shall be screened in a manner that minimizes the visual impact on adjacent properties and from public streets as a condition of approval.

#### 11. Building Design

The proposed site is considered part of the Highway District in the City Design Guidelines and is subject to the standards and requirements of that design district. The proposed site plan demonstrates compliance with the design objectives of the Highway District, the building is set back from the street behind a parking lot and along a frontage road. The architectural renderings and site plan, as conditioned, show compliance with building configuration, façade and roof treatments, window and door openings, building equipment, drive-through facilities, landscaping and parking meet the design guidelines. Any proposed signage will be subject to the design standards as a condition of approval.

#### 12. Sustainability

The applicant narrative details several project components that they state will contribute to sustainability practices including tree preservation and using native seed plantings, LED lighting, future use of solar panels, and LEED Silver certification as well as a reduction of overall impervious surface area by approximately 2,000 sq. ft.

#### 13. Neighborhood Notification

As required, neighborhood notification of the minor subdivision and site plan review applications have been provided to property owners within 350 feet of the subject property.

At the time of this report, City Staff has received no comments.

#### 14. Staff Review

The Public Works Department, Police Department, and Fire Department have been provided copies of the application materials. The Police Department was satisfied with the proposed site plan and had no concerns. The Fire Department had a few comments regarding the fire lane, keybox, and other fire related items that are conditions of approval.

In review of the application materials, Public Works/Engineering provided their department's requirements and comments on the proposed plat and site plan in a memo dated April 17, 2024. General comments and plat requirements include:

- 1. Scheduling a pre-construction conference prior to any land alteration activities beginning;
- 2. Showing proposed drainage and utility easements over any new drainage way/utility;
- 3. All stormwater best management practices (BMPs) shall have designated drainage and utility easem € 141

recorded with the Plat or as a separate document at Anoka County.

Public Works and Engineering reviewed the erosion control plan and SWPPP as part of the submitted plan sets and had additional comments and requirements that are included in the attached memo, dated April 17, 2024 and added as conditions of approval for both the minor subdivision and site plan review.

These recommendations have been included in the minor subdivision and site plan approval language as conditions of approval.

#### **FINDINGS OF FACT**

Section 9.104 (N) of the Zoning Ordinance outlines certain findings of fact that must be met in order for the City to approve a site plan review. The findings are as follows:

(a) The site plan conforms to all applicable requirements of this article.

Upon approval of both the Minor Subdivision and Site Plan Review, as conditioned, the proposed site plan will conform to all applicable requirements of the General Business (GB) District as well as City Code 9.106 General Development Standards.

(b) The site plan is consistent with the applicable provisions of the City's comprehensive plan.

The use and site plan is consistent with the applicable provisions of the City's comprehensive plan.

(c) The site plan is consistent with any applicable area plan.

With conditions imposed to ensure compatibility, the site plan will be consistent with the applicable Design Guidelines of the Highway District.

(d) The site plan minimizes any adverse impacts on property in the immediate vicinity and the public right-of-way.

As conditioned, the site plan minimizes any adverse impacts on property in the immediate vicinity and the public right-of-way.

#### RECOMMENDATION

Staff recommends the following to the Planning Commission:

- A. Approval of the Site Plan Review for property located at 5085 Central Avenue (PID: 25-30-24-22-0065) subject to the following conditions:
- 1. The Site Plan Review is contingent upon approval of the Minor Subdivision per Resolution No. 2024-036.

- 2. The building and site plans adhere to the building and site plans dated April 1, 2024 as conditioned.
- 3. The applicant shall adhere to the requirements and comments provided by the City Public Works and Engineering Departments in a memo dated April 17, 2024. The applicant is responsible for filing and recording any proposed easements with Anoka County Recorder's Office.
- 4. A cross access easement for vehicular movement is required to be filed and recorded with Anoka County Recorder's Office to provide access perpetually for all current and future owners.
- 5. A shared parking agreement and transportation management plan are necessary conditions of approval and shall be subject to approval by the City Attorney and filed with the Anoka County Recorder's Office within 60 days after approval of the shared parking use to ensure that both uses have compliant parking.
- 6. The applicant is required to maintain a 20 foot fire lane and shall be stripped with "No Parking Fire Lane".
- 7. All rooftop or mechanical equipment shall be screened in a manner that minimizes the visual impact on adjacent properties and from public streets as a condition of approval.
- 8. The building and site shall be meet all requirements found in the Fire Code and the Building Code.
- 9. All new site signage shall require sign permits.
- 10. The open side of the enclosure shall not face any public street or the front yard of any adjacent property.
- 11. Provide a bicycle rack capable of accommodating four bicycles.
- 12. The applicant is required to receive final approval by the Fire Department or Authority Having Jurisdiction for the location of the keybox, fire alarm panel, fire annunciator, and FDC connection.
- 13. All required state and local codes, permits, licenses, and inspections will be met and in full compliance.

#### **RECOMMENDED MOTION(S):**

**MOTION:** Move to waive the reading of draft Resolution No. 2024-037, a Site Plan Review for 5075 Central Avenue NE, there being ample copies available to the public.

**MOTION:** Move to recommend the Planning Commission approve draft Resolution No. 2024-037, a Site Plan Review for 5075 Central Avenue NE, as presented and subject to the conditions of approval listed in the draft resolution.

#### ATTACHMENT(S):

Draft Resolution No. 2024-037
Site Plan Review Application
Applicant Narrative
Existing Conditions
Proposed Lot Split
Civil Plans
Recorded Document No. 664049 – Driveway access
Architectural Elevations
Floor Plan
Public Notice to Newspaper
Public Notice to Neighbors

#### **RESOLUTION NO. 2024-037**

A resolution of the Planning Commission for the City of Columbia Heights, Minnesota, recommending approval of a Site Plan Review for property located at 5075 Central Avenue NE in the City of Columbia Heights, MN;

**Whereas,** a proposal (Planning Case # 2024-0508) has been submitted by Terron Wright of the Architects Partnership, LTD on behalf of Chase Bank and La Casita as the property owner to the Planning Commission requesting approval of a Site Plan Review at the following location:

ADDRESS: 5075 Central Avenue NE

### LEGAL DESCRIPTION:

(5075 Central Avenue - Chase Bank Parcel)

The west 210 feet of the south 100 feet of that part of Lot 1, Block 1, COLUMBIA COURT, Anoka County, Minnesota, lying Westerly of a line described as follows.

Commencing at the Northeast corner of said Lot 1, thence South 89 degrees 56 minutes 00 seconds West, assumed basis for bearings, 150.00 feet along the North line of said Lot 1, to the point of beginning of the line to be described, thence South 00 degrees 31 minutes 23 seconds East a distance of 236.51 feet, thence South 89 degrees 35 minutes 09 seconds West a distance of 35.00 feet, thence South 00 degrees 31 minutes 23 seconds East a distance of 80.00 feet to a point on the South line of said Lot 1, distance of 185.00 feet Westerly from Southeast corner of said Lot 1, and said line there terminating.

### THE APPLICANT SEEKS THE FOLLOWING:

1. Approval of a Site Plan Review for a new construction financial institution with a drive-through ATM on a 0.48 acre parcel in accordance with City Code Section 9.104 (N).

Whereas, the Planning Commission held a public hearing as required by the City Zoning Code on May 7, 2024;

Whereas, the Planning Commission has considered the advice and recommendations of the Planning Commission regarding the effect of the proposed site plan upon the health, safety, and welfare of the community and its Comprehensive Plan, as well as any concern related to traffic, property values, light, air, danger of fire, and risk to public safety, in the surrounding area;

**Now, therefore,** in accordance with the foregoing, and all ordinances and regulations of the City of Columbia Heights, the City of Columbia Heights Planning Commission makes the following:

#### FINDINGS OF FACT

- 1. The site plan conforms to all applicable requirements of this article.
- 2. The site plan is consistent with the applicable provisions of the City's comprehensive plan.
- 3. The site plan is consistent with any applicable area plan.
- 4. The site plan minimizes any adverse impacts on property in the immediate vicinity and the public right-of-way.

#### **CONDITIONS**

- 1. The Site Plan Review is contingent upon approval of the Minor Subdivision per Resolution No. 2024-036.
- 2. The building and site plans adhere to the building and site plans dated April 1, 2024 as conditioned.
- 3. The applicant shall adhere to the requirements and comments provided by the City Public Works and Engineering Departments in a memo dated April 17, 2024. The applicant is responsible for filing and recording any proposed easements with Anoka County Recorder's Office.
- 4. A cross access easement for vehicular movement is required to be filed and recorded with Anoka County Recorder's Office to provide access perpetually for all current and future owners.
- 5. A shared parking agreement and transportation management plan are necessary conditions of approval and shall be subject to approval by the City Attorney and filed with the Anoka County Recorder's Office within 60 days after approval of the shared parking use to ensure that both uses have compliant parking.
- 6. The applicant is required to maintain a 20 foot fire lane and shall be stripped with "No Parking Fire Lane".
- 7. All rooftop or mechanical equipment shall be screened in a manner that minimizes the visual impact on adjacent properties and from public streets as a condition of approval.
- 8. The building and site shall be meet all requirements found in the Fire Code and the Building Code.
- 9. All new site signage shall require sign permits.

- 10. The open side of the enclosure shall not face any public street or the front yard of any adjacent property.
- 11. Provide a bicycle rack capable of accommodating four bicycles.
- 12. The applicant is required to receive final approval by the Fire Department or Authority Having Jurisdiction for the location of the keybox, fire alarm panel, fire annunciator, and FDC connection.
- 13. All required state and local codes, permits, licenses, and inspections will be met and in full compliance.

Passed this 7 <sup>th</sup> day of May, 2024	
Offered by: Seconded by: Roll Call:	
Attest:	Clara Wolfe, Chair
Andrew Boucher, City Planner	_



Community Development Department 590 40<sup>th</sup> Ave. NE, Columbia Heights, MN 55421

# SITE PLAN APPLICATION (UNDER 1 ACRE) ORDINANCE NO. 9.104 (N)

This application is subject to review and acceptance by the City. Applications will be processed only if all required items are submitted.

PROPERTY INFORMATION				
Proposed name of development: Chase Bank - Columbia Heights				
Project Address/Location: 5085 Central Ave NE	E (Parent Pa	rcel)		
Legal Description of property involved: See	attached			
Present use of property Restaurant use which	h is to rema	in		
Proposed use of property a subdivision plat is	s being requ	ested for the pi	roposed Chase E	Bank leasehold area
PROPERTY OWNER (As it appears on prope	erty title):			
Name: SAH Partnerhip				
Mailing Address:4737 CR 101, Suite	343			
City:Minnetonka				
Daytime Phone: 612-385-3797	C	Cell Phone: _6	12-385-3797	
E-mail Address:				
chadanvary@outlook.com				<del>_</del>
Signature/Date: / // \sqrt{4/3/24}				
APPLICANT:				
Company Name (please print): The Archit	ects Partn	ership, LTD.		
Contact Person (please print): Terron Wright				
Mailing Address: 200 S Michigan Ave.				
City: Chicago  Daytime Phone: 561-628-9845	State: <u> L</u>		Zip: <u>60604</u>	<del></del>
Daytime Phone: <u>561-628-9845</u>	Cell I	Phone:		
Email Address: wright@tapchicago.com				
Signature/Date: 03/26/2024				
Disclaimer: Information submitted, includ	ing contact	information	shall be made	available to the public, unless
otherwise noted.				

# COLUMBIA ( HEIGHTS

REASON FOR REQUEST (please attach a written narrative describing your proposal, the intended use of the property and justification for your request.)

FOR OFFICE USE ONLY		
CASE NO:		
APPLICATION REC'D RV	<b>ΠΔΤΕ ΔΡΡΙ Ι</b> CΔΤΙΩΝ <b>RFC'</b> D∙	
All Lication NEC D D1.		
\$500 APPLICATION FEE REC'D:	RECEIPT NUMBER:	
·		
APPLICATION REC'D BY:\$500 APPLICATION FEE REC'D:	DATE APPLICATION REC'D: RECEIPT NUMBER:	



Aaron Chirpich Community Development Director City of Columbia Heights 3989 Central Ave. NE Columbia Heights, MN

April 01, 2024

Re: Project narrative for the property NEC Central Ave. and 51st Ave.

Dear Mr. Chirpich,

This letter is to detail our application for Site plan Review and Minor subdivision to build a new single-story +/- 3,384 SF freestanding retail banking center with an attached ATM drive up lane.

The proposed Chase Bank building, DU ATM lane and associated parking lot will be located at the northeast corner of Central Avenue and 51<sup>st</sup> Avenue. The new parking and landscaping will be implemented to improve the aesthetics of the area. The proposed bank intends to complement the architecture of the area to boost commercial activity within the Village. Secondly, the aim of this branch is to bring more job opportunities to the area to contribute to the economic growth of the community.

As previously mentioned, the design intent of the proposed Chase Bank is to complement the surrounding architecture of the area. The proposed Banking Center is comprised of cultured stone (hewn stone color), fiber cement panels in color "Ash" and "Bark", ACM in "DG Silver", along with a black anodized storefront system, and clear glassing. All the exterior cladding options are modern finishes and are long lasting cladding materials that will mesh well with the development growth of the area. Additionally, the proposed floor to ceiling glazing was incorporated to provide connectivity to the retail customers navigating the area and pedestrians traversing the adjacent public thoroughfares.

#### **Lighting Design and Locations:**

To provide the best and most efficient lighting design and locations, a photometric study has been developed and included in this submittal. A fully new layout of site lighting will be proposed along with complementary architectural lighting within the building which will enrich the architectural design of the site at night and will also add to the security for the users during night hours.

#### **Sustainability Components:**

The project will contain the following components which would contribute to sustainability practices the Village is encouraging:

- Installation of additional trees/landscaping within development area
- LED lighting
- Future use of solar panels
- Project Sustainability goal LEED Silver certification



The proposed schedule has construction commencing by late Summer – early Fall 2024 (pending regulatory approvals) and an anticipated occupancy date of Winter 2025.

Parties Involved:

<u>Applicant</u>

The Architects Partnership, LTD (TAP)

Architect of Record

**Timothy Meseck** 

The Architects Partnership, LTD (TAP)

**Property Tenant** 

Theodore Foggy

Obo JPMorgan Chase Bank, N.A.

Landscape & Civil Engineer

Matthew Lingam

Kimley-Horn and Associates, INC.

**Application Contact** 

Terron Wright

The Architects Partnership, LTD (TAP)

#### **Zoning Classification:**

The property in question is in a zoning district classified as GB – General Business.

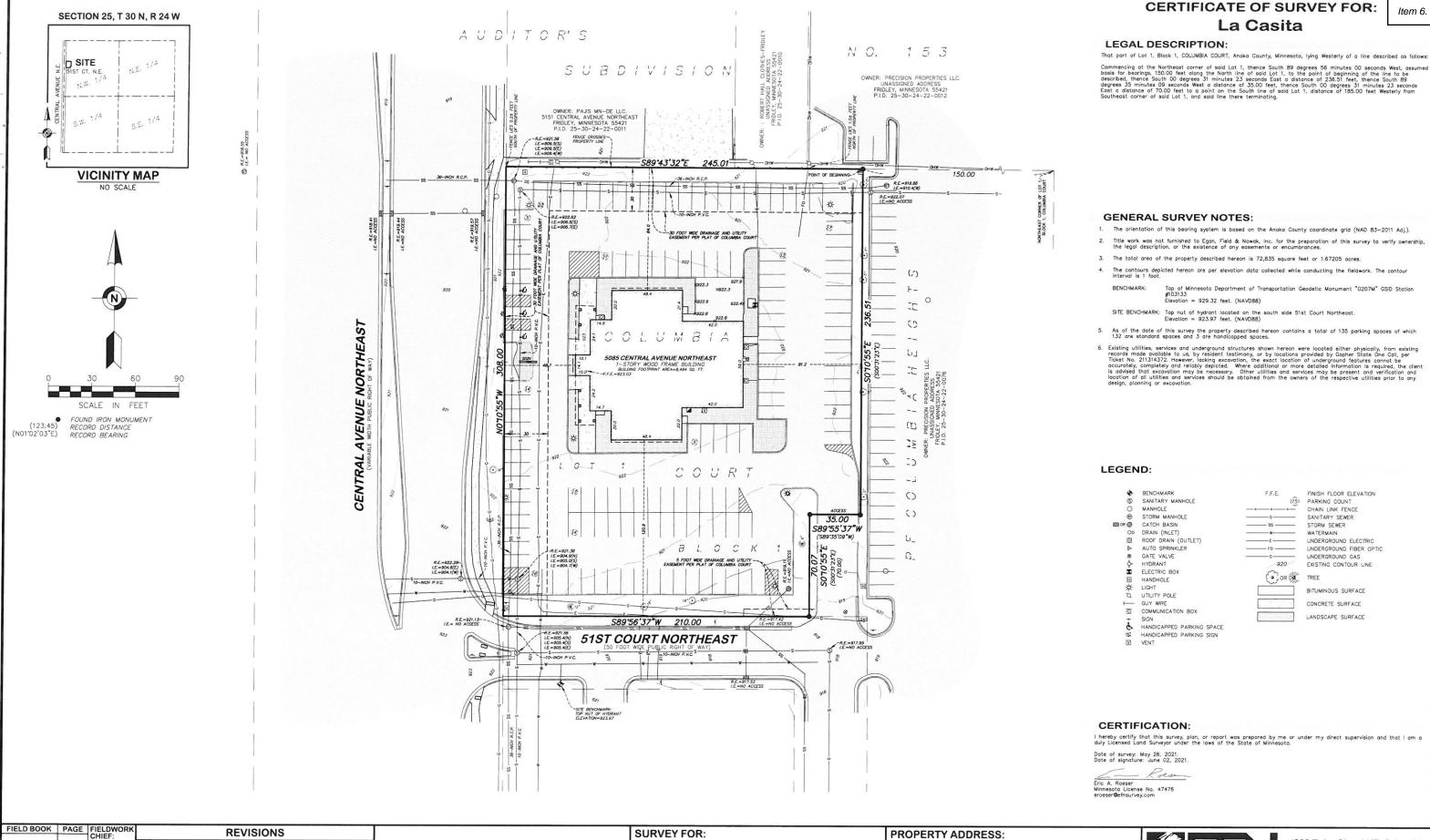
#### **Type of Business:**

The type of business is a retail banking center. The hours of operation will be Monday – Friday 9 AM – 6 PM and Saturday 9 AM – 2 PM. The total number of employees and any one time will be nine. The nine employees will consist of two (2) teller, one (1) lead teller, two (2) bankers, one (1) branch manager, one (1) mortgage loan office, one (1) financial advisor and one (1) business banker.

Timothy R. Meseck

The Architects Partnership, LTD.

Kunfille



DATE DRAWN BY DRAWING NAME: CHECKED JOB NO. 39770 FILE NO.

**CERTIFICATE OF SURVEY** 

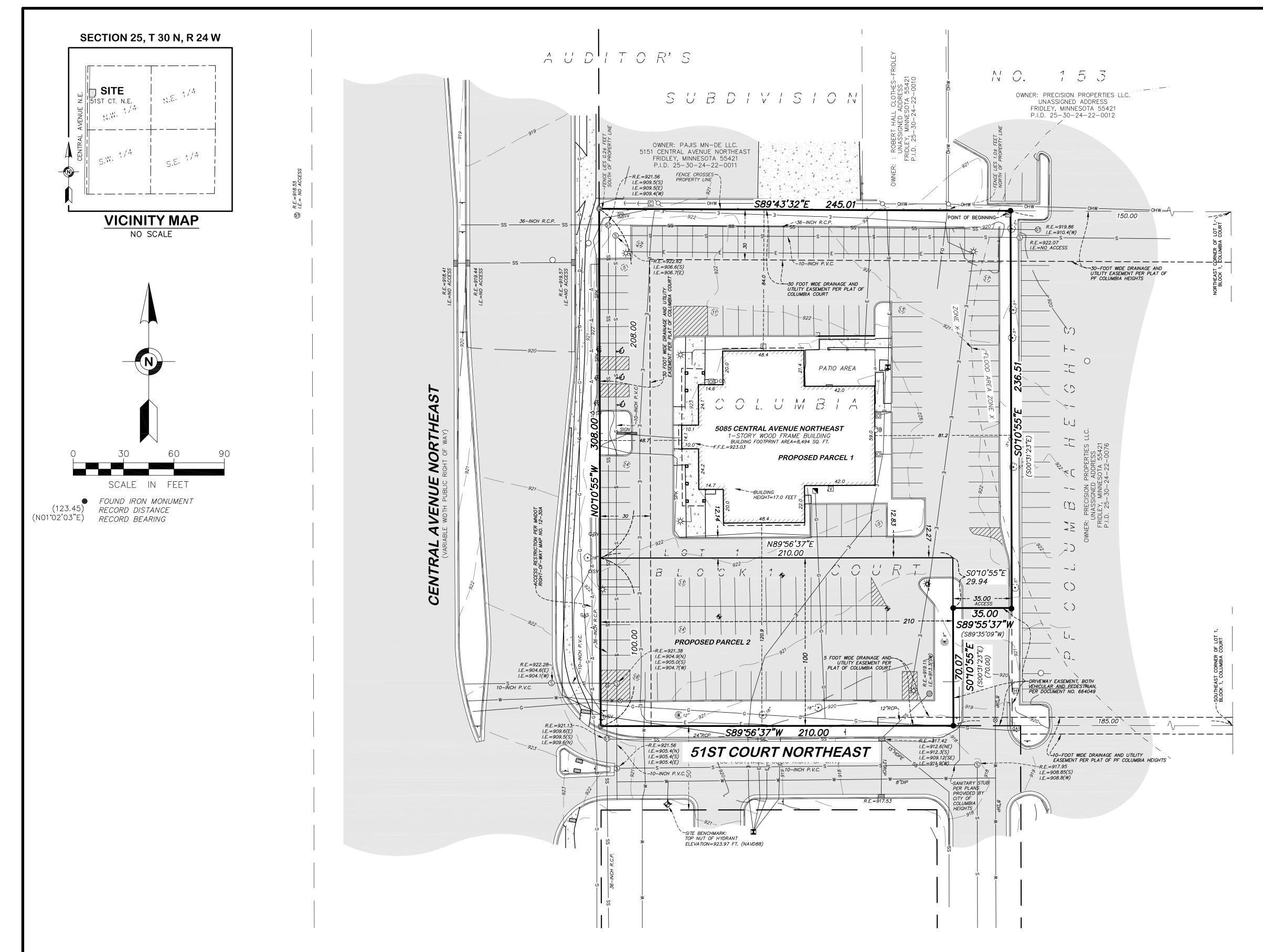
La Casita

5085 Central Avenue Northeast Columbia Heights, Minnesota 55421



1229 Tyler Street NE, Suite 100 Minneapolis, Minnesota 55413 PHONE: (612) 466-3300 FAX: (612) 466-3383

WWW.EFNSURVEY.CO COPYRIGHT @ 2021 By EGAN, FIELD &



# CERTIFICATE OF SURVEY FOR: KIMLEY-HORN AND ASSOCIATES

# **EXISTING LEGAL DESCRIPTION:**

That part of Lot 1, Block 1, COLUMBIA COURT, Anoka County, Minnesota, lying Westerly of a line described as follows:

Commencing at the Northeast corner of said Lot 1, thence South 89 degrees 56 minutes 00 seconds West, assumed basis for bearings, 150.00 feet along the North line of said Lot 1, to the point of beginning of the line to be described, thence South 00 degrees 31 minutes 23 seconds East a distance of 236.51 feet, thence South 89 degrees 35 minutes 09 seconds West a distance of 35.00 feet, thence South 00 degrees 31 minutes 23 seconds East a distance of 70.00 feet to a point on the South line of said Lot 1, distance of 185.00 feet Westerly from Southeast corner of said Lot 1, and said line there terminating.

# PROPOSED LEGAL DESCRIPTIONS:

Parcel 1:

That part of Lot 1, Block 1, COLUMBIA COURT, Anoka County, Minnesota, lying Westerly of a line described as follows:

Commencing at the Northeast corner of said Lot 1, thence South 89 degrees 56 minutes 00 seconds West, assumed basis for bearings, 150.00 feet along the North line of said Lot 1, to the point of beginning of the line to be described, thence South 00 degrees 31 minutes 23 seconds East a distance of 236.51 feet, thence South 89 degrees 35 minutes 09 seconds West a distance of 35.00 feet, thence South 00 degrees 31 minutes 23 seconds East a distance of 70.00 feet to a point on the South line of said Lot 1, distance of 185.00 feet Westerly from Southeast corner of said Lot 1, and said line there terminating.

Excepting the west 210 feet of the south 100 feet thereof.

Parcel 2:

The west 210 feet of the south 100 feet of that part of Lot 1, Block 1, COLUMBIA COURT, Anoka County, Minnesota, lying Westerly of a line described as follows

Commencing at the Northeast corner of said Lot 1, thence South 89 degrees 56 minutes 00 seconds West, assumed basis for bearings, 150.00 feet along the North line of said Lot 1, to the point of beginning of the line to be described, thence South 00 degrees 31 minutes 23 seconds East a distance of 236.51 feet, thence South 89 degrees 35 minutes 09 seconds West a distance of 35.00 feet, thence South 00 degrees 31 minutes 23 seconds East a distance of 70.00 feet to a point on the South line of said Lot 1, distance of 185.00 feet Westerly from Southeast corner of said Lot 1, and said line there terminating.

# **GENERAL SURVEY NOTES:**

- 1. The orientation of this bearing system is based on the Anoka County coordinate grid (NAD 83—2011 Adj.).
- 2. Title work was not furnished to Egan, Field & Nowak, Inc. for the preparation of this survey to verify ownership, the legal description, or the existence of any easements or encumbrances.
- 3. The total area of the property described hereon is 72,834 square feet or 1.6720 acres. The areas for proposed Parcels 1 and 2 are as follows:

 Parcel 1:
 21,000 Square Feet
 0.4821 Acres

 Parcel 2:
 51,834 Square Feet
 1.1899 Acres

51,834 Square Feet 1.1899 Acres

4. The contours depicted hereon are per elevation data collected while conducting the fieldwork. The contour interval is 1 foot.

BENCHMARK: Top of Minnesota Department of Transportation Geodetic Monument "0207M" GSID Station #103133

Elevation = 929.32 feet. (NAVD88)

SITE BENCHMARK: Top nut of hydrant located on the south side 51st Court Northeast.

- Elevation = 923.97 feet. (NAVD88)

  5. As of the date of this survey the property described hereon contains a total of 135 parking spaces of which
- 132 are standard spaces and 3 are handicapped spaces.
  6. Existing utilities, services and underground structures shown hereon were located either physically, from existing records made available to us, by resident testimony, or by locations provided by Gopher State One Call, per
- records made available to us, by resident testimony, or by locations provided by Gopher State One Call, per Ticket No. 211314372. However, lacking excavation, the exact location of underground features cannot be accurately, completely and reliably depicted. Where additional or more detailed information is required, the client is advised that excavation may be necessary. Other utilities and services may be present and verification and location of all utilities and services should be obtained from the owners of the respective utilities prior to any design, planning or excavation.

# LEGEND:

<del>•</del>	BENCHMARK	F.F.E.	FINISH FLOOR ELEVATION
\$	SANITARY MANHOLE	( <del>15</del> )	PARKING COUNT
0	MANHOLE	ooo	CHAIN LINK FENCE
(ST)	STORM MANHOLE	s	SANITARY SEWER
₩ OR Ø	CATCH BASIN	ss	STORM SEWER
OD	DRAIN (INLET)		WATERMAIN
0	ROOF DRAIN (OUTLET)	———Е——	UNDERGROUND ELECTRIC
>	AUTO SPRINKLER	——— FO ———	UNDERGROUND FIBER OPTIC
$\otimes$	GATE VALVE		UNDERGROUND GAS
<b></b>	HYDRANT	920	EXISTING CONTOUR LINE
	ELECTRIC BOX		TDEE
H	HANDHOLE	COR 添	TREE
*	LIGHT		BITUMINOUS SURFACE
Ø	UTILITY POLE		
$\leftarrow$	GUY WIRE		CONCRETE SURFACE
C	COMMUNICATION BOX		LANDCOADE CUDEACE
•	SIGN	لخبيضيض	LANDSCAPE SURFACE
Ě,	HANDICAPPED PARKING SPACE		

# CERTIFICATION:

₩ HANDICAPPED PARKING SIGN

I hereby certify that this survey, plan, or report was prepared by me or under my direct supervision and that I am aduly Licensed Land Surveyor under the laws of the State of Minnesota.

Date of survey: May 26, 2021. Date of signature: February 28, 2024

Christopher A. Terwedo
Minnesota License No. 53536
cterwedo@efnsurvey.com

CERTIFICATE OF SURVEY

FIELD BOOK | PAGE | FIELDWORK

DRAWING NAME:

**JOB NO**. 39770

FILE NO.

39770 2024 Lot Split.dwg

**DRAWN BY** 

CHECKED

**REVISIONS** 

O. DATE

DESCRIPTION

SURVEY FOR:

KIMLEY-HORN AND ASSOCIATES

PROPERTY ADDRESS:

5085 Central Avenue Northeast Columbia Heights, Minnesota 55421



1229 Tyler Street NE, Suite 100
Minneapolis, Minnesota 55413
PHONE: (612) 466-3300
FAX: (612) 466-3383
WWW.EFNSURVEY.COM
COPYRIGHT © 2024 By EGAN, FIELD & NOWAK, INC.

# SITE DEVELOPMENT PLANS **FOR**

# CHASE BANK- CENTRAL AVE AND 51ST AVE

**5085 CENTRAL AVENUE NORTHEAST** S25, T30N, R24W COLUMBIA HEIGHTS, ANOKA COUNTY, MN

# **PROJECT TEAM:**

ENGINEER & LANDSCAPE ARCHITECT KIMLEY-HORN AND ASSOCIATES, INC.



PREPARED BY: BRIAN M. WURDEMAN & RYAN A. HYLLESTAD, PLA 11995 SINGLETREE LANE, SUITE 225 EDEN PRAIRIE, MN 55344 TELEPHONE (651) 645-4197

OWNER / DEVELOPER THE ARCHITECTS PARTNERSHIP 200 SOUTH MICHIGAN AVENUE SUITE 200 CHICAGO, IL 60604 **CONTACT: TERRON WRIGHT** TELEPHONE: (561) 628-9845

**SURVEYOR** EGAN, FIELD & NOWAK, INC. 475 OLD HIGHWAY 8 NW, SUITE 200 NEW BRIGHTON, MN 55112 TELEPHONE: (612) 466-3300 CONTACT: CHRISTOPHER TERWEDO



**VICINITY** N.T.S.



# NOTES:

- CONTRACTOR SHALL CONFIRM THAT THE EXISTING CONDITIONS FOR THE SITE MATCH WHAT IS SHOWN ON THE DRAWINGS INCLUDED PRIOR TO CONSTRUCTION.
- 2. IF REPRODUCED, THE SCALES SHOWN ON THESE PLANS ARE BASED ON A 22x34 SHEET. 3. ALL NECESSARY INSPECTIONS AND/OR CERTIFICATIONS REQUIRED BY CODES AND/OR UTILITY SERVICES COMPANIES SHALL BE PERFORMED PRIOR TO ANNOUNCED BUILDING POSSESSION AND THE FINAL CONNECTION OF SERVICES
- 4. ALL GENERAL CONTRACTOR WORK TO BE COMPLETED (EARTHWORK, FINAL UTILITIES, AND FINAL GRADING) BY THE MILESTONE DATE IN PROJECT DOCUMENTS.

Sheet List Table		
Sheet Number	Sheet Title	
C000	COVER SHEET	
C100	GENERAL NOTES	
C200	DEMO & EROSION AND SEDIMENT CONTROL PLAN	
C201	EROSION AND SEDIMENT CONTROL PLAN - PHASE 2	
C202	EROSION AND SEDIMENT CONTROL DETAILS	
C300	SITE PLAN	
C301	SITE DETAILS	
C302	SITE DETAILS	
C400	GRADING AND DRAINAGE PLAN	
C401	GRADING ENLARGEMENT PLAN	
C402	GRADING DETAILS	
C500	UTILITY PLAN	
L100	LANDSCAPE PLAN	
L101	LANDSCAPE DETAILS	

# **BENCHMARKS**

SITE BENCHMARKS: (LOCATIONS SHOWN ON SURVEY)

SBM #1 TOP NUT OF HYDRANT LOCATED ON THE SOUTH SIDE 51ST COURT NORTHEAST. ELEVATION=923.97



C000

# **GENERAL CONSTRUCTION NOTES**

- THE CONTRACTOR AND SUBCONTRACTORS SHALL OBTAIN A COPY OF THE LATEST EDITION OF THE STANDARD SPECIFICATIONS OF THE LOCAL JURISDICTION AND STATE DEPARTMENT OF TRANSPORTATION AND BECOME FAMILIAR WITH THE CONTENTS PRIOR TO COMMENCING WORK, UNLESS OTHERWISE NOTED. ALL WORK SHALL CONFORM AS APPLICABLE TO THESE STANDARDS AND SPECIFICATIONS.
- PERFORM ALL WORK IN COMPLIANCE WITH APPLICABLE CITY REGULATIONS, STATE CODES, AND O.S.H.A. STANDARDS. THE CONTRACTOR IS RESPONSIBLE FOR FURNISHING THE NECESSARY MATERIALS & LABOR TO CONSTRUCT THE FACILITY AS SHOWN AND DESCRIBED IN THE CONSTRUCTION DOCUMENTS, AND IN ACCORDANCE WITH THE SPECIFICATIONS AND REQUIREMENTS OF THE APPROPRIATE APPROVING AUTHORITIES.
- CONTRACTOR SHALL CLEAR AND GRUB ALL AREAS UNLESS OTHERWISE INDICATED, REMOVING TREES, STUMPS, ROOTS, MUCK, EXISTING PAVEMENT AND ALL OTHER DELETERIOUS MATERIAL.
- THE EXISTING SUBSURFACE UTILITY INFORMATION IN THIS PLAN IS QUALITY LEVEL "D" UNLESS OTHERWISE NOTED. THIS QUALITY LEVEL WAS DETERMINED ACCORDING TO THE GUIDELINES OF CI/ACSE 38/02, ENTITLED STANDARD GUIDELINES FOR THE COLLECTION AND DEPICTION OF SUBSURFACE QUALITY DATA BY THE FHA. EXISTING UTILITIES SHOWN ARE LOCATED ACCORDING TO THE INFORMATION AVAILABLE TO THE ENGINEER AT THE TIME OF THE TOPOGRAPHIC SURVEY AND HAVE NOT BEEN INDEPENDENTLY VERIFIED BY THE OWNER OR THE ENGINEER. GUARANTEE IS NOT MADE THAT ALL EXISTING UNDERGROUND UTILITIES ARE SHOWN OR THAT THE LOCATION OF THOSE SHOWN ARE ENTIRELY ACCURATE. FINDING THE ACTUAL LOCATION OF ANY EXISTING UTILITIES IS THE CONTRACTOR'S RESPONSIBILITY AND SHALL BE DONE BEFORE COMMENCING ANY WORK IN THE VICINITY. FURTHERMORE, THE CONTRACTOR SHALL BE FULLY RESPONSIBLE FOR ANY AND ALL DAMAGES DUE TO THE CONTRACTOR'S FAILURE TO EXACTLY LOCATE AND PRESERVE ANY AND ALL UNDERGROUND UTILITIES. THE OWNER OR ENGINEER WILL ASSUME NO LIABILITY FOR ANY DAMAGES SUSTAINED OR COST INCURRED BECAUSE OF THE OPERATIONS IN THE VICINITY OF EXISTING UTILITIES OR STRUCTURES, NOR FOR TEMPORARY BRACING AND SHORING OF SAME. IF IT IS NECESSARY TO SHORE, BRACE, SWING OR RELOCATE A UTILITY, THE UTILITY COMPANY OR DEPARTMENT AFFECTED SHALL BE CONTACTED AND THEIR PERMISSION OBTAINED REGARDING THE METHOD TO USE FOR SUCH WORK.
- IT IS THE CONTRACTOR'S RESPONSIBILITY TO CONTACT THE VARIOUS UTILITY COMPANIES WHICH MAY HAVE BURIED OR AERIAL UTILITIES WITHIN OR NEAR THE CONSTRUCTION AREA BEFORE COMMENCING WORK. THE CONTRACTOR SHALL PROVIDE 48 HOURS MINIMUM NOTICE TO ALL UTILITY COMPANIES PRIOR TO BEGINNING CONSTRUCTION.
- THE CONTRACTOR SHALL BE RESPONSIBLE FOR OBTAINING ALL REQUIRED CONSTRUCTION PERMITS AND BONDS IF REQUIRED PRIOR TO CONSTRUCTION.
- THE CONTRACTOR SHALL HAVE AVAILABLE AT THE JOB SITE AT ALL TIMES ONE COPY OF THE CONSTRUCTION DOCUMENTS INCLUDING PLANS, SPECIFICATIONS, GEOTECHNICAL REPORT AND SPECIAL CONDITIONS AND COPIES OF ANY REQUIRED CONSTRUCTION PERMITS.
- ANY DISCREPANCIES ON THE DRAWINGS SHALL BE IMMEDIATELY BROUGHT TO THE ATTENTION OF THE OWNER AND ENGINEER BEFORE COMMENCING WORK. NO FIELD CHANGES OR DEVIATIONS FROM DESIGN ARE TO BE MADE WITHOUT PRIOR APPROVAL OF THE OWNER AND NOTIFICATION TO THE ENGINEER.
- 10. ALL COPIES OF COMPACTION, CONCRETE AND OTHER REQUIRED TEST RESULTS ARE TO BE SENT TO THE OWNER DIRECTLY FROM THE TESTING AGENCY.
- 11. THE CONTRACTOR SHALL BE RESPONSIBLE FOR DOCUMENTING AND MAINTAINING AS-BUILT INFORMATION WHICH SHALL BE RECORDED AS CONSTRUCTION PROGRESSES OR AT THE COMPLETION OF APPROPRIATE CONSTRUCTION INTERVALS AND SHALL BE RESPONSIBLE FOR PROVIDING AS-BUILT DRAWINGS TO THE OWNER FOR THE PURPOSE OF CERTIFICATION TO JURISDICTIONAL AGENCIES AS REQUIRED. ALL AS-BUILT DATA SHALL BE COLLECTED BY A STATE PROFESSIONAL LAND SURVEYOR WHOSE SERVICES ARE ENGAGED BY THE CONTRACTOR.
- 12. ANY WELLS DISCOVERED ON SITE THAT WILL HAVE NO USE MUST BE PLUGGED BY A LICENSED WELL DRILLING CONTRACTOR IN A MANNER APPROVED BY ALL JURISDICTIONAL AGENCIES. CONTRACTOR SHALL BE RESPONSIBLE FOR OBTAINING ANY WELL ABANDONMENT PERMITS REQUIRED.
- 13. ANY WELL DISCOVERED DURING EARTH MOVING OR EXCAVATION SHALL BE REPORTED TO THE APPROPRIATE JURISDICTIONAL AGENCIES WITHIN 24 HOURS AFTER DISCOVERY IS MADE.
- 14. THE CONTRACTOR SHALL BE RESPONSIBLE FOR VERIFYING THAT THE PROPOSED IMPROVEMENTS SHOWN ON THE PLANS DO NOT CONFLICT WITH ANY KNOWN EXISTING OR OTHER PROPOSED IMPROVEMENTS. IF ANY CONFLICTS ARE DISCOVERED, THE CONTRACTOR SHALL NOTIFY THE OWNER PRIOR TO INSTALLATION OF ANY PORTION OF THE SITE WORK THAT WOULD BE AFFECTED. FAILURE TO NOTIFY OWNER OF AN IDENTIFIABLE CONFLICT PRIOR TO PROCEEDING WITH INSTALLATION RELIEVES OWNER OF ANY OBLIGATION TO PAY FOR A RELATED CHANGE ORDER.
- . SHOULD CONTRACTOR ENCOUNTER ANY DEBRIS LADEN SOIL. STRUCTURES NOT IDENTIFIED IN THE DOCUMENTS, OR OTHER SOURCE OF POTENTIAL CONTAMINATION, THEY SHALL IMMEDIATELY CONTACT THE ENGINEER AND OWNER.
- 16. CONTRACTOR SHALL NOTIFY OWNER AND/OR ENGINEER 48 HOURS IN ADVANCE OF THE FOLLOWING ACTIVITIES: PRE-CONSTRUCTION MEETING, SUBGRADE PREPARATION, BASE INSTALLATION, ASPHALT INSTALLATION, UNDERGROUND PIPING AND UTILITIES INSTALLATION, INSTALLATION OF STRUCTURES, CHECK VALVES, HYDRANTS, METERS, ETC., SIDEWALK INSTALLATION, CONNECTIONS TO WATER AND SEWER MAINS, TESTS OF UTILITIES.

# THIRD PARTY SUPPLEMENTAL INFORMATION

KIMLEY-HORN ASSUMES NO LIABILITY FOR ANY ERRORS. INACCURACIES, OR OMISSIONS CONTAINED WITHIN SUPPLEMENTAL INFORMATION PROVIDED BY THIRD PARTY CONSULTANTS.

- **BOUNDARY & TOPOGRAPHIC SURVEY** PERFORMED BY: EGAN, FIELD & NOWAK, INC. ADDRESS: 475 OLD HIGHWAY 8 NW, SUITE 200 NEW BRIGHTON, MN 55112 PHONE: (612) 466-3300 DATED: 02/02/2024
- **GEOTECHNICAL EVALUATION REPORT** PERFORMED BY: ELEMENT MATERIALS TECHNOLOGY ADDRESS: 662 CROMWELL AVENUE, ST. PAUL, MN 55114 PHONE: 651-645-3601 DATED: 03/01/2024
- TEST REPORTS REQUIRED FOR CLOSE OUT INCLUDE, BUT ARE NOT LIMITED TO: DENSITY TEST REPORTS
- BACTERIOLOGICAL TESTS OF WATER SYSTEM PRESSURE TEST OF WATER/SEWER
- LEAK TESTS ON SEWER SYSTEM AND GREASE TRAPS
- ANY OTHER TESTING REQUIRED BY THE AGENCY/MUNICIPALITY

# **EROSION CONTROL NOTES**

- 1. THE STORM WATER POLLUTION PREVENTION PLAN ("SWPPP") IS COMPRISED OF THE EROSION CONTROL PLAN, THE STANDARD DETAILS, THE PLAN NARRATIVE, ATTACHMENTS INCLUDED IN THE SPECIFICATIONS OF THE SWPPP, PLUS THE PERMIT AND ALL SUBSEQUENT REPORTS AND RELATED DOCUMENTS.
- 2. ALL CONTRACTORS AND SUBCONTRACTORS INVOLVED WITH STORM WATER POLLUTION PREVENTION SHALL OBTAIN A COPY OF THE STORM WATER POLLUTION PREVENTION PLAN AND THE STATE NATIONAL POLLUTANT DISCHARGE ELIMINATION SYSTEM GENERAL PERMIT (NPDES PERMIT) AND BECOME FAMILIAR WITH THEIR CONTENTS.
- 3. BEST MANAGEMENT PRACTICES (BMP'S) AND CONTROLS SHALL CONFORM TO FEDERAL, STATE, OR LOCAL REQUIREMENTS OR MANUAL OF PRACTICE, AS APPLICABLE. THE CONTRACTOR SHALL IMPLEMENT ADDITIONAL CONTROLS AS DIRECTED BY THE PERMITTING AGENCY OR OWNER.
- 4. THE CONTRACTOR IS SOLELY RESPONSIBLE FOR COMPLYING WITH THE REQUIREMENTS OF THE AUTHORITIES HAVING JURISDICTION. AND SHALL MAINTAIN COMPLIANCE WITH APPLICABLE LAWS AND REGULATIONS FOR THE DURATION OF CONSTRUCTION.
- THE CONTRACTOR SHALL FIELD ADJUST AND/OR PROVIDE ADDITIONAL EROSION CONTROL BMP'S AS NEEDED TO PREVENT EROSION AND OFF-SITE SEDIMENT DISCHARGE FROM THE CONSTRUCTION SITE, LOG AND RECORD ANY ADJUSTMENTS AND DEVIATIONS FROM THE APPROVED EROSION CONTROL PLANS WITHIN THE SWPPP DOCUMENTS STORED IN THE JOB SITE TRAILER.
- BMPS SHOWN ON THE EROSION AND SEDIMENT CONTROL PLAN, AND IN THE STORM WATER POLLUTION PREVENTION PLAN, SHALL BE MAINTAINED IN FULLY FUNCTIONAL CONDITION AS REQUIRED BY ALL JURISDICTIONS UNTIL NO LONGER REQUIRED FOR A COMPLETED PHASE OF WORK OR FINAL STABILIZATION OF THE SITE. ALL EROSION AND SEDIMENTATION CONTROL MEASURES SHALL BE CHECKED BY A CERTIFIED PERSON AT LEAST ONCE EVERY 7 CALENDAR DAYS AND WITHIN 24 HOURS OF THE END OF A 0.5-INCH OR GREATER RAINFALL EVENT.
- 7. EROSION & SEDIMENT CONTROL BMPS SHALL BE MAINTAINED IN ACCORDANCE WITH THE FOLLOWING:
- 7.1. INLET PROTECTION DEVICES AND BARRIERS SHALL BE REPAIRED OR REPLACED IF THEY SHOW SIGNS OF UNDERMINING OR DETERIORATION.
- 7.2. ALL SEEDED AREAS SHALL BE CHECKED REGULARLY TO VERIFY THAT A HEALTHY STAND OF VEGETATION IS MAINTAINED. SEEDED AREAS SHOULD BE FERTILIZED, WATERED AND RE-SEEDED AS NEEDED. REFER TO THE LANDSCAPE PLAN AND PROJECT SPECIFICATIONS.
- 7.3. SILT FENCES SHALL BE REPAIRED TO THEIR ORIGINAL CONDITIONS IF DAMAGED. SEDIMENT SHALL BE REMOVED FROM THE SILT FENCES WHEN IT REACHES ONE-THIRD THE HEIGHT OF THE SILT FENCE.
- 7.4. THE ROCK CONSTRUCTION ENTRANCE(S) SHALL BE MAINTAINED IN A CONDITION WHICH WILL PREVENT TRACKING OR FLOW OF MUD ONTO PUBLIC RIGHTS-OF-WAY. THIS MAY REQUIRE PERIODIC ADDITIONS OF ROCK TOP DRESSING AS CONDITIONS DEMAND.
- 7.5. THE TEMPORARY PARKING AND STORAGE AREA SHALL BE KEPT IN GOOD CONDITION (SUITABLE FOR PARKING AND STORAGE). THIS MAY REQUIRE PERIODIC ADDITIONS OF TOP DRESSING IF THE TEMPORARY PARKING CONDITIONS DEMAND.
- 7.6. PERFORM ALL MAINTENANCE OPERATIONS IN A TIMELY MANNER BUT IN NO CASE LATER THAN 2 CALENDAR DAYS FOLLOWING THE INSPECTION.

# **PAVING AND STRIPING NOTES**

- ALL PAVING, CONSTRUCTION, MATERIALS, AND WORKMANSHIP WITHIN JURISDICTION'S RIGHT-OF-WAY SHALL BE IN ACCORDANCE WITH THE LATEST EDITION OF THE LOCAL CITY OR COUNTY SPECIFICATIONS AND STANDARDS, OR THE STATE DOT SPECIFICATIONS AND STANDARDS IF NOT COVERED BY LOCAL CITY OR COUNTY REGULATIONS.
- 2. ALL SIGNS, PAVEMENT MARKINGS, AND OTHER TRAFFIC CONTROL DEVICES SHALL CONFORM TO MANUAL ON UNIFORM TRAFFIC CONTROL DEVICES (M.U.T.C.D) AND CITY STANDARDS.
- CONTRACTOR SHALL FURNISH ALL PAVEMENT MARKINGS FOR FIRE LANES, ROADWAY LANES, PARKING STALLS, ACCESSIBLE PARKING SYMBOLS, ACCESS AISLES, STOP BARS AND SIGNS, AND MISCELLANEOUS STRIPING WITHIN THE PARKING LOT AS SHOWN ON THE PLANS.
- ALL EXPANSION JOINTS SHALL EXTEND THROUGH THE CURB.
- 5. THE MINIMUM LENGTH OF OFFSET JOINTS AT RADIUS POINTS SHALL BE 2 FEET.
- 6. ALL JOINTS, INCLUDING EXPANSION JOINTS WITH REMOVABLE TACK STRIPS, SHALL BE SEALED WITH JOINT SEALANT.
- THE MATERIALS AND PROPERTIES OF ALL CONCRETE SHALL MEET THE APPLICABLE REQUIREMENTS IN THE A.C.I. (AMERICAN CONCRETE INSTITUTE) MANUAL OF CONCRETE PRACTICE.
- CONTRACTOR SHALL APPLY A SECOND COATING OVER ALL PAVEMENT MARKINGS PRIOR TO ACCEPTANCE BY OWNER FOLLOWED BY A COAT OF GLASS BEADS AS APPLICABLE PER THE PROJECT DOCUMENTS.
- 9. ANY EXISTING PAVEMENT, CURBS AND/OR SIDEWALKS DAMAGED OR REMOVED WILL BE REPAIRED BY THE
- 10. BEFORE PLACING PAVEMENT, CONTRACTOR SHALL VERIFY SUITABLE ACCESSIBLE ROUTES (PER A.D.A). GRADING FOR ALL SIDEWALKS AND ACCESSIBLE ROUTES INCLUDING CROSSING DRIVEWAYS SHALL CONFORM TO CURRENT ADA STATE/NATIONAL STANDARDS. IN NO CASE SHALL ACCESSIBLE RAMP SLOPES EXCEED 1 VERTICAL TO 12 HORIZONTAL. IN NO CASE SHALL SIDEWALK CROSS SLOPES EXCEED 2%. IN NO CASE SHALL LONGITUDINAL SIDEWALK SLOPES EXCEED 5%. IN NO CASE SHALL ACCESSIBLE PARKING STALLS OR AISLES EXCEED 2% (1.5% TARGET) IN ALL DIRECTIONS. SIDEWALK ACCESS TO EXTERNAL BUILDING DOORS AND GATES SHALL BE ADA COMPLIANT. CONTRACTOR SHALL NOTIFY ENGINEER IMMEDIATELY IF ADA CRITERIA CANNOT BE MET IN ANY LOCATION PRIOR TO PAVING. NO CONTRACTOR CHANGE ORDERS WILL BE ACCEPTED FOR A.D.A COMPLIANCE ISSUES.
- 11. MAXIMUM JOINT SPACING IS TWICE THE DEPTH OF THE CONCRETE PAVEMENT IN FEET.

CONTRACTOR AT HIS EXPENSE TO THE SATISFACTION OF THE ENGINEER AND OWNER.

# **GRADING AND DRAINAGE NOTES**

- GENERAL CONTRACTOR AND ALL SUBCONTRACTORS SHALL VERIFY THE SUITABILITY OF ALL EXISTING AND PROPOSED SITE CONDITIONS INCLUDING GRADES AND DIMENSIONS BEFORE START OF CONSTRUCTION. THE ENGINEER SHALL BE NOTIFIED IMMEDIATELY OF ANY DISCREPANCIES.
- THE CONTRACTOR SHALL GRADE THE SITE TO THE ELEVATIONS INDICATED AND SHALL ADJUST BMP'S AS NECESSARY AND REGRADE WASHOUTS WHERE THEY OCCUR AFTER EVERY RAINFALL UNTIL A GRASS STAND IS WELL ESTABLISHED OR ADEQUATE STABILIZATION OCCURS.
- CONTRACTOR SHALL ENSURE THERE IS POSITIVE DRAINAGE FROM THE PROPOSED BUILDINGS SO THAT SURFACE RUNOFF WILL DRAIN BY GRAVITY TO NEW OR EXISTING DRAINAGE OUTLETS. CONTRACTOR SHALL ENSURE NO PONDING OCCURS IN PAVED AREAS AND SHALL NOTIFY ENGINEER IF ANY GRADING DISCREPANCIES ARE FOUND IN THE EXISTING AND PROPOSED GRADES PRIOR TO PLACEMENT OF PAVEMENT OR UTILITIES.
- CONTRACTOR SHALL PROTECT ALL MANHOLE COVERS, VALVE COVERS, VAULT LIDS, FIRE HYDRANTS, POWER POLES, GUY WIRES, AND TELEPHONE BOXES THAT ARE TO REMAIN IN PLACE AND UNDISTURBED DURING CONSTRUCTION, EXISTING CASTINGS AND STRUCTURES TO REMAIN SHALL BE ADJUSTED TO MATCH THE PROPOSED FINISHED GRADES.
- BACKFILL FOR UTILITY LINES SHALL BE PLACED PER DETAILS, STANDARDS, AND SPECIFICATIONS SO THAT THE UTILITY WILL BE STABLE. WHERE UTILITY LINES CROSS THE PARKING LOT, THE TOP 6 INCHES SHALL BE COMPACTED SIMILARLY TO THE REMAINDER OF THE LOT. UTILITY DITCHES SHALL BE VISUALLY INSPECTED DURING THE EXCAVATION PROCESS TO ENSURE THAT UNDESIRABLE FILL IS NOT USED.
- CONTRACTOR IS RESPONSIBLE FOR THE REMOVAL AND REPLACEMENT OF 4" OF TOPSOIL AT COMPLETION OF WORK. ALL UNPAVED AREAS IN EXISTING RIGHTS-OF-WAY DISTURBED BY CONSTRUCTION SHALL BE REGRADED AND SODDED.
- AFTER PLACEMENT OF SUBGRADE AND PRIOR TO PLACEMENT OF PAVEMENT, CONTRACTOR SHALL TEST AND OBSERVE PAVEMENT AREAS FOR EVIDENCE OF PONDING. ALL AREAS SHALL ADEQUATELY DRAIN TOWARDS THE INTENDED STRUCTURE TO CONVEY STORM RUNOFF. CONTRACTOR SHALL IMMEDIATELY NOTIFY OWNER AND ENGINEER IF ANY DISCREPANCIES ARE DISCOVERED.
- WHERE EXISTING PAVEMENT IS INDICATED TO BE REMOVED AND REPLACED, THE CONTRACTOR SHALL SAW CUT FULL DEPTH FOR A SMOOTH AND STRAIGHT JOINT AND REPLACE THE PAVEMENT WITH THE SAME TYPE AND DEPTH OF MATERIAL AS EXISTING OR AS INDICATED.
- THE CONTRACTOR SHALL INSTALL PROTECTION OVER ALL DRAINAGE STRUCTURES FOR THE DURATION OF CONSTRUCTION AND UNTIL ACCEPTANCE OF THE PROJECT BY THE OWNER. ALL DRAINAGE STRUCTURES SHALL BE CLEANED OF DEBRIS AS REQUIRED DURING AND AT THE END OF CONSTRUCTION TO PROVIDE POSITIVE DRAINAGE FLOWS.
- 10. IF DEWATERING IS REQUIRED. THE CONTRACTOR SHALL OBTAIN ANY APPLICABLE REQUIRED PERMITS. THE CONTRACTOR IS TO COORDINATE WITH THE OWNER AND THE DESIGN ENGINEER PRIOR TO ANY EXCAVATION.
- 11. FIELD DENSITY TESTS SHALL BE TAKEN AT INTERVALS IN ACCORDANCE WITH THE LOCAL JURISDICTIONAL AGENCY OR TO STATE DOT STANDARDS. IN THE EVENT THAT THE CONTRACT DOCUMENTS AND THE JURISDICTIONAL AGENCY REQUIREMENTS ARE NOT IN AGREEMENT, THE MOST STRINGENT SHALL GOVERN.
- 12. ALL SLOPES AND AREAS DISTURBED BY CONSTRUCTION SHALL BE GRADED AS PER PLANS. THE AREAS SHALL THEN BE SODDED OR SEEDED AS SPECIFIED IN THE PLANS, FERTILIZED, MULCHED, WATERED AND MAINTAINED UNTIL GROWTH IS ESTABLISHED TO MINIMUM COVERAGE OF 70% IN ALL AREAS. ANY AREAS DISTURBED FOR ANY REASON PRIOR TO FINAL ACCEPTANCE OF THE JOB SHALL BE CORRECTED BY THE CONTRACTOR AT NO ADDITIONAL COST TO THE OWNER. ALL EARTHEN AREAS WILL BE SODDED OR SEEDED AND MULCHED AS SHOWN ON THE LANDSCAPING PLAN.
- 13. THE CONTRACTOR SHALL BE RESPONSIBLE FOR THE CONTROL OF DUST AND DIRT RISING AND SCATTERING IN THE AIR DURING CONSTRUCTION AND SHALL PROVIDE WATER SPRINKLING OR OTHER SUITABLE METHODS OF CONTROL. THE CONTRACTOR SHALL COMPLY WITH ALL GOVERNING REGULATIONS PERTAINING TO ENVIRONMENTAL PROTECTION.
- 14. SOD, WHERE CALLED FOR, MUST BE INSTALLED AND MAINTAINED ON EXPOSED SLOPES WITHIN 48 HOURS OF COMPLETING FINAL GRADING, AND AT ANY OTHER TIME AS NECESSARY, TO PREVENT EROSION, SEDIMENTATION OR TURBID DISCHARGES.
- 15. THE CONTRACTOR SHALL ENSURE THAT LANDSCAPE ISLAND PLANTING AREAS AND OTHER PLANTING AREAS ARE NOT COMPACTED AND DO NOT CONTAIN ROAD BASE MATERIALS. THE CONTRACTOR SHALL ALSO EXCAVATE AND REMOVE ALL UNDESIRABLE MATERIAL FROM ALL AREAS ON THE SITE TO BE PLANTED AND PROPERLY DISPOSED OF IN A LEGAL MANNER.
- 16. THE CONTRACTOR SHALL INSTALL ALL UNDERGROUND STORM WATER PIPING PER MANUFACTURER'S RECOMMENDATIONS AND STATE DOT SPECIFICATIONS.
- 17. PAVEMENTS SHALL BE INSTALLED IN ACCORDANCE WITH THE RECOMMENDATION OF THE SITE SPECIFIC GEOTECHNICAL EVALUATION REPORT AND CITY & STATE DOT SPECIFICATIONS.
- 18. SPOT ELEVATIONS REPRESENT THE FINISHED SURFACE GRADE OR FLOWLINE OF CURB UNLESS OTHERWISE NOTED
- 19. LIMITS OF CONSTRUCTION ARE TO THE PROPERTY LINE UNLESS OTHERWISE SPECIFIED ON THE PLAN.
- 20. IMMEDIATELY REPORT TO THE OWNER ANY DISCREPANCIES FOUND BETWEEN ACTUAL FIELD CONDITIONS AND CONSTRUCTION DOCUMENTS.
- 21. THE CONTRACTOR IS RESPONSIBLE FOR LOCATING AND PROTECTING EXISTING UTILITIES, AND SHALL REPAIR ALL DAMAGE TO EXISTING UTILITIES THAT OCCUR DURING CONSTRUCTION WITHOUT
- 22. BLEND NEW EARTHWORK SMOOTHLY TO TRANSITION BACK TO EXISTING GRADE.
- 23. ALL PROPOSED GRADES ONSITE SHALL BE 3:1 OR FLATTER UNLESS OTHERWISE INDICATED ON THE PLANS. ANY SLOPES STEEPER THAN 4:1 REQUIRE EROSION AND SEDIMENT CONTROL BLANKET.
- 24. ADHERE TO ALL TERMS AND CONDITIONS AS NECESSARY IN THE GENERAL N.P.D.E.S. PERMIT AND STORMWATER POLLUTION PREVENTION PLAN (SWPPP) FOR STORMWATER DISCHARGE ASSOCIATED WITH CONSTRUCTION ACTIVITIES.
- 25. ADJUST AND/OR CUT EXISTING PAVEMENT AS NECESSARY TO ASSURE A SMOOTH FIT AND CONTINUOUS

# **WATER STORM SEWER & SANITARY SEWER NOTES**

- THE CONTRACTOR SHALL CONSTRUCT GRAVITY SEWER LATERALS, MANHOLES, GRAVITY SEWER LINES, AND DOMESTIC WATER AND FIRE PROTECTION SYSTEM AS SHOWN ON THESE PLANS. THE CONTRACTOR SHALL FURNISH ALL NECESSARY MATERIALS. EQUIPMENT. MACHINERY. TOOLS. MEANS OF TRANSPORTATION AND LABOR NECESSARY TO COMPLETE THE WORK IN FULL AND COMPLETE ACCORDANCE WITH THE SHOWN, DESCRIBED AND REASONABLY INTENDED REQUIREMENTS OF THE CONTRACT DOCUMENTS AND JURISDICTIONAL AGENCY REQUIREMENTS. IN THE EVENT THAT THE CONTRACT DOCUMENTS AND THE JURISDICTIONAL AGENCY REQUIREMENTS ARE NOT IN AGREEMENT, THE MOST STRINGENT SHALL GOVERN.
- ALL EXISTING UNDERGROUND UTILITY LOCATIONS SHOWN ARE APPROXIMATE. THE CONTRACTOR SHALL COMPLY WITH ALL REQUIREMENTS FOR UTILITY LOCATION AND COORDINATION IN ACCORDANCE WITH THE NOTES CONTAINED IN THE GENERAL CONSTRUCTION SECTION OF THIS SHEET.
- 3. THE CONTRACTOR SHALL RESTORE ALL DISTURBED VEGETATION IN KIND, UNLESS SHOWN OTHERWISE.
- DEFLECTION OF PIPE JOINTS AND CURVATURE OF PIPE SHALL NOT EXCEED THE MANUFACTURER'S SPECIFICATIONS. SECURELY CLOSE ALL OPEN ENDS OF PIPE AND FITTINGS WITH A WATERTIGHT PLUG WHEN WORK IS NOT IN PROGRESS. THE INTERIOR OF ALL PIPES SHALL BE CLEAN AND JOINT SURFACES WIPED CLEAN AND DRY AFTER THE PIPE HAS BEEN LOWERED INTO THE TRENCH. VALVES SHALL BE PLUMB AND LOCATED ACCORDING TO THE PLANS.
- ALL PIPE AND FITTINGS SHALL BE CAREFULLY STORED FOLLOWING MANUFACTURER'S RECOMMENDATIONS. CARE SHALL BE TAKEN TO AVOID DAMAGE TO THE COATING OR LINING IN ANY D.I. PIPE FITTINGS. ANY PIPE OR FITTING WHICH IS DAMAGED OR WHICH HAS FLAWS OR IMPERFECTIONS WHICH, IN THE OPINION OF THE ENGINEER OR OWNER, RENDERS IT UNFIT FOR USE, SHALL NOT BE USED. ANY PIPE NOT SATISFACTORY FOR USE SHALL BE CLEARLY MARKED AND IMMEDIATELY REMOVED FROM THE JOB SITE, AND SHALL BE REPLACED AT THE CONTRACTOR'S EXPENSE.
- 6. WATER FOR FIRE FIGHTING SHALL BE MADE AVAILABLE FOR USE BY THE CONTRACTOR PRIOR TO COMBUSTIBLES BEING BROUGHT ON SITE.
- ALL UTILITY AND STORM DRAIN TRENCHES LOCATED UNDER AREAS TO RECEIVE PAVING SHALL BE COMPLETELY BACK FILLED IN ACCORDANCE WITH THE GOVERNING JURISDICTIONAL AGENCY'S SPECIFICATIONS. IN THE EVENT THAT THE CONTRACT DOCUMENTS AND THE JURISDICTIONAL AGENCY REQUIREMENTS ARE NOT IN AGREEMENT, THE MOST STRINGENT SHALL GOVERN.
- UNDERGROUND UTILITY LINES SHALL BE SURVEYED BY A STATE LICENSED PROFESSIONAL LAND SURVEYOR PRIOR TO BACK FILLING.
- CONTRACTOR SHALL PERFORM, AT THEIR OWN EXPENSE, ANY AND ALL TESTS REQUIRED BY THE SPECIFICATIONS AND/OR ANY AGENCY HAVING JURISDICTION. THESE TESTS MAY INCLUDE. BUT MAY NOT BE LIMITED TO, INFILTRATION AND EXFILTRATION, TELEVISION INSPECTION AND A MANDREL TEST ON GRAVITY SEWER. A COPY OF THE TEST RESULTS SHALL BE PROVIDED TO THE UTILITY PROVIDER, OWNER AND JURISDICTIONAL AGENCY AS REQUIRED.
- 10. BETWEEN WATER AND SEWER MANHOLES AND PIPES, CONTRACTOR SHALL PROVIDE FOR A MINIMUM HORIZONTAL CLEARANCE OF 10-FEET AND A MINIMUM VERTICAL SEPARATION OF 18-INCHES.
- 11. IF ANY EXISTING STRUCTURES TO REMAIN ARE DAMAGED DURING CONSTRUCTION IT SHALL BE THE CONTRACTORS RESPONSIBILITY TO REPAIR AND/OR REPLACE THE EXISTING STRUCTURE AS NECESSARY TO RETURN IT TO EXISTING CONDITIONS OR BETTER.
- 12. ALL STORM PIPE ENTERING STRUCTURES SHALL BE GASKETED AND/OR GROUTED TO ASSURE CONNECTION AT STRUCTURE IS WATERTIGHT UNLESS OTHERWISE STATED BY CITY AND STATE DESIGN STANDARDS AND SPECIFICATIONS.
- 13. UNLESS OTHERWISE STATED IN CITY AND STATE DESIGN STANDARDS AND SPECIFICATIONS, ALL STORM SEWER MANHOLES IN PAVED AREAS SHALL BE FLUSH WITH PAVEMENT, AND SHALL HAVE TRAFFIC BEARING RING & COVERS. MANHOLES IN UNPAVED AREAS SHALL BE 6" ABOVE FINISH GRADE. LIDS SHALL BE LABELED "STORM SEWER". EXISTING CASTINGS AND STRUCTURES WITHIN PROJECT LIMITS SHALL BE ADJUSTED TO MEET THESE CONDITIONS AND THE PROPOSED FINISHED GRADE.
- 14. TOPOGRAPHIC INFORMATION IS TAKEN FROM A TOPOGRAPHIC SURVEY BY LAND SURVEYORS. IF THE CONTRACTOR DOES NOT ACCEPT EXISTING TOPOGRAPHY AS SHOWN ON THE PLANS, WITHOUT EXCEPTION, THEN THE CONTRACTOR SHALL SUPPLY, AT THEIR EXPENSE, A TOPOGRAPHIC SURVEY BY A REGISTERED LAND SURVEYOR TO THE OWNER FOR REVIEW.
- 15. CONSTRUCTION SHALL COMPLY WITH ALL APPLICABLE GOVERNING CODES AND BE CONSTRUCTED TO
- 16. ALL STORM STRUCTURES SHALL HAVE A SMOOTH UNIFORM POURED MORTAR FROM INVERT IN TO INVERT
- 17. ROOF DRAINS SHALL BE CONNECTED TO STORM SEWER BY PREFABRICATED WYES OR AT STORM STRUCTURES. ROOF DRAINS AND TRUCK WELL DRAIN SHALL RUN AT A MINIMUM 2.0% SLOPE, UNLESS NOTED OTHERWISE, AND TIE IN AT THE CENTERLINE OF THE STORM MAIN.
- 18. PROVIDE INSULATION OF UNDERGROUND ROOF DRAINS AND SANITARY SEWER SERVICES IF ADEQUATE FROST DEPTH CANNOT BE PROVIDED.
- 19. THE CONTRACTOR SHALL PROTECT EXISTING UNDERGROUND UTILITIES AND APPURTENANCES THAT ARE TO REMAIN FROM DAMAGE DURING CONSTRUCTION OPERATIONS.
- 20. THE LOCATION OF EXISTING UTILITIES, STORM DRAINAGE STRUCTURES AND OTHER ABOVE AND BELOW-GRADE IMPROVEMENTS ARE APPROXIMATE AS SHOWN. IT IS THE CONTRACTOR'S RESPONSIBILITY TO DETERMINE THE EXACT LOCATION, SIZE AND INVERT ELEVATIONS OF EACH PRIOR TO THE START OF CONSTRUCTION.
- 21. A MINIMUM SEPARATION OF 5-FEET IS REQUIRED BETWEEN UNDERGROUND UTILITIES AND TREES UNLESS A ROOT BARRIER IS UTILIZED.
- 22. GAS, PHONE AND ELECTRIC SERVICES SHOWN FOR INFORMATIONAL PURPOSES ONLY. DRY UTILITY COMPANIES MAY ALTER THE DESIGN LAYOUT DURING THEIR REVIEW. CONTRACTOR TO COORDINATE FINAL DESIGN AND INSTALLATION WITH UTILITY COMPANIES.
- 23. COORDINATE UTILITY INSTALLATION WITH IRRIGATION DESIGN AND INSTALLATION.
- 24. ALL DIMENSIONS ARE TO FLOW LINE OF CURB UNLESS OTHERWISE NOTED. PERIMETER WALL DIMENSIONS ARE TO INSIDE WALL FACE. REFERENCE ARCHITECTURAL PLANS FOR EXACT WALL WIDTH AND
- 25. REFERENCE ARCHITECTURAL PLANS (BY OTHERS) FOR EXACT BUILDING DIMENSIONS, MATERIALS
- 26. REFERENCE M.E.P. PLANS (BY OTHERS) FOR MECHANICAL EQUIPMENT DIMENSIONS AND SPECIFICATIONS.
- 27. CONTRACTOR SHALL REFERENCE STRUCTURAL PLANS (BY OTHERS) FOR FOOTING AND FOUNDATION PAD PREPARATION SPECIFICATIONS.
- COMMUNICATIONS SERVICES AND SITE LIGHTING LAYOUT.

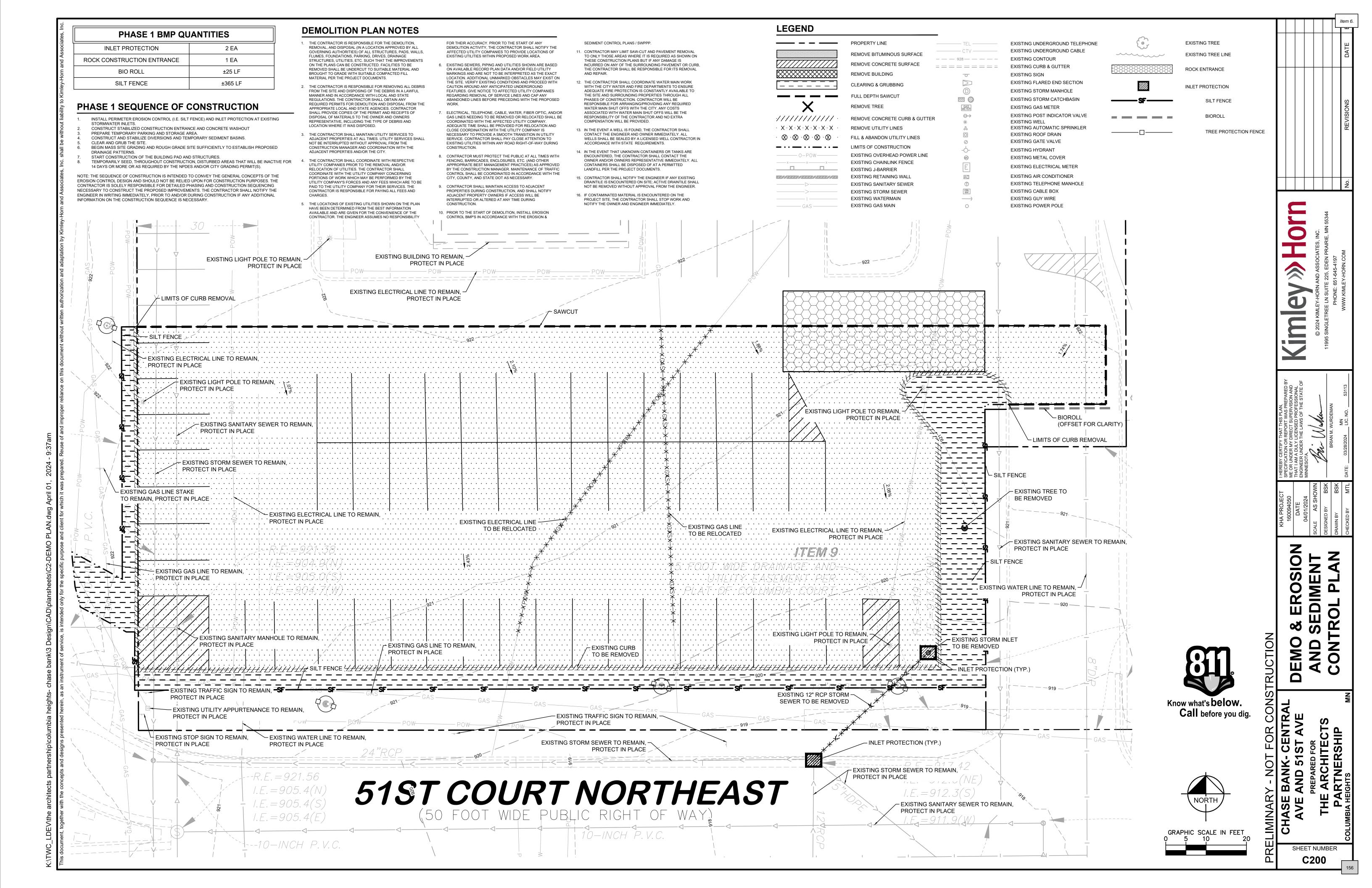
O Ш

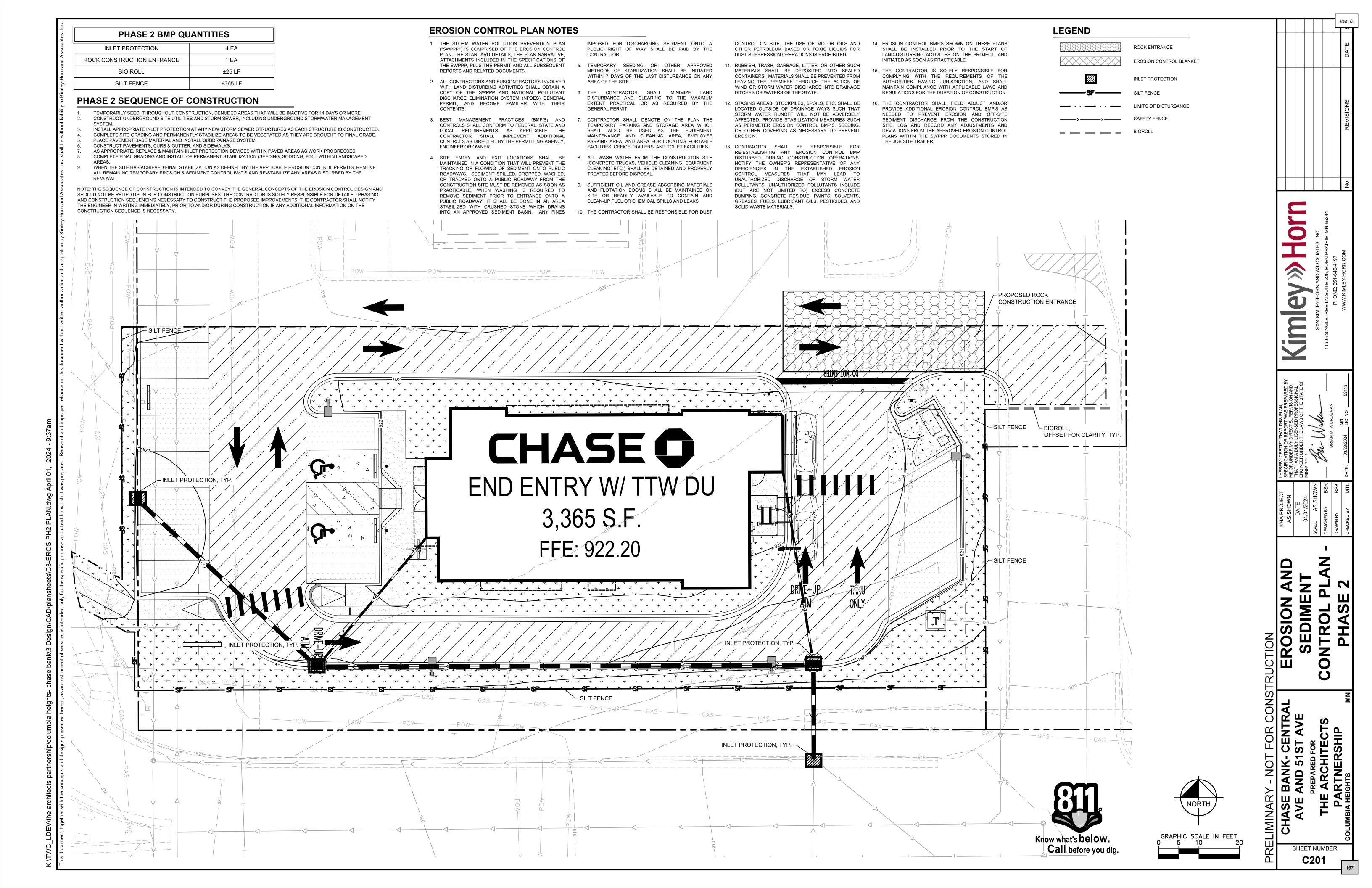
Ш

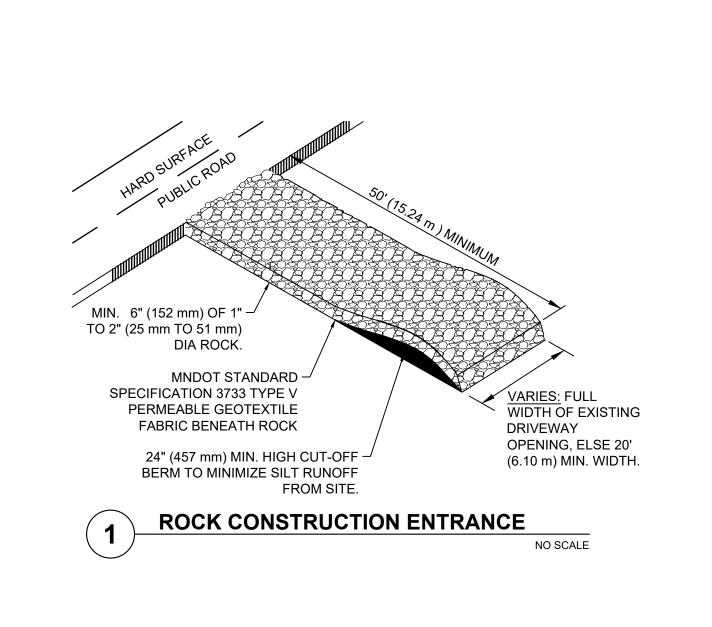
 $\mathbf{m}$ 1<u>0</u> >

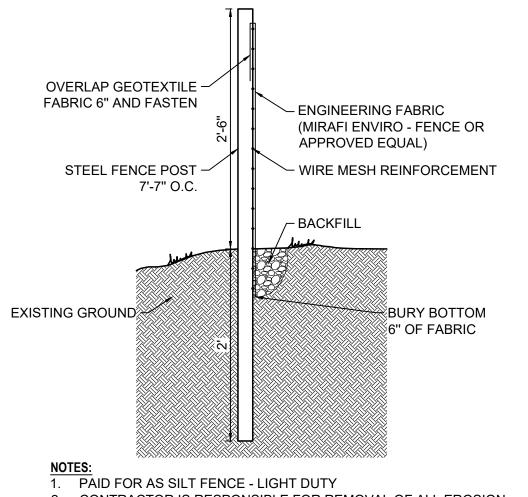
SHEET NUMBER C100

28. CONTRACTOR SHALL REFERENCE M.E.P PLANS (BY OTHERS) FOR ROUTING OF PROPOSED ELECTRICAL &



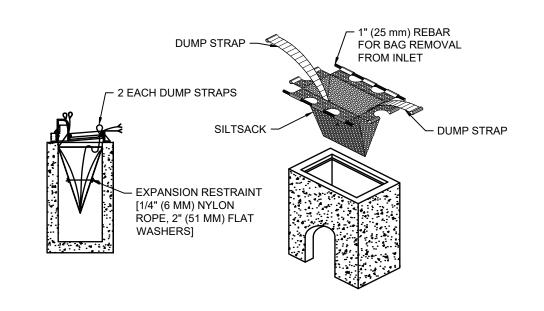




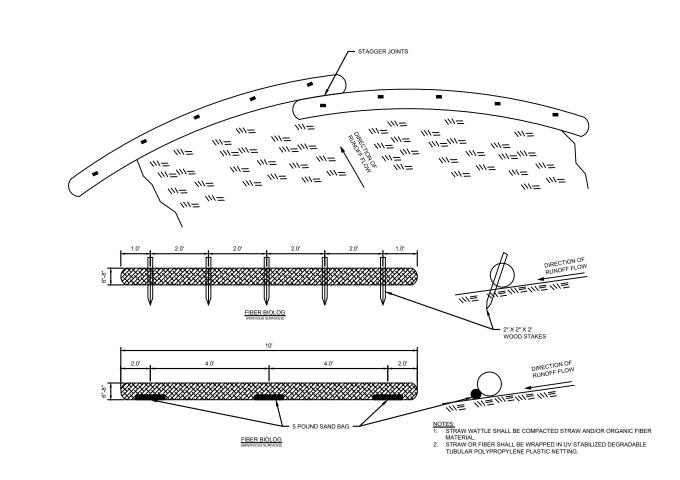


2. CONTRACTOR IS RESPONSIBLE FOR REMOVAL OF ALL EROSION CONTROL MATERIALS FOLLOWING TURF ESTABLISHMENT

SILT FENCE



**INLET PROTECTION - SEDIMENT FILTER SACK** NO SCALE



SCALE: NTS

BIOROLL

PROVIDE FENCE AROUND CRITICAL ROOT ZONE OF TREE. FENCE SHALL BE PLACED IN A CIRCLE WITH A RADIUS OF 1' PER 1" DIAMETER OF THE TREE MEASURED AT 4.5' ABOVE GROUND FOR INDIVIDUAL TREES OR STANDS OF TREES. TREE PROTECTION

NO SCALE



TREE PROTECTION

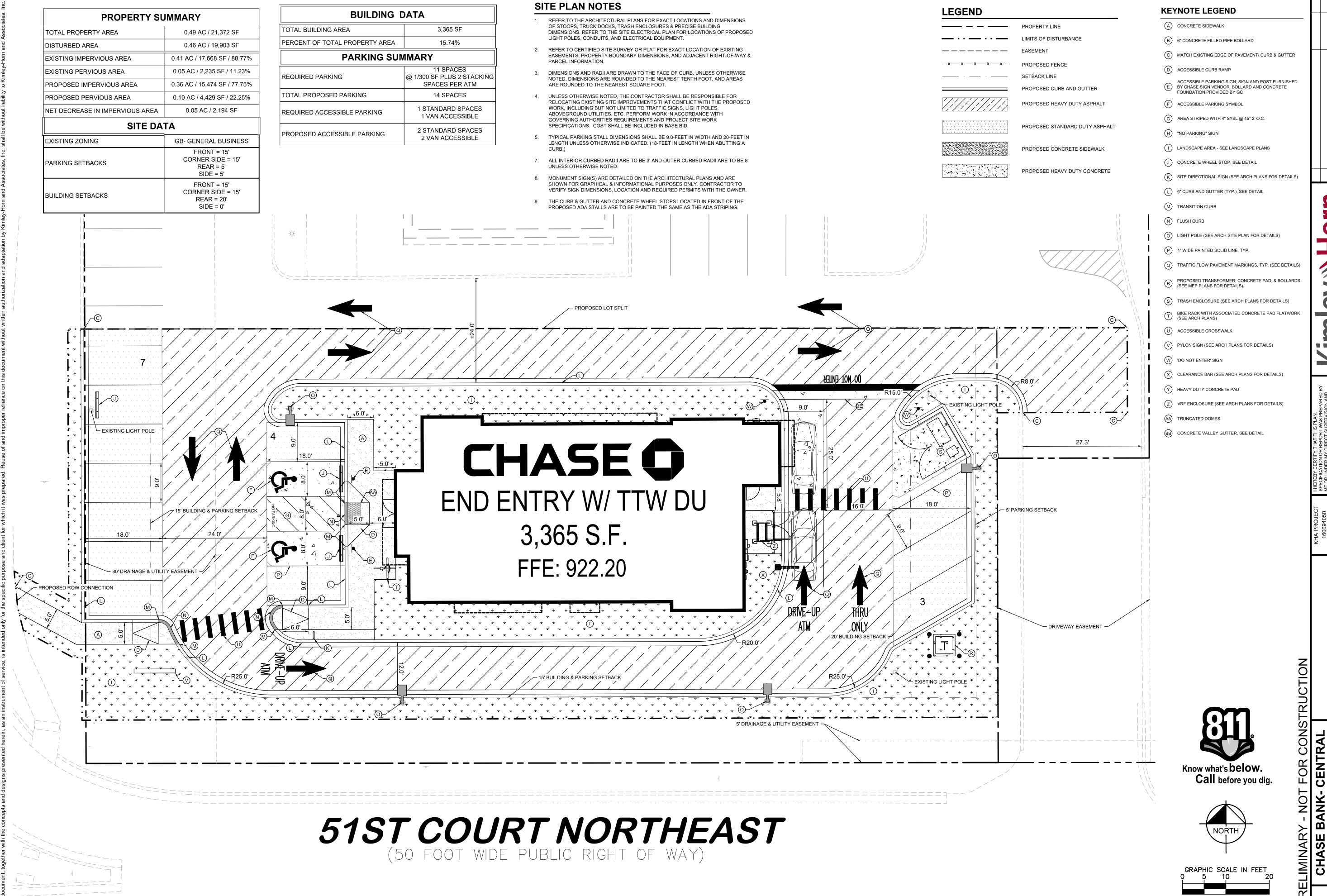
SHEET NUMBER C202

N.T.S. SCALE: NTS

- 4' HIGH WOODEN SNOW FENCE W/ STEEL POST 10' O.C.

TOPSOIL

MINERAL SOIL



SPECIFICATION OR REPO ME OR UNDER MY DIREC THAT I AM A DULY LICENS THAT I AM A DULY LICENS ENGINEER UNDER THE LA MINNESOTA.

SCALE AS SHOWN
DESIGNED BY BSK
DRAWN BY BSK

E PLAN

SITE PLA

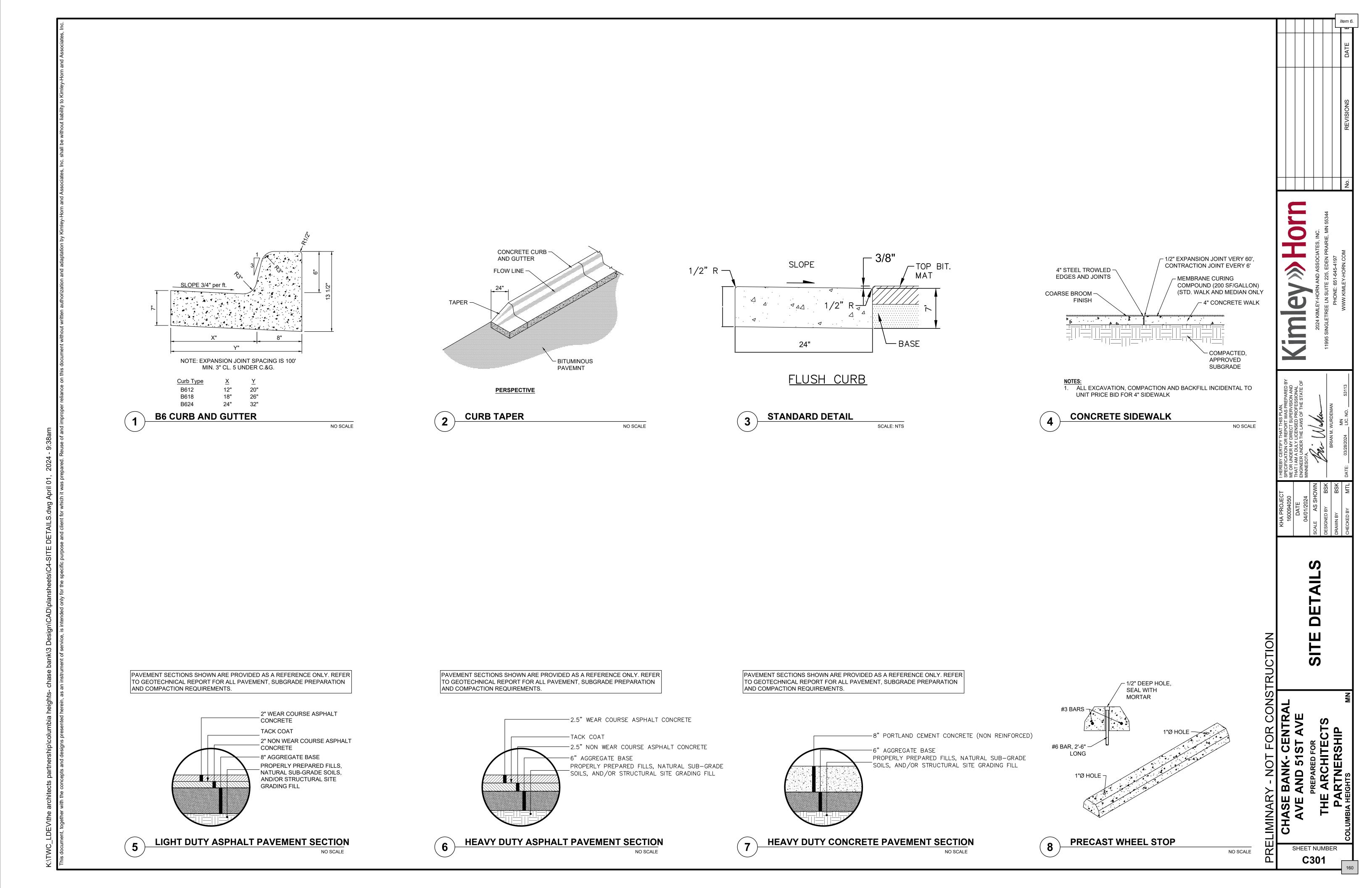
ANK- CENTRAL

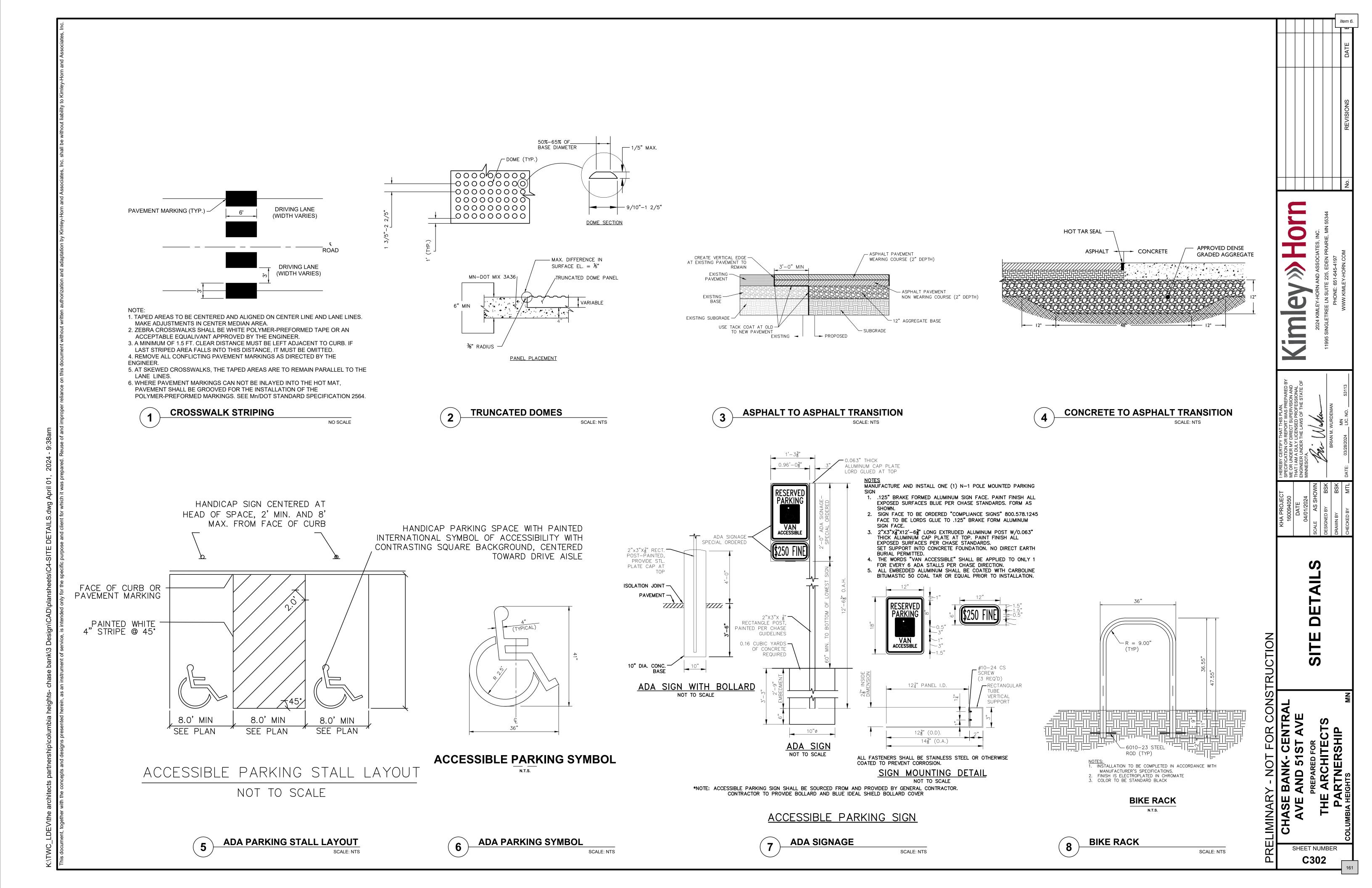
ND 51ST AVE

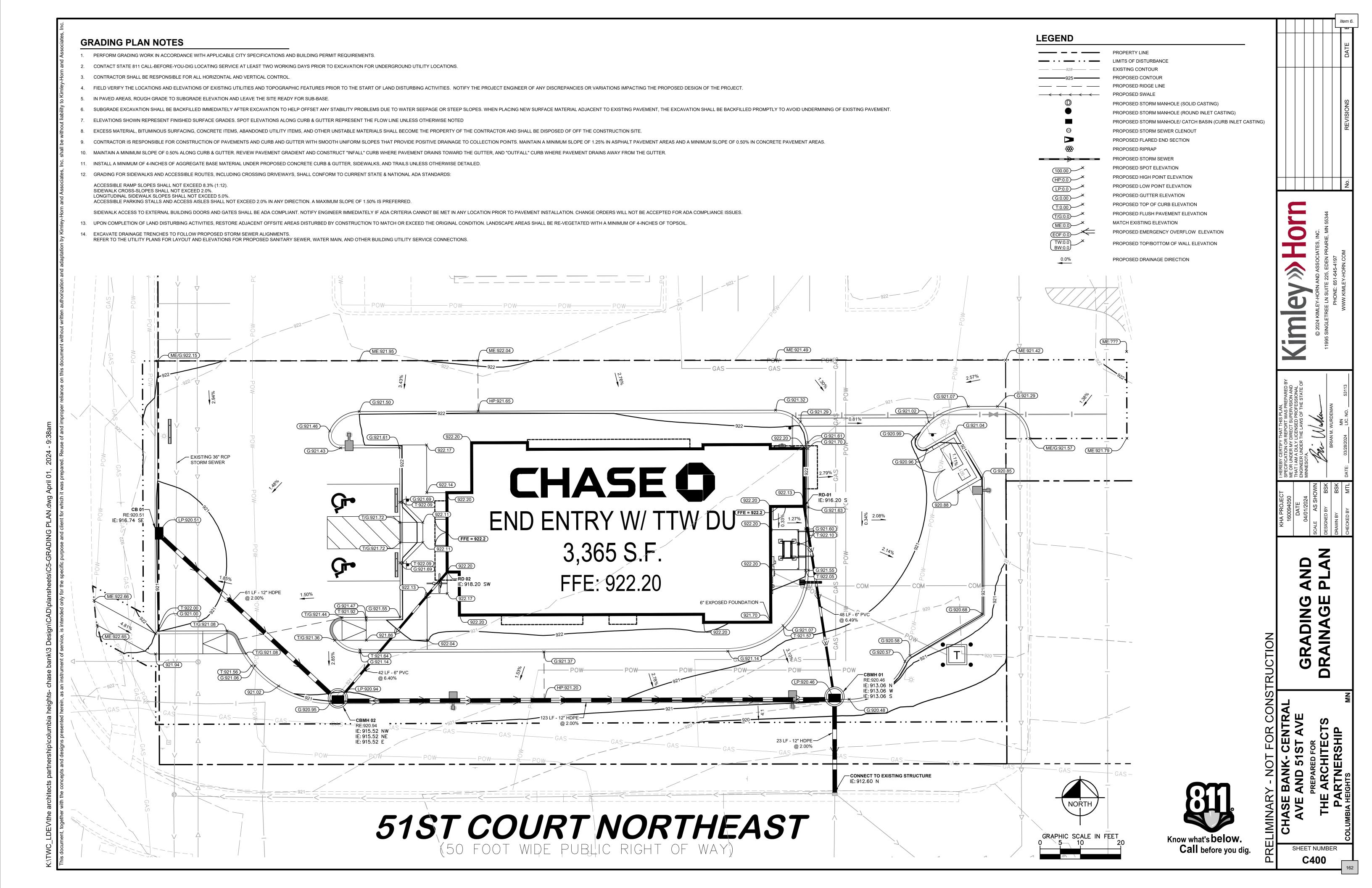
EPARED FOR

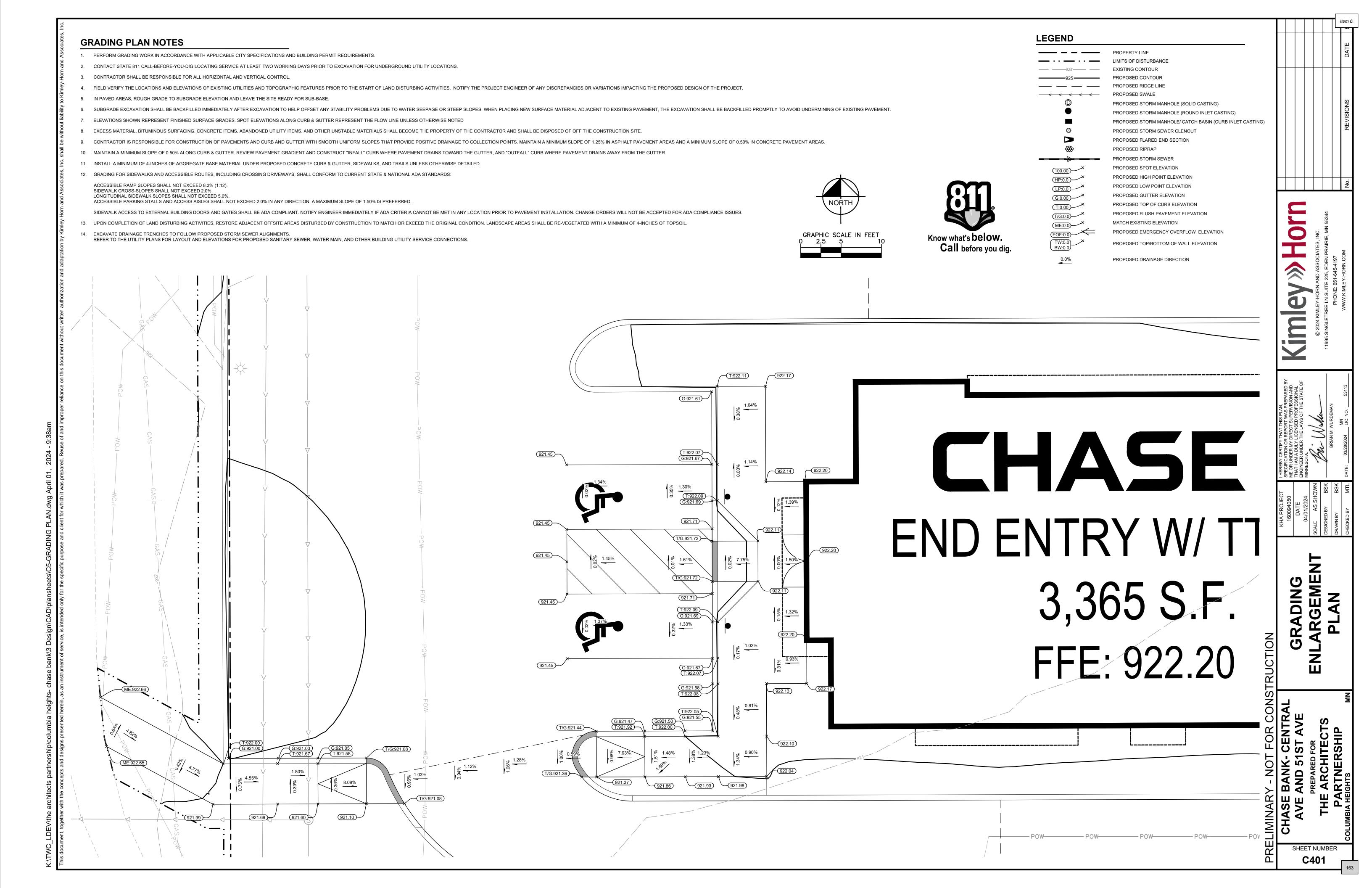
AVE AND 51
PREPARED I

EET NUMBER









PAVEMENT (SEE SITE — PLAN AND PAVEMENT \_\_EDGE OF PAVEMENT SECTION DETAILS) REFER TO PAVEMENT SECTIONS) 3" GRANULAR
BEDDING PORTLAND CEMENT —/ CONCRETE

NOTE: THE CROSS SLOPE OF THE GUTTER SHALL MATCH THE CROSS SLOPE OF THE ADJACENT PAVEMENT. 24" CONCRETE VALLEY GUTTER

SCALE: NTS

**DETAILS** 

GRADING

PRELIMINARY - NOT FOR CONSTRUCTION

CHASE BANK - CENTRAL

AVE AND 51ST AVE

AVE AND 51ST AVE

PREPARED FOR

THE ARCHITECTS

THE ARCHITECTS

PARTNERSHIP

COLUMBIA HEIGHTS

MIN

COLUMBIA HEIGHTS

MIN

THE ARCHITECTS

THE ARCHITECTS

REPARED FOR

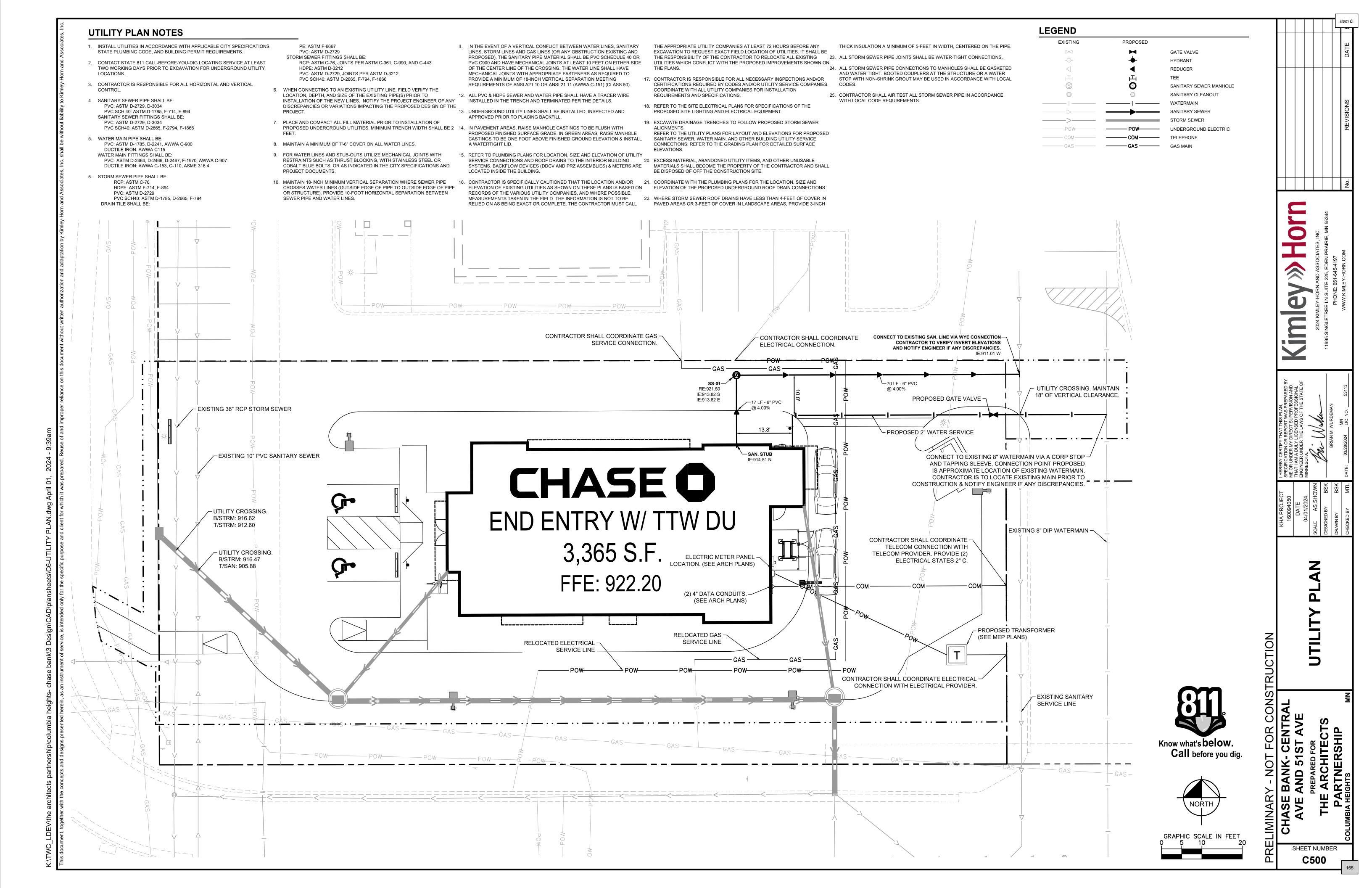
COLUMBIA HEIGHTS

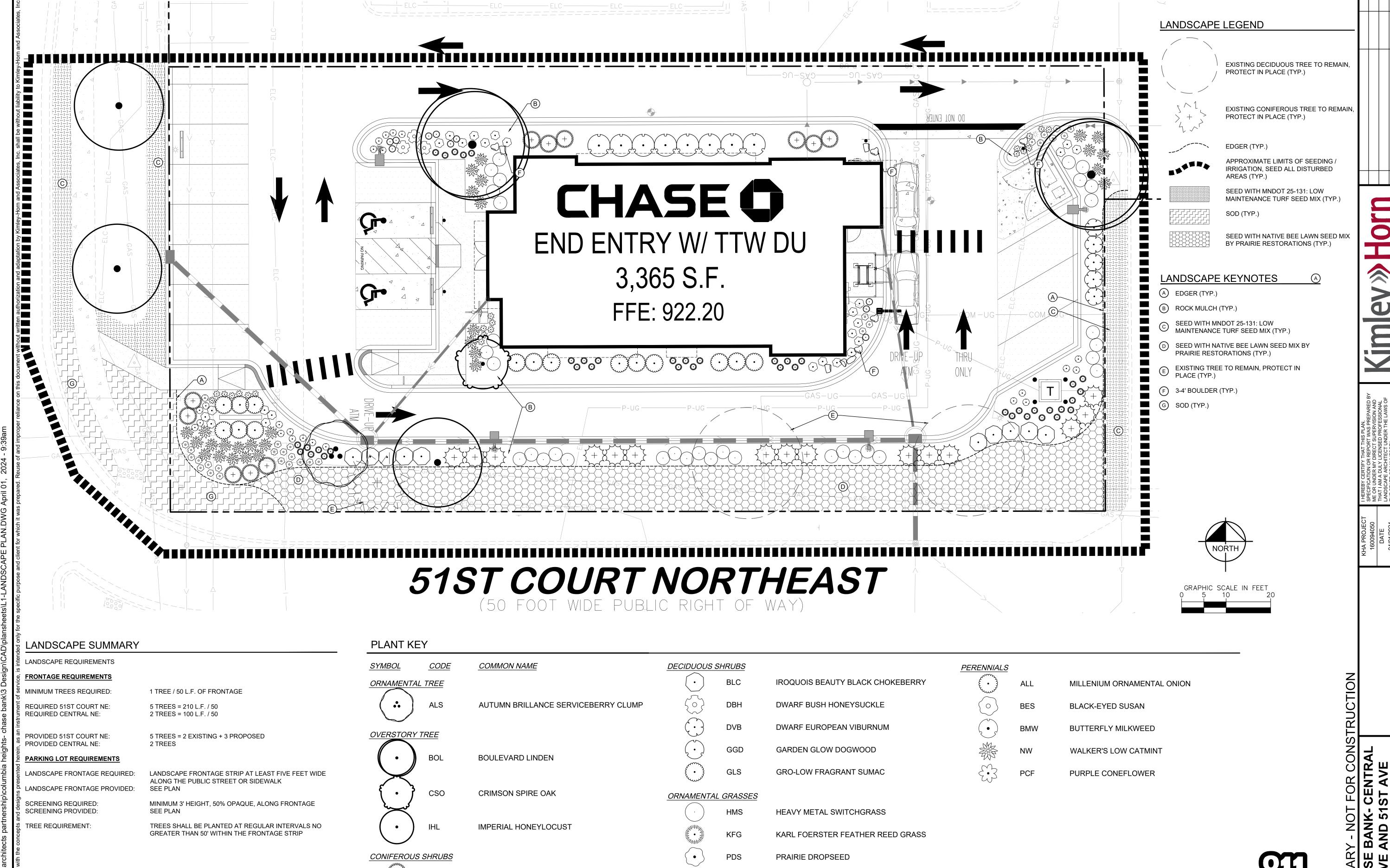
MIN

THE ARCHITECTS

THE

C502





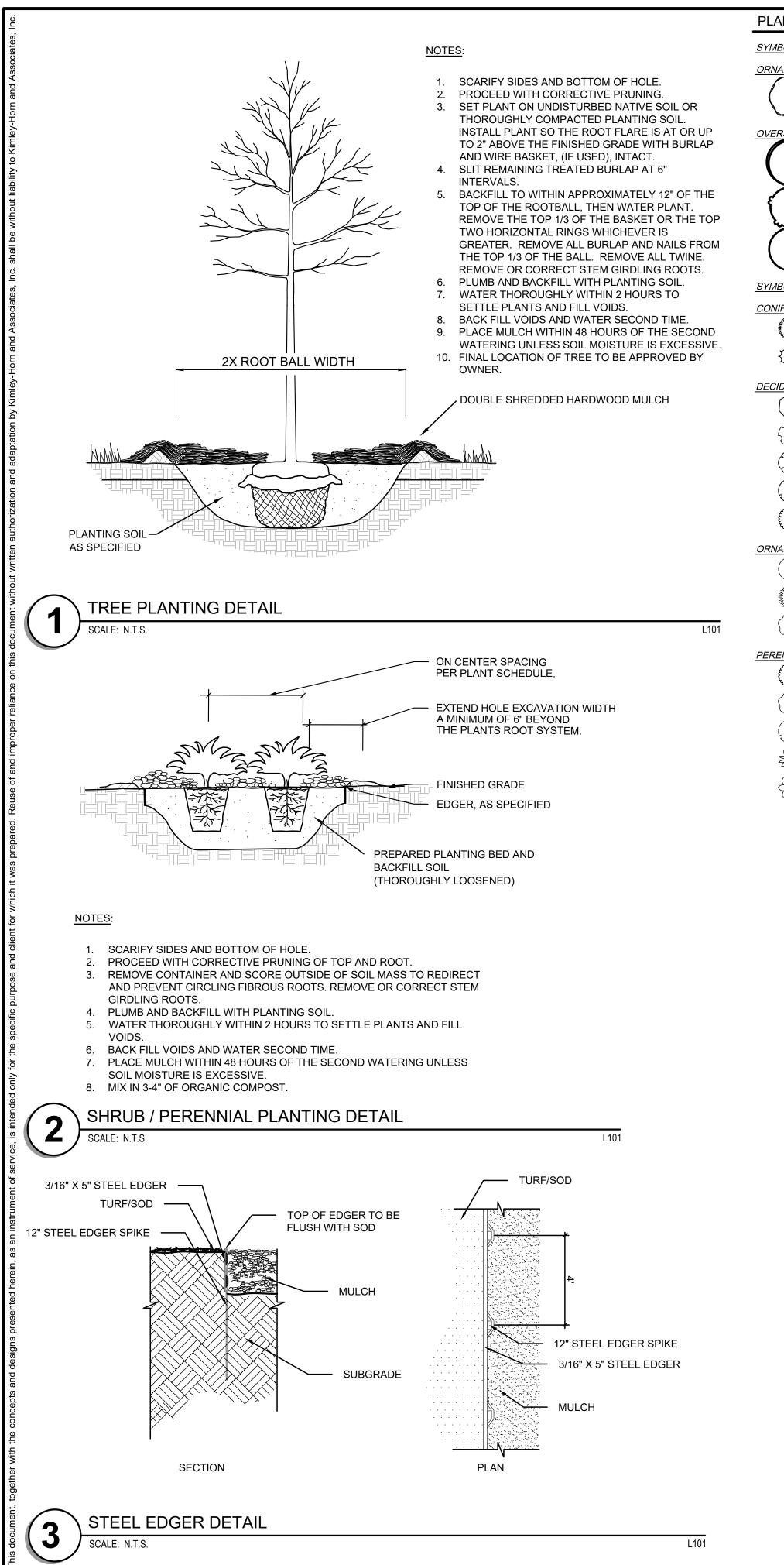
GREY OWL JUNIPER

**SEA GREEN JUNIPER** 

Call before you dig.

NOTE: SEE SHEET L101 FOR FULL PLANT SCHEDULE

SHEET NUMBER



#### PLANT SCHEDULE <u>SYMBOL</u> <u>CODE</u> COMMON NAME BOTANICAL NAME **CONTAINER** CAL/SIZE ORNAMENTAL TREE AUTUMN BRILLANCE SERVICEBERRY CLUMP AMELANCHIER X GRANDIFLORA `AUTUMN BRILLANCE` B & B ALS 6` HT. 2.5" CAL. BOL BOULEVARD LINDEN TILIA AMERICANA 'BOULEVARD' B & B CSO CRIMSON SPIRE OAK QUERCUS ROBUR X ALBA `CRIMSCHMIDT B & B 2.5" CAL. IMPERIAL HONEYLOCUST GLEDITSIA TRIACANTHOS VAR. INERMIS 'IMPERIAL' 2.5" CAL. <u>SYMBOL</u> <u>CODE</u> COMMON NAME CONTAINER <u>SPACING</u> <u>BOTANICAL NAME</u> CONIFEROUS SHRUBS GOJ GREY OWL JUNIPER JUNIPERUS VIRGINIANA 'GREY OWL' #5 CONT. 4` O.C. SGJ SEA GREEN JUNIPER JUNIPERUS CHINENSIS 'SEA GREEN' #5 CONT. 5` O.C. ARONIA MELANOCARPA 'IROQUOIS BEAUTY' TM IROQUOIS BEAUTY BLACK CHOKEBERRY #5 CONT. 4` O.C. BLC DWARF BUSH HONEYSUCKLE 3` O.C. DIERVILLA LONICERA #5 CONT. 4` O.C. DVB DWARF EUROPEAN VIBURNUM VIBURNUM OPULUS 'NANUM' #5 CONT. GGD 5` O.C. GARDEN GLOW DOGWOOD CORNUS HESSEI 'GARDEN GLOW' #5 CONT. GLS RHUS AROMATICA 'GRO-LOW' 4` O.C. GRO-LOW FRAGRANT SUMAC #5 CONT. ORNAMENTAL GRASSES 3` O.C. HEAVY METAL SWITCHGRASS PANICUM VIRGATUM 'HEAVY METAL' #1 CONT. KARL FOERSTER FEATHER REED GRASS CALAMAGROSTIS X ACUTIFLORA 'KARL FOERSTER' #1 CONT 18" O.C. PRAIRIE DROPSEED SPOROBOLUS HETEROLEPIS #1 CONT. 24" O.C. MILLENIUM ORNAMENTAL ONION ALLIUM X 'MILLENIUM' #1 CONT. 1.5` O.C. BES BLACK-EYED SUSAN RUDBECKIA FULGIDA 'GOLDSTURM' #1 CONT. 18" O.C. 29 **ASCLEPIAS TUBEROSA** 24" O.C. BUTTERFLY MILKWEED #1 CONT. NW WALKER'S LOW CATMINT NEPETA X 'WALKER'S LOW' #1 CONT. 18" O.C.

ECHINACEA PURPUREA

PCF

PURPLE CONEFLOWER

LANDSCAPE NOTES

## PI ANTIN

- 1. CONTACT COMMON GROUND ALLIANCE AT 811 OR CALL811.COM TO VERIFY LOCATIONS OF ALL UNDERGROUND UTILITIES PRIOR TO INSTALLATION OF ANY PLANTS OR LANDSCAPE MATERIAL.
- 2. ACTUAL LOCATION OF PLANT MATERIAL IS SUBJECT TO FIELD AND SITE CONDITIONS.
- 3. NO PLANTING WILL BE INSTALLED UNTIL ALL GRADING AND CONSTRUCTION HAS BEEN COMPLETED IN THE IMMEDIATE AREA.
- 4. ALL SUBSTITUTIONS MUST BE APPROVED BY THE LANDSCAPE ARCHITECT PRIOR TO SUBMISSION OF ANY BID AND/OR QUOTE BY THE LANDSCAPE CONTRACTOR.
- PROVIDE TWO YEAR GUARANTEE OF ALL PLANT MATERIALS. THE GUARANTEE BEGINS ON THE DATE OF THE LANDSCAPE ARCHITECT'S OR OWNER'S WRITTEN ACCEPTANCE OF THE INITIAL PLANTING. REPLACEMENT PLANT MATERIAL SHALL HAVE A ONE YEAR GUARANTEE COMMENCING UPON PLANTING.
- 6. ALL PLANTS TO BE SPECIMEN GRADE, MINNESOTA-GROWN AND/OR HARDY. SPECIMEN GRADE SHALL ADHERE
- TO, BUT IS NOT LIMITED BY, THE FOLLOWING STANDARDS:
  ALL PLANTS SHALL BE FREE FROM DISEASE, PESTS, WOUNDS, SCARS, ETC.
  - ALL PLANTS SHALL BE FREE FROM DISEASE, PESTS, WOUNDS, SCARS, ETC.
    ALL PLANTS SHALL BE FREE FROM NOTICEABLE GAPS, HOLES, OR DEFORMITIES.
  - ALL PLANTS SHALL BE FREE FROM BROKEN OR DEAD BRANCHES.
    ALL PLANTS SHALL HAVE HEAVY, HEALTHY BRANCHING AND LEAFING.
  - CONIFEROUS TREES SHALL HAVE AN ESTABLISHED MAIN LEADER AND A HEIGHT TO WIDTH RATIO OF NO LESS THAN 5:3.
  - PLANTS TO MEET AMERICAN STANDARD FOR NURSERY STOCK (ANSI Z60.1-2014 OR MOST CURRENT VERSION) REQUIREMENTS FOR SIZE AND TYPE SPECIFIED.
- PLANTS TO BE INSTALLED AS PER MNLA & ANSI STANDARD PLANTING PRACTICES.
- 9. INSTALL PLANTS BY PLANT INSTALLATION PERIOD INFORMATION IN THE LATEST STANDARD PLANTING DETAILS FROM MNDOT. PLANTINGS BEFORE OR AFTER THESE DATES ARE DONE AT RISK.
- 10. PLANTS SHALL BE IMMEDIATELY PLANTED UPON ARRIVAL AT SITE. PROPERLY HEEL-IN MATERIALS IF NECESSARY; TEMPORARY ONLY.
- 11. PRIOR TO PLANTING, FIELD VERIFY THAT THE ROOT COLLAR/ROOT FLARE IS LOCATED AT THE TOP OF THE BALLED & BURLAP TREE. IF THIS IS NOT THE CASE, SOIL SHALL BE REMOVED DOWN TO THE ROOT COLLAR/ROOT FLARE. WHEN THE BALLED & BURLAP TREE IS PLANTED, THE ROOT COLLAR/ROOT FLARE SHALL BE EVEN OR SLIGHTLY ABOVE FINISHED GRADE.
- 12. OPEN TOP OF BURLAP ON BB MATERIALS; REMOVE POT ON POTTED PLANTS; SPLIT AND BREAK APART PEAT POTS
- 13. PRUNE PLANTS AS NECESSARY PER STANDARD NURSERY PRACTICE AND TO CORRECT POOR BRANCHING OF EXISTING AND PROPOSED TREES.
- 14. WRAP ALL SMOOTH-BARKED TREES FASTEN TOP AND BOTTOM. REMOVE BY APRIL 1ST.
- 15. STAKING OF TREES AS REQUIRED; REPOSITION, PLUMB AND STAKE IF NOT PLUMB AFTER ONE YEAR.

# SOIL

- 16. THE NEED FOR SOIL AMENDMENTS SHALL BE DETERMINED UPON SITE SOIL CONDITIONS PRIOR TO PLANTING. LANDSCAPE CONTRACTOR SHALL NOTIFY LANDSCAPE ARCHITECT FOR THE NEED OF ANY SOIL AMENDMENTS.
- 17. BACKFILL SOIL AND TOPSOIL TO ADHERE TO MNDOT STANDARD SPECIFICATION 3877 (LOAM TOPSOIL BORROW) AND TO BE EXISTING TOP SOIL FROM SITE FREE OF ROOTS, ROCKS LARGER THAN ONE INCH, SUBSOIL DEBRIS, AND LARGE WEEDS UNLESS SPECIFIED OTHERWISE. MINIMUM 4" DEPTH TOPSOIL FOR ALL LAWN GRASS AREAS AND 12" DEPTH TOPSOIL FOR TREE, SHRUBS, AND PERENNIALS.

# <u>MULCH</u>

#1 CONT.

18" O.C.

MULCH TO BE AT ALL TREE, SHRUB, PERENNIAL, AND MAINTENANCE AREAS. ROCK MULCH TO BE RIVER ROCK, 1 1/2" DIAMETER, AT MINIMUM 3" DEPTH, OR APPROVED EQUAL. APPLY PREMENEGRENT HERBICIDE PRIOR TO MULCH PLACEMENT PER MANUFACTURER RECOMMENDATIONS, USE PREEN OR PRE-APPROVED EQUAL. ROCK MULCH TO BE ON COMMERCIAL GRADE FILTER FABRIC, BY TYPAR, OR APPROVED EQUAL WITH NO EXPOSURE. MULCH AND FABRIC TO BE APPROVED BY OWNER PRIOR TO INSTALLATION. MULCH TO MATCH EXISTING CONDITIONS (WHERE APPLICABLE).

# **EDGER**

19. EDGING TO BE COMMERCIAL GRADE COL-MET (OR EQUAL) STEEL EDGING; 3/16" THICK x 5" TALL, COLOR BLACK, OR SPADED EDGE, AS INDICATED. STEEL EDGING SHALL BE PLACED WITH SMOOTH CURVES AND STAKED WITH METAL SPIKES NO GREATER THAN 4 FOOT ON CENTER WITH TOP OF EDGER AT GRADE, FOR MOWERS TO CUT ABOVE WITHOUT DAMAGE. UTILIZE CURBS AND SIDEWALKS FOR EDGING WHERE POSSIBLE. WHERE EDGING TERMINATES AT A SIDEWALK, BEVEL OR RECESS ENDS TO PREVENT TRIP HAZARD. SPADED EDGE TO PROVIDE V-SHAPED DEPTH AND WIDTH TO CREATE SEPARATION BETWEEN MULCH AND GRASS. INDIVIDUAL TREE, SHRUB, OR RAIN-GARDEN BEDS TO BE SPADED EDGE, UNLESS NOTED OTHERWISE. EDGING TO MATCH EXISTING CONDITIONS (WHERE APPLICABLE).

# SEED/SOD

20. ALL DISTURBED AREAS TO BE SEEDED, UNLESS OTHERWISE NOTED. ALL TOPSOIL AREAS TO BE RAKED TO REMOVE DEBRIS AND ENSURE DRAINAGE. SLOPES OF 3:1 OR GREATER SHALL BE STAKED. SEED AS SPECIFIED, PER MNDOT SPECIFICATIONS AND SUPPLIER/MANUFACTURER RECOMMENDATIONS. IF NOT INDICATED ON LANDSCAPE PLAN, SEE EROSION CONTROL PLAN.

# IRRIGATION

20. PROVIDE PROVIDE IRRIGATION TO ALL PLANTED AREAS ON SITE. IRRIGATION SYSTEM TO BE DESIGN/BUILD BY LANDSCAPE CONTRACTOR. PROVIDE SHOP DRAWINGS TO CONSULTANT FOR APPROVAL PRIOR TO INSTALLATION OF IRRIGATION SYSTEM. CONTRACTOR TO PROVIDE OPERATION MANUALS, AS-BUILT PLANS, AND NORMAL PROGRAMMING. SYSTEM TO BE WINTERIZED AND HAVE SPRING STARTUP DURING FIRST YEAR OF OPERATION. SYSTEM TO HAVE ONE-YEAR WARRANTY ON ALL PARTS AND LABOR. ALL INFORMATION ABOUT INSTALLATION AND SCHEDULING CAN BE OBTAINED FROM THE GENERAL CONTRACTOR.CONTROLLER TO BE, INTEGRATED FLOW FEATURES, WEATHER BASED INTERNET SERVICE INCLUDED, AND EPA WATERSENSE APPROVED. IRRIGATION SYSTEM TO INCLUDE SOIL SENSORS, 2 REQUIRED; ONE FOR SOD AREAS AND ONE FOR LANDSCAPE BED AREAS. REFER TO MANUFACTURERS GUIDELINES ON SOIL MOISTURE PER PLANT MATERIAL TYPE AND REGION. SYSTEM TO INCLUDE WIRED RAIN / FREEZE AND FLOW SENSOR. NATIVE SEED AREA TO BE ON A SEPARATE TEMPORARY ZONE TO IRRIGATE UNTIL ESTABLISHED OR PROVIDE QUICK COUPLERS FOR MANUAL / HAND WATERING. THE IRRIGATION SYSTEM SHALL BE INSTALLED AS PER MANUFACTURER'S SPECIFICATIONS. ZONE PARAMETERS: HEAD-TO-HEAD COVERAGE AND NO SPRAYING OVER WALKS. SEPARATE LAWN ZONES BY MICROCLIMATE- LAWN ON NORTH SIDE OF BUILDING VS LAWN ON SOUTH SIDE OF BUILDING, LAWN ON SLOPE VS LAWN ON LEVEL GRADE. LAWN AREAS TO HAVE MULTI-STREAM ROTARY SPRINKLERS/ SPRAYS/ ROTORS. SHRUB AND PERENNIAL BED AREAS TO HAVE DRIP. TREES IN LAWN AREA TO BE COVERED BY MULTI-STREAM ROTARY SPRINKLERS/ SPRAYS/ ROTORS. TREES IN SHRUBS / PERENNIAL BED AREA TO BE WATERED WITH DRIP IRRIGATION. PROVIDE MASTER VALVE. ALL IRRIGATION HEADS TO BE PRESSURE REGULATED. THE INTENT FOR THIS SYSTEM IS TO ESTABLISH PLANTS IN THEIR FIRST 3 GROWING SEASONS. WORK WITH OWNER ON PROGRAMMING SYSTEM TO ADJUST ONCE PLANTS ARE INITIALLY ESTABLISHED.

# ESTABLISHMENT

- 21. PROVIDE NECESSARY WATERING OF PLANT MATERIALS UNTIL THE PLANT IS FULLY ESTABLISHED OR IRRIGATION SYSTEM IS OPERATIONAL. OWNER WILL NOT PROVIDE WATER FOR CONTRACTOR.
- 22. REPAIR, REPLACE, OR PROVIDE SOD/SEED AS REQUIRED FOR ANY ROADWAY BOULEVARD AREAS ADJACENT TO THE SITE DISTURBED DURING CONSTRUCTION.

# WARRANTY

- 23. REPAIR ALL DAMAGE TO PROPERTY FROM PLANTING OPERATIONS AT NO COST TO OWNER.
- 24. MAINTAIN TREES, SHRUBS, SEED AND OTHER PLANTS UNTIL PROJECT COMPLETION, BUT IN NO CASE, LESS THAN FOLLOWING PERIOD; 1 YEAR AFTER PROJECT COMPLETION. MAINTAIN TREES, SHRUBS, SEED AND OTHER PLANTS BY PRUNING, CULTIVATING, AND WEEDING AS REQUIRED FOR HEALTHY GROWTH. RESTORE PLANTING SAUCERS. TIGHTEN AND REPAIR STAKE AND GUY SUPPORTS AND RESET TREES AND SHRUBS TO PROPER GRADES OR VERTICAL POSITION AS REQUIRED. RESTORE OR REPLACE DAMAGED WRAPPINGS. SPRAY AS REQUIRED TO KEEP TREES AND SHRUBS FREE OF INSECTS AND DISEASE. REPLENISH MULCH TO THE REQUIRED DEPTH. MAINTAIN LAWNS FOR 60 DAYS AFTER INSTALLING SOD INCLUDING MOWING WHEN SOD RECITES 4" IN HEIGHT. WEED PLANTING BEDS AND MULCH SAUCERS AT MINIMUM ONCE A MONTH DURING THE GROWING SEASON. PROVIDE A MONTHLY REPORT TO THE OWNER ON WEEDING AND OTHER MAINTENANCE RESPONSIBILITIES.
- 25. SEE ELECTRICAL PLANS FOR SITE LIGHTING.

No. REVISIONS DA

2024 KIMLEY-HORN AND ASSOCIATES, INC.
11995 SINGLETREE LN SUITE 225, EDEN PRAIRIE, MN 5534

SPECIFICATION OR REPORT WAS PREPARED BY
ME OR UNDER MY DIRECT SUPERVISION AND
THAT I AM A DULY LICENSED PROFESSIONAL
LANDSCAPE ARCHITECT UNDER THE LAWS OF
THE STATE OF MINNESOTA.

IN
RYAN A. HYLLESTED, PLA
KYAN A. HYLLESTED, PLA

SCALE AS SHOWN
DESIGNED BY CFK
DRAWN BY CFK

ANDSCAPE

SANK- CENTRAL
AND 51ST AVE
REPARED FOR

SHEET NUMBER

L101

S

C

Item 6.

664049

<u> </u>
No delinquent taxes and transfer entered; Certificate of Real Estate Value ( ) filed ( ) not required Certificate of Real Estate Value No
octivitate of iteal fistate value ivo.
January 25, 19 35
Charle & Legeline
County Auditor
by t(Qi
Deputy
STATE DEED TAX DUE HEREON: \$ 297.00

by County Auditor Deputy	
STATE DEED TAX DUE HEREON: \$ 297.00	
Date: As of August 30 , 19 84	(reserved for recording data)
FOR VALUABLE CONSIDERATION,FIRST_EDIT	, a <u>corporation</u> under the laws of
Minnesota , Grantor, hereby conveys a	and warrants to 5085 BUILDING PARTNERSHIP, Grantee, a
AnokaCounty	of <u>Ninnesota</u> , real property in , Minnesota, described as follows:
That part of Lot 1, Block 1, Columbia Court, Westerly of a line described as follows:	according to the recorded plat thereof, lying
seconds West, assumed basis for bearings, I to the point of beginning of the line to be 23 seconds East a distance of 236.51 feet; West a distance of 35.00 feet; thence South tance of 70.00 feet to a point on the south westerly from the southeast corner of said Together with an easement appurtenant for dri A attached hereto and incorporated nervinal together with all hereditaments and appurtenances belo Subject to a certain mortgage executed by C W. Ostlund, dated March 28, 1984, filed Apran original principal amount of \$233,552.20	
STATE OF MINNESOTA  COUNTY OF HENNEPIN ss.	Its
The foregoing was acknowledged before me this by	day of January, 1985,

MINNESOTA

MINNESOTA

MISSION Expires Nov. 14, 1989

MISSION Expires Nov. 14, 1989 DAVID J. VAN HOUSE STARY PUBLIC - MINNESOTA MENNEPIN COUNTY

NOTARIAL STAMP OR SEAL (OR OTHER TITLE OR RANK)

of First Edition, Inc.

under the laws of \_\_\_\_Ninnesota

THIS INSTRUMENT WAS DRAFTED BY (NAME AND ADDRESS):

GUSTAFSON & ADAMS, P.A. 7400 Metro Boulevard, Suite #411 Edina, Minnesota 55435 (612) 835-7277

, on behalf of the SIGNATURE OF PERSON TAKING ACKNOWLEDGMENT

Tax Statements for the real property described in this instrument should be sent to (Include name and address of Grantee):


corporation

Grantee: 5085 Building Partnership P.O. Box 24073 Edina, MN 55424

by Grantor in favor of George O. Holm and John W. Holm, dated May 18, 1984, filed May 24, 1984, as Document No. 643778, to secure an original principal amount of \$1,050,000.00, which mortgage Grantee hereby assumes and agrees to pay in accordance with its terms, up to an aggregate principal amount of \$850,000.00, plus accrued interest thereon.

City of Columbia Heights
Date: 1-11-85

By: La Main Plut



#### EXHIBIT A

Grantor does hereby grant to Grantee, and reserves unto itself, a nonexclusive mutual easement appurtenant for driveway purposes, both vehicular and pedestrian, over real property located in Anoka County, Minnesota, and legally described as follows:

The Westerly 35.00 feet of the Southerly 70.00 feet of the following described property:

That part of Lot 1, Block 1, Columbia Court, according to the recorded plat thereof, lying Easterly of a line described as follows:

Commencing at the northeast c rner of said Lot 1; thence 89 degrees 56 minutes 00 seconds West, assumed basis for bearings, 150.00 feet along the north line said Lot 1, to the point of beginning of the line described; thence South 0 degrees 31 minutes distance of 236.51 feet; thence seconds East a South 89 degrees 35 minutes 09 seconds West a distance of 35.00 feet; thence South O degrees 31 minutes 23 seconds East a distance of 70.00 feet to a point on the south line said Lot l, distant 185.00 feet westerly from southeast corner of said Lot 1, and said line there terminating.

STATE OF MINNESDIA, COUNTY OF ANOKA ment was filed in this office for record in the JAN 25 1985 A.D., 19 I hereby certify that the within instru-OFFICE OF COUNTY RECORDER

Mm, and was duly recorded 19:10 o'clock on the\_

in book

B

7/



WEST ELEVATION - PRIMARY PARKING



STORE FRONT COLOR: BLACK ANODIZED ALUM.



CLEAR GLASS



CAST STONE COLOR: FOUNDATION BORAL



METAL CANOPY & SUNSHADES COLOR: BLACK ANODIZED ALUM.



FIBER CEMENT COLOR: ASH NICHIHA



FIBER CEMENT COLOR: BARK NICHIHA




COPING CAP COLOR: BLACK ALUMINUM



ACM COLOR: CLEAR



COLUMN PAINT COLOR: "CLOUD WHITE" SHERWIN WILLIAMS



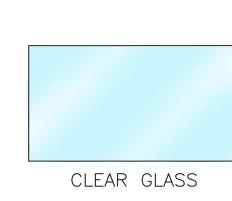
SOUTH ELEVATION



# Architect/Designer











CAST STONE COLOR: FOUNDATION BORAL










FIBER CEMENT COLOR: ASH NICHIHA

FIBER CEMENT COLOR: BARK NICHIHA





COPING CAP COLOR: BLACK ALUMINUM

COLOR: CLEAR

COLOR: "CLOUD WHITE" SHERWIN WILLIAMS

# EAST ELEVATION



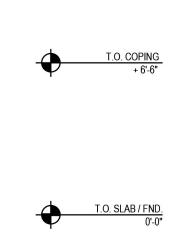
NORTH ELEVATION

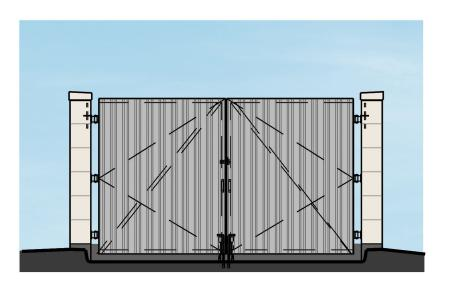
SCALE:  $\frac{1}{4}$ " = 1'

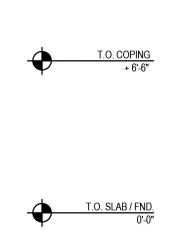


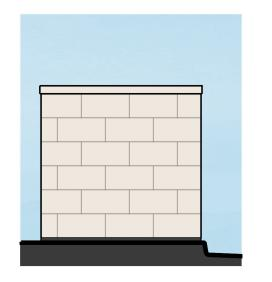


CAST STONE
COLOR: LIMESTONE
CORONADO WITH
STONE CAP

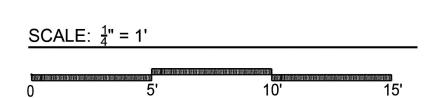




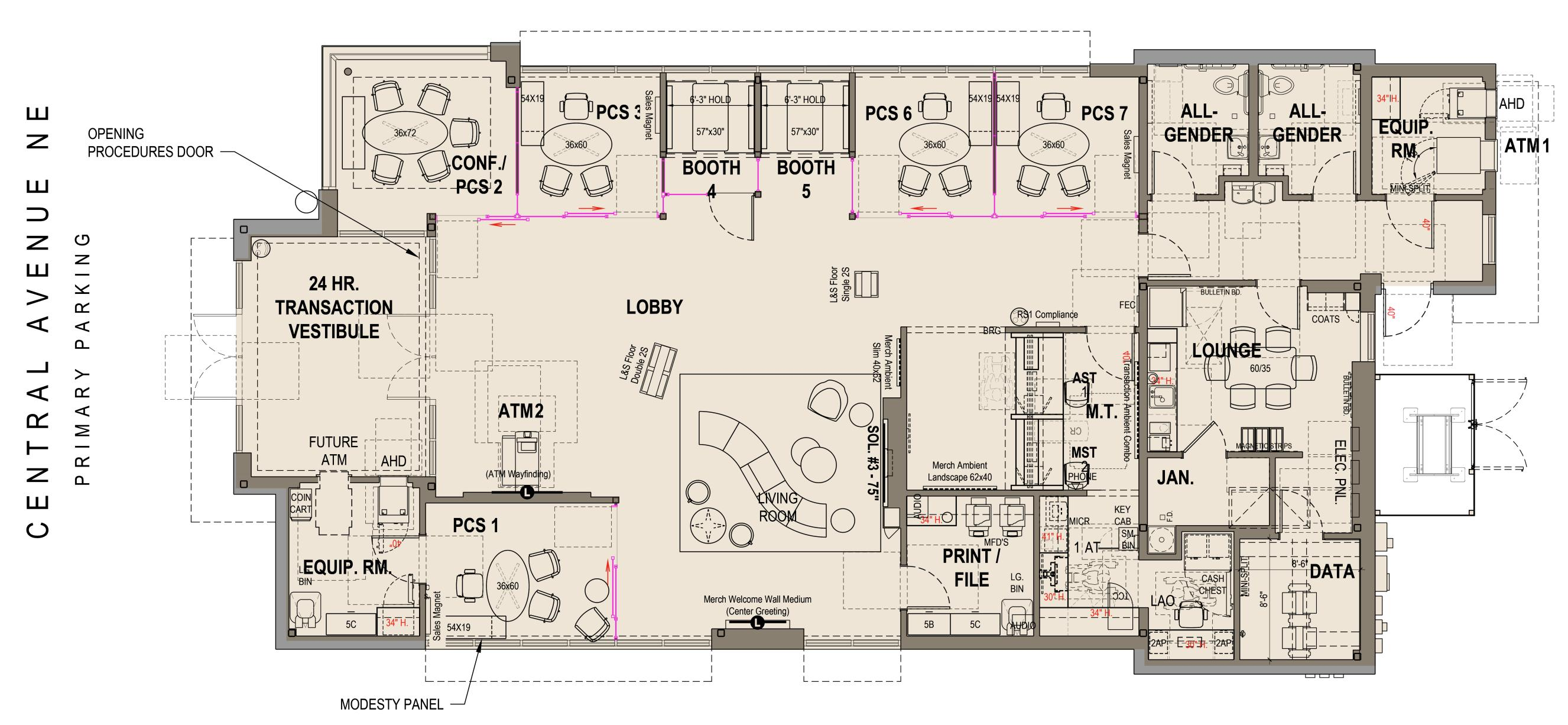


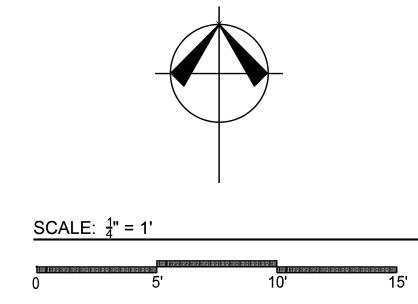


TRASH ENCLOSURE












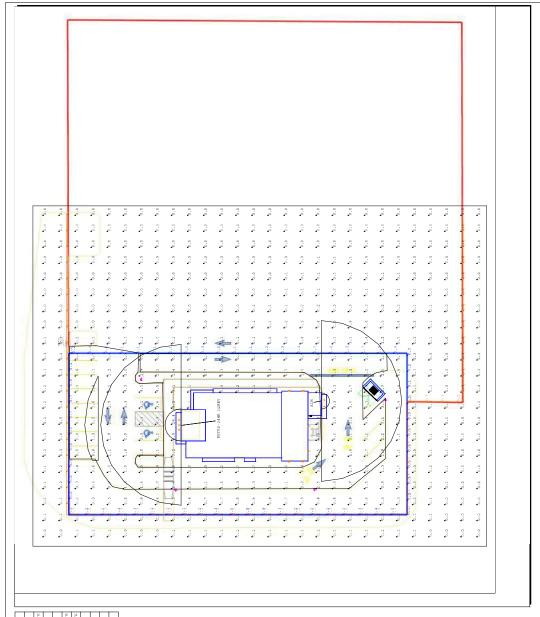


The Architects Partnership, Ltd. 200 South Michigan Avenue Chicago, IL 60604 t: 312.583.9800 f: 312.583.9890 TAP Project Number: 24023



03.29.2024

subjs < Abojourjat	sions		PHOTOMETRIC CALCULATIONS	of 1
.   Ιθμέινα > ειετέτεσα > επετάχ	# Date Comments	Drawn By: JJM Drawn By: Date:3/29/2024	LIGHTING LAYOUT	Page M



Part Number ot y Schedule Label

3.44

- PLIN COMPLIES WITH LOCAL LIGHTHG ORDINANCES
  THIS LIGHTRIGD ESSIGN IS BASED ON INFORMATION SUPPLIED BY OTHERS.
  CHANGES IN ELECTRICAL SUPPLY, AREA GEOMETRY AND OBJECTS WITHIN
  THE LIGHTED AREA MAY PRODOCE LILOMATINION VALUES DIFFERENT FROM
  THE PREDICTED RESULTS SHOWN ON THIS LANOOT.
  THIS PARSO ON ITS FILES THAT WERE LAB TESTED OR
  COMPUTER CREERAGED. ACTUAL RESULTS MAY VARY
  HI IS AN OVERALL MOURTING HEIGHT.



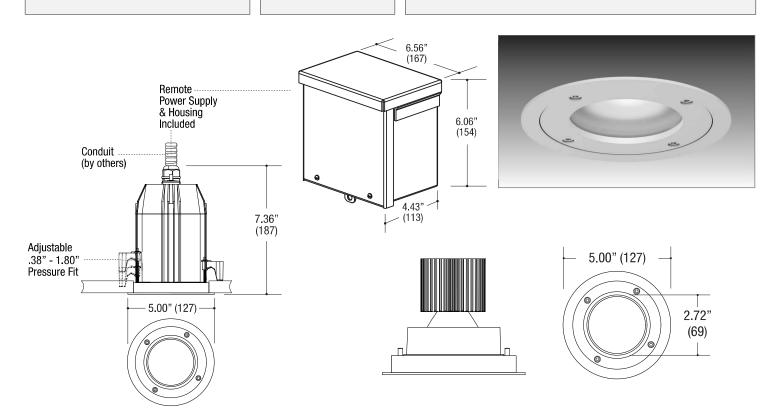
# **WET LOCATION - IP66**

LED

PROJECT

TYPE

CATALOG NUMBER



#### **DOWNLIGHT**

- Recessed fixed downlight
- Die-cast aluminum trim
- Powder coat finish

#### HOUSING

- Extruded aluminum central housing
- Powder coat finish
- Dust and water jet tight sealed
- Ceiling Cut-Out Ø4.65"

#### LED SOURCE

- Field-changeable optic
- 20W / 1670lm, 80CRI / 3000K

#### **ELECTRICAL**

- Remotely installed LED driver included
- Separated primary wiring compartment with power supply
- Double cable entry for through wiring
- Superpure aluminum reflector
- Dimmable

#### MOUNTING

- Swing out pressure fit mounting clips
- Adjustable up to 1.80" max. ceiling thickness

#### LABELS

- Suitable for wet location
- IP66 rated





#### **ORDERING INFO**

SERIES	WATTAGE	CRI / COLOR	BEAM	DRIVER	FINISH
5811-1SA-T BULLET Recessed Die-Cast Aluminum Trim Fixed Downlight Trimmed Fixture	<b>20L</b> 20W LED 1670lm nom.	8027 80CRI / 2700K 8030 80CRI / 3000K 8035 80CRI / 3500K 8040 80CRI / 4000K 9027 90CRI / 2700K 9030 90CRI / 3000K 9727 97CRI / 2700K 9730 97CRI / 3000K	N Narrow 25° M Medium 45° W Wide 55°	DMU Dimming Multiple Forward/Reverse (120V only) 0-10V Wires Present (120-277V)  D31 Lutron Hi-lume Forward Phase 2 wire 1% (120V only)  DEU Lutron Hi-lume  EcoSystem 1% w/Soft-On, Fade-to-Black 1120-277V)	SS Silver

# Ordering Example: 5811-1SA-T-20L-8030-M-DMU-SS

#### ©2021 LF ILLUMINATION LLC

We reserve the right to change or withdraw specifications without prior notice.

HEADQUARTERS
9200 Deering Avenue
Chatsworth CA 91311

Telephone: 818-885-1335 Toll Free: 855-885-1335 Fax: 818-576-1335

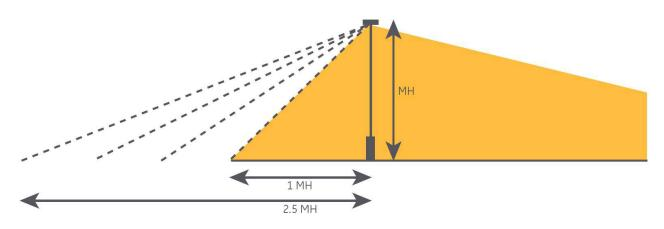


The next evolution of the **Evolve**® LED Area Light delivers even better trespass control. Current's exclusive reflective optical ring design produces superior vertical illuminace and efficiently directs the light without wasteful and unwelcomed light spill into neighboring properties. Due to the extensive variation of parking lot configurations coupled with tightening ordinances,

Current now offers a full array of shielding to accommodate challenging sites.

The shielding options available for the Evolve® Area Light focus on the following applications:

- Left & Right Cutoff
- Front Cutoff
- Backlight Control & B-U-G Improvement




Within each of the shielding families, there are multiple shielding cutoff levels that are categorized in mounting height (MH) increments. Current accommodates cutoff distance from the pole from 1MH to 2.5 MH in 0.5 MH increments. The shields that are listed are for the most common applications. Please contact the manufacturer if your need is not listed.

All shields can be installed easily in the field. The next evolution of the Evolve® LED Area Light and shielding options will help you meet any parking lot challenge.







**Back Shield** 

#### **TYPE IV SHIELDING**

Shield Orientation	Cutoff Distance	Shield Order Logic
Front	1.5	ELS-EACL-RF3-BLCK
Front	2	ELS-EACL-RF4-BLCK
Side	1	ELS-EACL-RS2-BLCK
Back	Long	ELS-EACL-RBL-BLCK

## **TYPE III SHIELDING**

Shield Orientation	Cutoff Distance	Shield Order Logic
Front	1.5	ELS-EACL-RF3-BLCK
Side	1	ELS-EACL-RS2-BLCK
Back	Long	ELS-EACL-RBL-BLCK

## **TYPE II SHIELDING**

Shield Orientation	Cutoff Distance	Shield Order Logic
Side	1	ELS-EACL-RS2-BLCK
Back	Long	ELS-EACL-RBL-BLCK

<sup>\*</sup>All shields listed on this page are "BLACK" in color.



Pag 179 (Rev 04/20/23)



CUSTOMER NAME		Item 6.
PROJECT NAME		
DATE	TYPE	
CATALOG NUMBER		

# **EACL®** Series

LED Area Light/Compact Low Wattage

Current's EAL Series of Area Light

Luminaires offer a wide range of optical patterns, color temperatures, lumen packages, and mounting configurations to optimize area light applications, as well as provide versatility in lighting design within the same form factor.

## Construction

Housing:	Die-cast aluminum housing with integral heat sink for maximum heat transfer
	Corrosion resistant polyester powder paint, minimum 2.0 mil thickness
Paint:	Standard = Black, Dark Bronze Gray, White
	(RAL & custom colors available)
	Optional coastal finish available.
Weight:	18 lbs (8.16 kg) Max depending on configuration

# **Optical System**

Lumens:	2,900 - 20,400
Distribution:	Asymmetric Forward Type IV Asymmetric Wide Type III Asymmetric Narrow/Auto Type II
Efficacy:	123 - 143 LPW
CCT:	3000K, 4000K, 5000K
CRI:	≥70

## **Electrical**

Input Voltage:	120-277V & 347-480V
Input Frequency:	50/60Hz
Power Factor:	> 90% at rated watts
<b>Total Harmonic Distortion:</b>	< 20% at rated watts

## **Surge Protection\***

TYPCIAL	ENHANCED
(120 STRIKES)	(40 STRIKES)
6kV/3kA*	10kV/5kA*

\*Per ANSI C136.2-2015

#### Warranty

5 Year (Standard)

#### **Lumen Maintenance**

## Projected Lxx per IES TM-21-11 at 25°C

LUMEN CODES	LXX(10K) @ HOURS		
LOMEN CODES	25,000 HR	50,000 HR	60,000 HR
A2, A3, A4, B2, B3, B4, C2, C3, C4D2, D3, D4, E2, E3, E4, F2, F3, F4	L94	L90	L88
H2,H3, H4	L97	L96	L96

Note: Projected Lxx based on LM80 (2:10,000 hour testing). Accepted Industry tolerances apply to initial luminous flux and lumen maintenance measurements.

# **Luminaire Ambient Temperature Factor**

AMBIENT TEMP (°C)	INITIAL FLUX FACTOR	AMBIENT TEMP (°C)	INITIAL FLUX FACTOR
10	1.02	30	0.99
20	1.01	40	0.98
25	1.00	50	0.97

### **Ratings**

Operating Temperature:	-40°C to 50°C
Vibration:	3G vibration per ANSI C136.31-2018
LM-79:	Testing in accordance with IESNA Standards

#### **Controls**

Dimming:	Standard - 0-10V Optional - DALI (Option U)
Sensors:	Photo Electric Sensors (PE) available LightGrid+™ and Daintree Compatible











Not all product variations listed on this page are DLC qualified.
Visit www.designlights.org/search to confirm qualifications.





CUSTOMER NAME	Item 6.
PROJECT NAME	
DATETYPE	
CATALOG NUMBER	

### **Ordering Information**

EACL 01 7

------

							1			I	
PROD. ID	GEN	VOLTAGE	OPTIC CODE	DISTRIBUTION	CRI (MIN)	сст	DIMMING <sup>2</sup>	CONTROLS	MOUNTING ARM	COLOR	OPTIONS
E = Evolve	01	0 = 120-277V <sup>1</sup>	Ax=3000 lm	AF = Asymmetric Forward	7 = 70	30 = 3000K <sup>tl</sup>	N = Dimming thru PE receptacle	1 = None	C1 = Integral Slip-fitter for 1.25"- 2" Pipe (1.66in. OD - 2.378 in. OD) <sup>4</sup>	GRAY = Gray	F = Fusing
AC = Compact Area Light		H = 347-480V <sup>1</sup>	Bx=5000 lm	AW = Asymmetric Wide		40 = 4000K	D = External Dimming 18/2-3ft cable	A = ANSI 7-pin PE receptacle (no control)	D1 = Universal Mounting Arm, fitted for round or square pole mounting <sup>5</sup>	BLCK = Black	H1 = Motion Sensor w/ LightGrid
L = Low Voltage		1 = 120V	Cx=7500 lm	AN = Asymmetric Narrow/Auto		50 = 5000K	X = No External Dimming Leads	D = ANSI 7-pin PE receptacle with shorting cap provided	K1 = Knuckle Slipfitter for 1.9 in - 2.3in. OD Tenon <sup>5,6</sup>	DKBZ = Dark Bronze	H2 = Motion Sensor (Daintree) <sup>8</sup>
		2 = 208V	Dx=10000 lm					E = ANSI C136.41 7-pin with Non-Dimming PE Control <sup>3</sup>	S1 = Knuckle Slipfitter for 2.3in 3.0in OD Tenon <sup>6,6</sup>	WHTE = White	H4 = Motion Sensor (Wattstopper)
		3 = 240V	Dx=10000 <b>i</b> m						V1 = Knuckle Wall Mount <sup>5,6</sup>		J = cUL/Canada
		4 = 277V	Ex=12500 lm								L = Tool-Less Entry
		5 = 480V	Fx=15000 <b>l</b> m								R= Enhanced Surge Protection (10kV/5kA)
		D = 347V	Hx=20000 lm								U = DALI dimming <sup>7</sup>
											V = 3-Position Terminal Block
											Y = Coastal Finish <sup>10</sup>
											XXX = Special Options

<sup>1</sup> Not Available with Fusing, Must Choose a Discrete Voltage with "F" Option Code

Current @

Note Standard Dimming is 0-10V

<sup>&</sup>lt;sup>3</sup> PE Control only available for 120-277V, 347V or 480V Discrete Voltage.

<sup>&</sup>lt;sup>4</sup> Supplied with 3ft leads

<sup>5</sup> Supplied with 16/3 ft Cable

<sup>&</sup>lt;sup>6</sup> Restricted Aiming Angle of 0-45°

<sup>&</sup>lt;sup>7</sup> Compatible with LightGrid+™ Wireless Control Nodes, Not Compatible with Motion Sensor Control

<sup>&</sup>lt;sup>8</sup> H2 Sensor is not available in High Voltage ( 347V, 480V or 347-480V)

<sup>&</sup>lt;sup>10</sup> Recommended for installations within 750 feet from coast. Lead time varies, check with factory.

Select 3000K CCT for IDA approved fixtures.



CUSTOMER NAME	Item 6.
PROJECT NAME	
DATETYPE	
CATALOG NUMBER	

			TYPICAL LUMENS		TYPICAL SYSTEM WATTAGE		BUG RATING	
OPTICAL CODE	DIST	CLASSIFICATION	3000К	4000K &5000K	120-277V	347-480V	3000К	4000K &5000K
A4			2900	2900	21	23	B1-UO-G1	B1-UO-G1
B4			4900	4900	36	38	B1-UO-G1	B1-UO-G1
C4			7300	7300	Ę	55	B1-UO-G2	B1-UO-G2
D4	AF	TYPE IV	9800	9800	7	73	B2-UO-G2	B2-UO-G2
E4			12200	12200	9	95	B2-UO-G2	B2-UO-G2
F4			14700	14700	1:	22	B2-UO-G2	B2-UO-G2
H4			19000	19000	1!	53	B3-UO-G3	B3-UO-G3
А3			2900	3000	21	23	B1-UO-G1	B1-UO-G1
В3			4900	5100	36	38	B1-UO-G1	B1-UO-G1
C3			7400	7600	Ę	55	B1-UO-G2	B1-UO-G2
D3	AW	TYPE III	9900	10200	7	73	B2-UO-G2	B2-UO-G2
E3			12400	12700	9	95	B2-UO-G2	B2-UO-G2
F3			14900	15300	1:	22	B2-UO-G2	B2-UO-G2
НЗ			19300	20400	1!	53	B3-UO-G2	B3-UO-G2
A2			2900	3000	21	23	B1-UO-G1	B1-UO-G1
B2			4900	5000	36	38	B1-UO-G1	B1-UO-G1
C2			7300	7500	Ę	55	B2-UO-G1	B2-UO-G2
D2	AN	TYPE II	9800	10100	7	73	B2-UO-G2	B2-UO-G2
E2			12300	12600	9	95	B2-UO-G2	B2-UO-G2
F2			14700	15100	1:	22	B3-UO-G2	B3-UO-G3
H2			19100	20200	15	53	B3-UO-G3	B3-UO-G3

For additional information on Non-Shielded and Shielded EACL IES files, please refer to LED.com

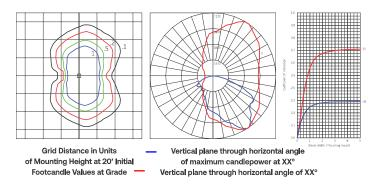




CUSTOMER NAME	Item 6.
PROJECT NAME	
DATETYPE	
CATALOG NUMBER	

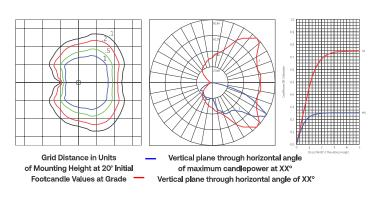
EACL - Type II - Very Short

15,100 lumens EACL01\_F2AN750\_\_\_.IES



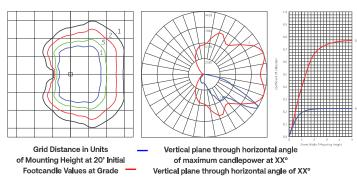
EACL - Type III - Short

15,300 lumens EACL01\_F3AW750\_\_\_.IES



**EACL - Type III - Very Short** 

15,000 lumens EACL01\_F4AF750\_\_\_.IES



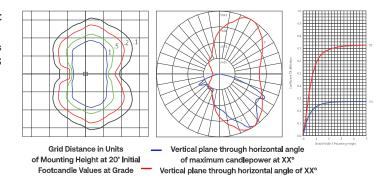




CUSTOMER NAME	Item 6.
PROJECT NAME	
DATETYPE	
CATALOG NUMBER	

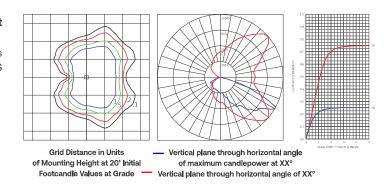
#### **EACL - Type II- Very Short**

20,200 lumens EACL01\_H2AN750\_\_\_.IES



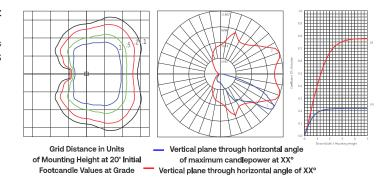
#### **EACL - Type III - Short**

20,400 lumens EACL01\_H3AW750\_\_\_.IES



#### **EACL - Type IV - Very Short**

20,000 lumens EACL01\_H4AF750\_\_\_.IES

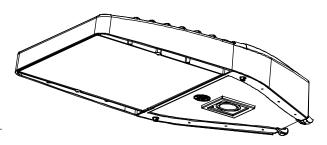




CUSTOMER NAME	Item 6.
PROJECT NAME	
DATETYPE	
CATALOG NUMBER	

#### **H-Motion Sensing Option**

- Recommended Mounting Height: 15-30' (4.6-9.1m
- For mounting heights exceeding 30 ft., pole mounted sensors are recommended
- Coverage Radius: 15-20' (4.6-6.1 m).
- Provides 270 degree of coverage (approx 90 is blocked by the pole)
- · Default Settings:
  - Output: Occupied 100%/Unoccupied 50%
  - Integral PE Sensor.
  - 5 minute post-occupancy time delay, 5 minute dimming ramp-down.
- · Fixture power increase of 1W expected with sensor use.

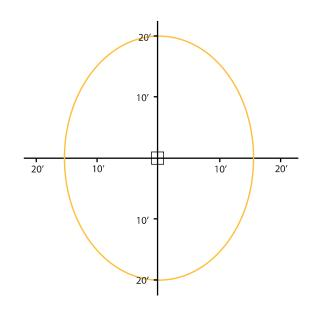


#### H1/4 - Motion Sensing Option (WattStopper)

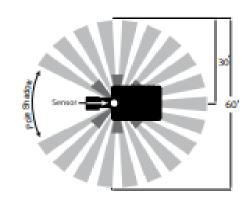
- Recommended Mounting Height: 15-30' (4.6-9.1m
- For mounting heights exceeding 30 ft., pole mounted sensors are recommended
- Coverage Radius: 15-20' (4.6-6.1 m).
- Provides 270 degree of coverage (approx 90 is blocked by the pole)
- · Default Settings:
  - Output: Occupied 100%/Unoccupied 10%
  - PE Sensor: Disabled
  - Ramp/Fade: Disabled
- Adds < 1W to fixture power rating
- Field programmable using FSIR-100 hand held programmer



- Recommended Mounting Height: 15-30' (4.6-9.1m
- For mounting heights exceeding 30 ft., pole mounted sensors are recommended
- Provides a coverage area radius for walking motion of 15-20 ft. (4.57-6.10m)
- Provides 270 degree of coverage (approx 90 is blocked by the pole)
- Default Settings:
  - Output: Occupied 100%/Unoccupied 50%
  - PE Sensor: None
  - Ramp/Fade: 5 Minutes/5 Minutes
- · Adds < 1W to fixture power rating
- Requires Daintree Enterprise and wide area control (WAC)



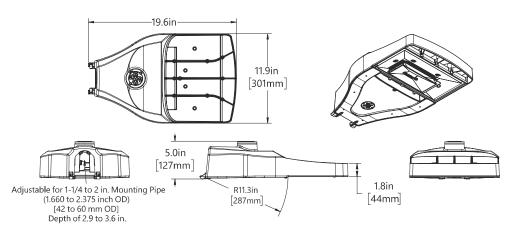
Sensing Pattern Area Fixture Up to 30 ft. Mounting Height



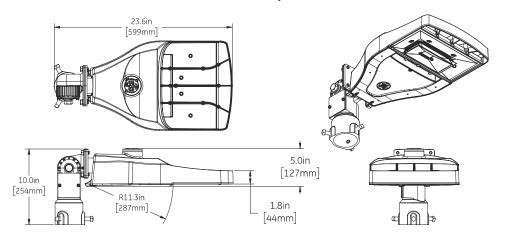


CUSTOMER NAME	Item 6.
PROJECT NAME	
DATETYPE	
CATALOG NUMBER	

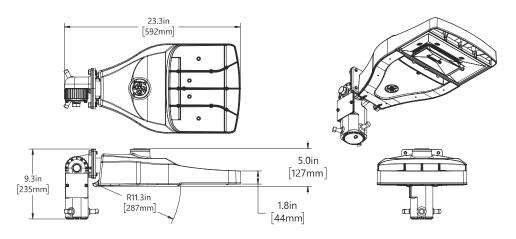
#### Integral Slipfitter: C1



#### Knuckle Slipfitter: S1



#### Knuckle Slipfitter: K1

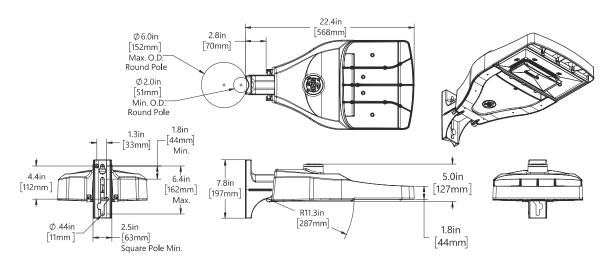




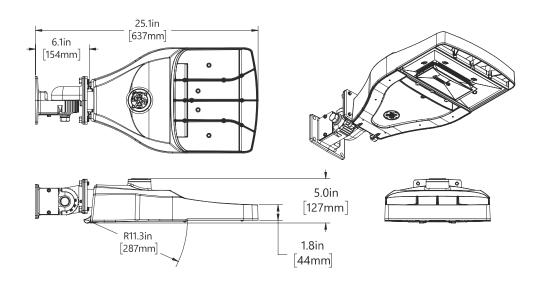


CUSTOMER NAME	Item 6.
PROJECT NAME	
DATETYPE	
CATALOG NUMBER	

#### **Universal Mounting Arm: D1**



#### **Knuckle Wall Mount: V1**



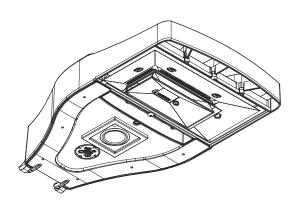
### Weight

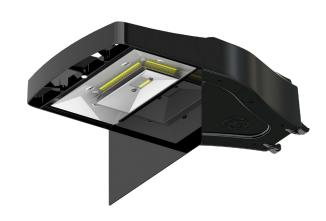
#### **Effective Projected Area**

- 18 lbs (8.16 kg) Max depending on configuration
- Integral Slipfitter C1, EPA = 0.31 Min/0.37 Max
- Universal Arm Mount D1, EPA = 0.31 Min / 0.52 Max
- Knuckle Slipfitter S1, K1 downward aim, EPA = 0.46 Min / 0.56 Ma
- Knuckle Slipfitter S1, K1 45° aim, EPA = 0.56 Min / 1.03 Max



CUSTOMER NAME	Item 6.
PROJECT NAME	
DATETYPE	
CATALOG NUMBER	





### PE Accessories (To Be Order Separately)

SAP NUMBER	PART NUMBER	DESCRIPTION
93123552	WANSI - 277	ANSI 136.41 Dimming PE Danitree Enable, 105-305V
93123553	WANSI - 480	ANSI 136.41 Dimming PE Danitree Enable, 312-530V
93029237	PED-MV-LED-7	ANSI C136.41 Dimming PE, 120- 277V
93029238	PED-347-LED-7	ANSI C136.41 Dimming PE, 347V
93029239	PED-480-LED-7	ANSI C136.41 Dimming PE, 480V

SAP NUMBER	PART NUMBER	DESCRIPTION
28299	PECOTL	STANDARD 120-277V
28294	PEC5TL	STANDARD 480V
80436	PECDTL	STANDARD 347V
73251	SCCL-PECTL	Shorting cap

## **Back Light Shied**

SHIELD	CUTOFF	SHIELD
ORIENTATIONS	DISTANCE	ORDER LOGIC
Back	Long	ELS-EACL-RBL-BLCK

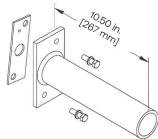


CUSTOMER NAME	Item 6.
PROJECT NAME	
DATETYPE	
CATALOG NUMBER	

### Mounting Arms for Slipfitter Order separately with Mounting Option C1 (Slipfitter)

#### Square pole mounting arm

• 3.5 to 4.5-inch (89 to 114mm) square (will allow 4 fixtures per pole @ 90 degrees.)

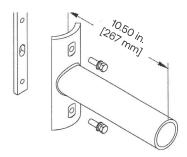


#### Order separately from fixture as catalog number

- SPA-EAMT10BLCK "Black"
- SPA-EAMT10DKBZ "Dark Bronze"
- SPA-EAMT10WHTE "White"
- SPA-EAMT10GRAY "Gray"

#### **Round Pole Mounting Arm**

• 3.5 to 4.5-inch (89 to 114mm) od (will allow 4 fixtures per pole @ 90 degrees.)



#### Order separately from fixture as catalog number

- RPA-EAMT10BLCK "Black"
- RPA-EAMT10DKBZ "Dark Bronze"
- RPA-EAMT10WHTE "White"
- RPA-EAMT10GRAY "Gray"

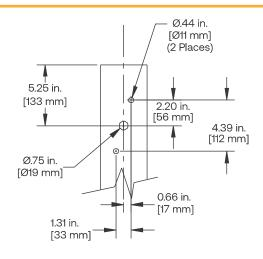
#### **Wall Mounting Bracket Adapter Plate**

Order seperately from fixture as catalog number WMB-EAMT06

\*NOTE: For Wall Mounting, order luminaire with mounting arm: C1 = Slipfitter 2\* Pipe (2.378 in. OD) supplied with leads.

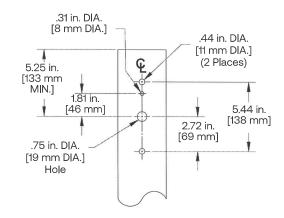
Other mounting patterns are available for retrofit installations. Contact manufacturing for other available mounting patterns.

#### Square pole mounting drilling template

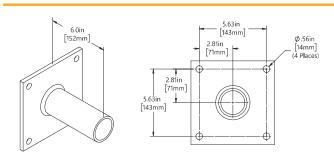


#### **Round Pole Mounting Drilling Template**

 $\bullet$  3.5 TO 4.5-inch (89 to 114mm) OD round pole mounting arm



#### **Wall MOUNTING Bracket Hole Pattern**



#### DESCRIPTION

Lanterra 9004-W1 (Up or Down) and 9004-W2 (Up and Down) are 4.25" O.D., line voltage cylinder fixtures with dimmable LED. The luminiare comes in various mountings, surface mount with integral driver in the housing, remote driver mount with round and square wall plates and square wall integral driver, all of which can be mounted over standard 4 inch j-box. The luminaire also comes with various field replaceable optics and premium color tuning option. It also comes with various lens, louvers and colors or dichroic filters, which can combine up to two at once to create multiple lighting effects. The fixture may be used indoors or outdoors and carries IP66 rating.

	Lumi	Item 6.
Catalog #	Туре	
Project		
Comments	Date	
Prepared by		

#### SPECIFICATION FEATURES

#### Material

Housing, hood and mounting stem are precision-machined from corrosion resistant billet stock 6061-T6 aluminum.

Fixtures constructed from 6061-T6 aluminum are double protected by an ROHS complaint chemical film undercoating and polyester powder coat paint finish, surpassing the rigorous demands of the outdoor environment. A variety of standard colors are available.

Hood is removable and accepts up to two internal accessories at once (lenses, louvers and filters) to achieve multiple lighting effects. Weep holes prevents water and mineral stains from collecting on the lens, even in the straight up position. The flush lens design reduces fixture length, minimizes debris collection and prevents water and mineral stains from collecting on the lens.

#### Gasket

Housing and hood are sealed with a high temperature silicone O-ring gasket to prevent water intrusion.

Tempered glass lens, factory sealed with high temperature silicone O-ring to prevent water intrusion and breakage due to thermal stock.

Stainless steel hardware is standard to provide maximum corrosion resistance.

Long life LED system coupled with electronic driver (120-277V/50-60Hz) is compatible with TRIAC (Trailing Edge), ELV (Forward phase) and 0-10V dimming to deliver optical performance. Light can be dimmed from 100-1% while maintaining constant CCT. It will operate in -30°C to 50°C unless noted otherwise. The driver incorporates surge protection. LED's are available in 2700K, 3000K, 3500K at 90CRI and 97CRI, 4000K at 80CRI and 97CRI, 5000K at 80CRI and are industry leading high output with 87% lumen maintenance at 60,000hrs.

#### Compliance

Components are UL recognized and luminaires are cULus listed for 50°C ambient environments unless noted otherwise, wet location listed, and ROHS compliant, IP66 Rated, Options to meet Buy American Act requirements

#### Warranty

Lumiere warrants the Lanterra series of fixtures against defects in material and workmanship for five (5) years. Auxiliary equipment such as LED drivers carries the original manufacturer's warranty.



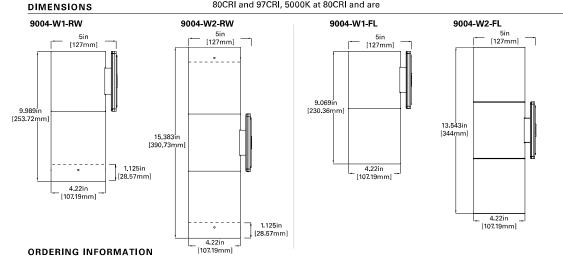


#### Lanterra 9004

LED INTERIOR / EXTERIOR CYLINDER FLOOD LIGHT CERTIFICATION DATA cULus - 1598

Wet Location Listed - IP66 LM79/LM80 Compliant **ROHS Compliant** 

10W LED, L70/102,000@25° Celcius 20W LED, L70/102,000@25° Celcius 30W LED, L70/102,000@25° Celcius



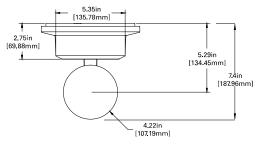
DOMESTIC PREFERENCES <sup>9</sup>	SERIES	DIRE	CTION		HOOD	LED CCT & CRI	FIELD REPLACE- ABLE OPTIC	FIELD RE- PLACEABLE OPTIC 2 <sup>2</sup>		INISH	LIGH	HT LEVEL	VOL	TAGE	MOUNTING	0P1	TIONS
[ <b>Blank]</b> =Standard <b>BAA</b> =Buy American Act	9004	W1 W2 <sup>6</sup>	Up or Down Up and Down	RI FL	Standard- Recessed Lens with weep holes - Outdoor Recessed Lens with no weep holes - Indoor Flush lens hood	Standard CRI LED2790 - 2700K, 90 CRI LED 3090 - 3000K, 90 CRI LED 3590 - 3500K, 90 CRI LED 4080 - 4000K, 80 CRI LED 5080 - 5000K, 80 CRI Premium CRI LED 2797 - 2700K, 97 CRI LED 3097 - 3000K, 97 CRI LED 3597 - 3500K, 97 CRI LED 4097 - 4000K, 97 CRI	S Spot M Medium F Flood W Wide Flood	S Spot M Medium F Flood W Wide Flood	Standa BK BZ CS WT	rd Paint Finish Black Bronze City Silver White	L1 L2 L3 LC1 LC2	Light Level 1 (10W) Light Level 2 (20W) Light Level 3 (30W) Light Level Color 1 (12W) Light Level Color 2 (20W)	UNV	120- 277V	Surface Mount - Wall, Ceiling, Ground RSM Round Surface Mount mounts directly to junction box Themal Limitations (unless otherwise noted 50C) 9004-W1-xox-1-3-xox-RSM (45C) 9004-W2-xox-1-2xox-RSM (45C) 9004-W2-xox-1-2xox-RSM (40C) Remote Driver Housing WRR 8 Remote Driver Housing - Round Wall Plate WRS 8 Remote Driver Housing - Square Wall Plate Themal Limitations (unless otherwise noted 50C) 9004-W2-xox-1-3-xox-WRx (45C) 9		Stand- alone integra sensor
COC	PEF Solution	2.0 3.9 4.9	004-W1 not	e for do availabl	ble head option (V	/2) 6. W2 doub 7. Only ava	es input wattage listed lable for LEDCR rriver distance up to 60	p or down (W1) with RS , For L3 (30W) remote di ons subject to	stance up to	car por 15' 10. Ac	n Act of nents sh ccessorionsult fac	1933 (BAA). P nipped separaties sold separa	lease refer ely may be tely will be	to <u>DOME</u> separatel separate	ad prefix are built to be compliant with the Buy Ameri- STUP PREFERBLES website for more information. Com- y analyzed under domestic preference requirements, y analyzed under domestic preference requirements.	TD50(	190

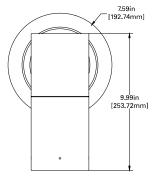
ACCESSORIES 10		OPTICS
CTL1RZRT452L-PK Light Comissioning Tool (LCT) SHH01LUM Programming Remote for sensor SHH02LUM Personal Control Remote for sensor SH02LUM Personal Control Remote for sensor F72-4 Amber Dichroic F73-4 Green Dichroic F74-4 Medium Blue F75-4 Yellow Dichroic F76-4 Red Dichroic F77-4 Dark Blue Dichroic F78-4 Light Blue Dichroic F78-4 Light Blue Dichroic F78-4 Red Color F80-4 Magenta Dichroic F72-4 Red Color F33-4 Blue Color F33-4 Blue Color F33-6 Mercury Color	Lens LSL-4 Linear Spread Lens DIF-4 Diffused Lens OSL-4 Overall Spread Lens	LLR-S-3-4 LLR-M-3-4 LLR-F-3-4 LLR-F-3-4 LLR-W-3-4 LLR-W-3-4 LLR-W-3-4 LLR-K-3-4 Spot, Medium, Flood, Wide Flood Optic Kit  LLR-S-LC-3-4 LLR-M-LC-3-4 LLR-W-LC-3-4 LLR-W-LC-3-4 LR-K-LC-3-4 LR-K-LC-3-4 Spot, Medium - Color tuning optic LLR-W-LC-3-4 LR-W-LC-3-4 LR-W-LC-3-4 LR-W-LC-3-4 Spot, Medium, Flood, Wide Flood Color tuning optic LLR-W-LC-3-4 Spot, Medium, Flood, Wide Flood Color tuning optic LR-K-LC-3-4

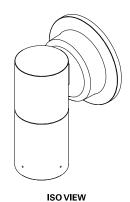
#### MOUNTINGS

#### **ROUND SURFACE MOUNT (RSM)**

#### RSM-W1 (Up or down)



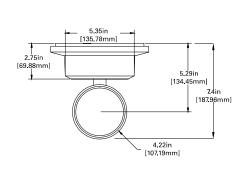


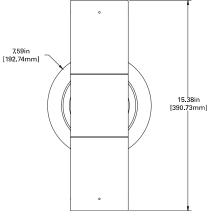


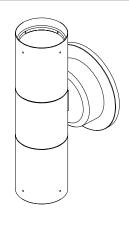
TOP VIEW FRONT VIEW

#### **ROUND SURFACE MOUNT (RSM)**

RSM-W2 (Up and down)



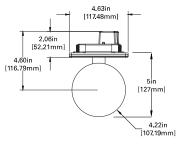


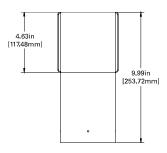


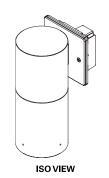
TOP VIEW FRONT VIEW ISO VIEW

### WALL INTEGRAL DRIVER PLATE (WIS)

#### WIS-W1 (Up or down)



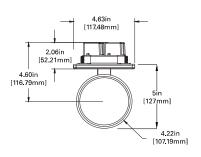




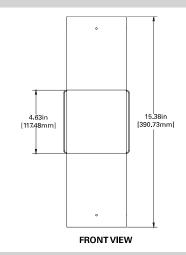
TOP VIEW FRONT VIEW

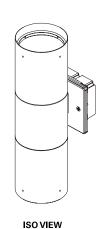


#### WIS-W2 (Up and down)



WALL INTEGRAL DRIVER PLATE (WIS)

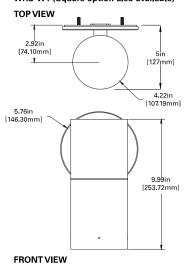


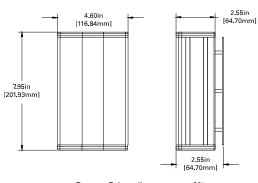


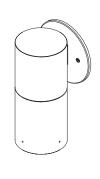
REMOTE DRIVER HOUSING ROUND WALL (WRR)

WRR-W1 (Up or down), as shown WRS-W1 (Square option also available)

**TOP VIEW** 





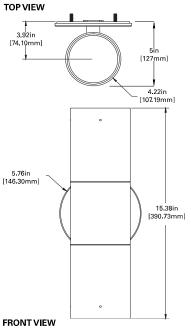


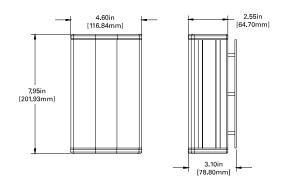
Remote Driver distance up to 60', For L3 remote distance up to 15'

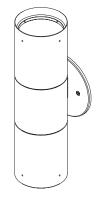
> **REMOTE BOX** ISO VIEW

#### REMOTE DRIVER HOUSING ROUND WALL (WRR)

WRR-W2 (Up and down) WRS-W2 (Square option also available)







Remote Driver distance up to 60', For L3 remote distance up to 15'

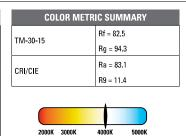
REMOTE BOX

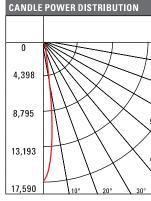
ISO VIEW



**PHOTOMETRICS** 

Test Number P29496 9004-[W1]-X-FL-LED4080-S-Lumcat BK-L3-UNV Lumens 2801 Lm 28.6 W Watts LPW 97.9 Lm/W 4000K SC (0/90/45) 0.27 / 0.27 / 0.27 Beam Angle 15.9°






CONE OF LIGHT						
Horizont	Horizontal III uminance on Floor					
MH	FC	L	W			
2'	4397.5	0.4	0.4			
4'	1099.4	1	1			
6'	488.6	488.6 1.6				
8'	274.8	2	2			
10'	175.9	2.6	2.6			
15'	78.2	4	4			
20'	44	5.4	5.4			
30,	19.5	8.2	8.2			
40'	11	10.8	10.8			

	CANDEL	TABLE
r	Angle	0-deg
4	0	17590
	5	13640
	10	5616
	15	2329
	20	1555
	30	1057
	40	161
	50	11
ı	60	4
	70	1
	80	0
	90	0

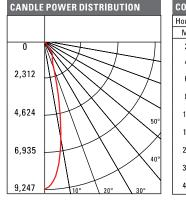
Test Number 29497 9004-[W1]-X-FL-LED4080-Lumcat M-BK-L3-UNV Lumens 2826 Lm 28.6 W Watts LPW 98.8 Lm/W ССТ 4000K SC (0/90/45) 0.43 / 0.43 / 0.44 Beam Angle 25.5°



25°

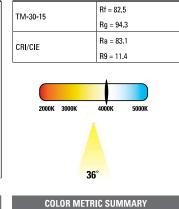
COLOR METRIC SUMMARY

15°



CONE	OF LIGH	T	CANDELA	TABLE	
Horizont	al IIIumin	ance o	Angle	0-deg	
MH	FC	L	W	0	9247
2'	2311.8	0.8	0.8	5	8453
4'	577.9	1.6	1.6	10	6140
6'	256.9	2.4	2.4	15	3506
8'	144.5	3.4	3.4	20	1860
-				30	1098
10'	92.5	4.2	4.2	40	170
15'	41.1	6.4	6.4	50	13
20'	23.1	8.6	8.6	60	4
30'	10.3	12.8	12.8	70	1
30	10.3	12.0	12.0	80	0
40'	5.8	17.2	17.2	90	0

Test Number	P29498
Lumcat	9004-[W1]-X-FL-LED4080-F- BK-L3-UNV
Lumens	2871 Lm
Watts	28.5 W
LPW	100.7 Lm/W
ССТ	4000K
SC (0/90/45)	0.58/0.58/0.56
Beam Angle	35.1°



CANDLE	POWER DISTRIBUTION
0	
1,596	
3,192	507
4,787	40°
6,383	10° 20° 30°

CONE	OF LIGI	łT	CANDELA	TABLE	
Horizon	tal Illumi	nance	Angle	0-deg	
МН	FC	L	W	0	6383
2'	1595.8	1	1	5	6141
4'	398.9	2.2	2.2	10	5345
6'	177.3			15	4027
-	1//.3	3.4	3.4	20	2423
8'	99.7	4.6	4.6	30	1153
10'	63.8	5.8	5.8	40	178
15'	28.4	8.6	8.6	50	6
20'	16	11.6	11.6	60	4
30'	7.1	17.4	17.4	70	1
"	7.1	17.4	17.4	80	0
40'	4	23.2	23.2	90	0

Test Number	P29499
Lumcat	9004-[W1]-X-FL-LED4080- W-BK-L3-UNV
Lumens	2790 Lm
Watts	28.5 W
LPW	97.9 Lm/W
ССТ	4000K
SC (0/90/45)	0.86/0.86/0.91
Beam Angle	58.5°

	60°
2000K 30	00K 4000K 5000K
, ,	R9 = 11.4
CRI/CIE	Ra = 83.1
	Rg = 94.3

TM-30-15

Rf = 82.5

CANDL	EPOWER DISTRIBUTION
0	
805	
1,610	509
2,415	40°
3,220	10° 20° 30°

CONE OF LIGHT				CANDELA	TABLE
Horizon	tal Illumin	ance o	n Floor	Angle	0-deg
МН	FC	L	W	0	3173
2'	796.9	1.6	1.6	5	3220
4'	199.2	3.4	3.4	10	3082
6'	88.5	5	5	15	2784
				20	2321
8'	49.8	6.8	6.8	30	1560
10'	31.9	8.4	8.4	40	366
15'	14.2	12.8	12.8	50	95
20'	8	17	17	60	25
30'	3.5	25.6	25.6	70	3
				80	0
40'	2	34.2	34.2	90	0

CCT/CRI	LED2790	LED3090	LED3590	LED4080	LED5080	LED2797	LED3097	LED3597	LED4097
FC Multiplier	0.754	0.798	0.808	1.000	1.039	0.699	0.706	0.801	0.793


Light Level	L1	L2	L3
FC Multiplier	0.418	0.772	1.000

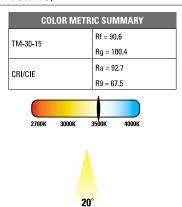
Note: Photometric tables show lumen output for W1 only. For W2 (Up and Down) option, uplight and downlight both match lumen output as W1.



#### PHOTOMETRICS (PREMIUM COLOR TUNING)

Item 6.



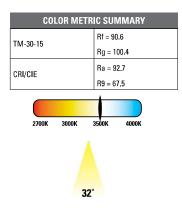


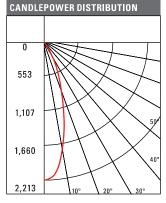
CANDLE	POWER DISTRIBUTION
0	
818	
1,636	509
2,453	40°
3,271	10° 20° 30°

	DF LIGH tal Illumir		n Eloor
MH	FC	L	W
2'	817.8	0.8	0.8
4'	204.4	1.6	1.6
6'	90.9	2.4	2.4
8'	51.1	3.2	3.2
10'	32.7	4	4
15'	14.5	6	6
20'	8.2	8	8
30'	3.6	12	12
40'	2	16.2	16.2

	CANDELA	TABLE
Floor	Angle	0-deg
W	0	3271
8.0	5	2929
1.6	10	2021
2.4	15	1231
3.2	20	747
3.2	30	227
4	40	5
6	50	1
8	60	0
12	70	0
	80	0
16.2	90	0

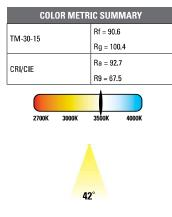
Test Number	P29572
Lumcat	9004-[W1]-X-FL-[LEDCB, LEDCR]-M-BK-LC-UNV
Lumens	853 Lm
Watts	24 W
LPW	35.5 Lm/W
сст	3500K
SC (0/90/45)	0.55 / 0.55 / 0.58
Beam Angle	33.7°





Horizontal IIIIuminance on Floor   MH   FC   L   W   0   2213	CONE	OF LIGH	T		CANDEL	ATABLE	
2'     553.2     1     1     5     2126       4'     138.3     2.2     2.2     10     1754       6'     61.5     3.2     3.2     15     1279       8'     34.6     4.4     4.4     20     845       10'     22.1     5.4     5.4     40     3       15'     9.8     8.2     8.2     50     1	Horizon	tal IIIumir	nance o	n Floor		Angle	0-deg
2'         553.2         1         1         5         2126           4'         138.3         2.2         2.2         10         1754           6'         61.5         3.2         3.2         15         1279           8'         34.6         4.4         4.4         20         845           10'         22.1         5.4         5.4         40         3           15'         9.8         8.2         8.2         50         1	МН	FC	L	W		0	2213
6'     61.5     3.2     3.2     15     1279       8'     34.6     4.4     4.4     20     845       10'     22.1     5.4     5.4     40     3       15'     9.8     8.2     8.2     50     1	2'	553.2	1	1		5	
8'     34.6     4.4     4.4     20     845       10'     22.1     5.4     5.4     40     3       15'     9.8     8.2     8.2     50     1	4'	138.3	2.2	2.2		10	1754
8'     34.6     4.4     4.4     30     288       10'     22.1     5.4     5.4     40     3       15'     9.8     8.2     8.2     50     1	6'	61.5	3.2	3.2		15	1279
10' 22.1 5.4 5.4 40 3 15' 9.8 8.2 8.2 50 1	R'	34.6	4.4	4.4		20	845
15' 9.8 8.2 8.2 50 1	-					30	288
	10'	22.1	5.4	5.4		40	3
	15'	9.8	8.2	8.2		50	1
20 5.5 11 11 60 1	20'	5.5	11	11		60	1
30' 2.5   16.4   16.4   70 0	201	2.5	10.4	10.4		70	0
30   2.5   16.4   16.4     80 0	30	2.5	10.4	10.4		80	0
40' 1.4 22 22 90 0	40'	1.4	22	22		90	0

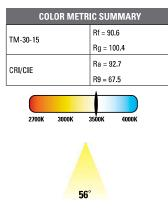
Test Number	P29573
Lumcat	9004-[W1]-X-FL-[LEDCB, LEDCR]-F-BK-LC-UNV
Lumens	834 Lm
Watts	24 W
LPW	34.8 Lm/W
ССТ	3500K
SC (0/90/45)	0.72 / 0.72 / 0.71
Beam Angle	44.7°



CANDLE	POWER DISTRIBUTION
0	
367	
735	50°
1,102	40°
1,469	10° 20° 30°

CONE	OF LIGH	IT	CANDELA	TABLE	
Horizon	tal IIIumiı	nance d	Angle	0-deg	
МН	FC	L	W	0	1469
2'	367.2	1.4	1.4	5	1435
4'	91.8	2.8	2.8	10	1324
6'	40.8	4.2	4.2	15	1135
-				20	865
8'	23	5.6	5.6	30	368
10'	14.7	7	7	40	36
15'	6.5	10.6	10.6	50	3
20'	3.7	14.2	14.2	60	3
30'	1.6	21.4	21.4	70	0
				80	0
40'	0.9	28.6	28.6	90	0

Test Number	P29574
Lumcat	9004-[W1]-X-FL-[LEDCB, LEDCR]-W-BK-LC-UNV
Lumens	806 Lm
Watts	24 W
LPW	33.6 Lm/W
сст	3500K
SC (0/90/45)	0.85/0.85/0.86
Beam Angle	55.8°



CANDLE	POWER DISTRIBUTION
0	
244	
487	509
731	40°
974	10° 20° 30°

CONE	OF LIGH	Т		CANDELA	TABLE	
Horizor	Horizontal IIIuminance on Floor					0-deg
МН	FC	L	W		0	974
2'	243.5	1.6	1.6		5	960
4'	60.9	3.4	3.4		10	910
6'	27.1	5	5		15	835
8'	15.2	6.8	6.8		20	715
					30	424
10'	9.7	8.4	8.4		40	157
15'	4.3	12.8	12.8		50	6
20'	2.4	17	17		60	4
30'	1.1	25.6	25.6		70	3
					80	0
40'	0.6	34	34		90	0

Note: Photometric tables show lumen output for W1 only. For W2 (Up and Down) option, uplight and downlight both match lumen output as W1.

						9004-[W1]	DI 1			
					R	egressed Hood	- Black			
			L1 - 10 W			L2 - 20 W			L3 - 30VV	
	T	СВСР	Lumens	LPW	СВСР	Lumens	LPW	CBCP	Lumens	LPW
	LED2790	5584	783	79.5	10310	1445	71.9	13357	1872	65.7
	LED3090	5907	828	84.1	10906	1529	76.1	14130	1981	69.5
	LED3590	5983	839	85.1	11047	1549	77.0	14311	2006	70.4
Spot	LED4080	7401	1038	105.3	13666	1916	95.3	17705	2482	87.1
15°	LED5080	7689	1078	109.4	14197	1990	99.0	18393	2578	90.5
	LED2797	5175	726	73.7	9556	1340	66.6	12380	1736	60.9
	LED3097	5224	732	74.4	9646	1352	67.3	12497	1752	61.5
	LED3597	5926	831	84.3	10941	1534	76.3	14175	1987	69.7
	LED4097	5869	823	83.5	10836	1519	75.6	14038	1968	69.1
	LED2790	2907	781	79.2	5368	1441	71.7	6954	1867	65.5
	LED3090	3075	826	83.8	5678	1525	75.8	7357	1975	69.3
	LED3590	3115	836	84.9	5751	1544	76.8	7451	2001	70.2
Medium	LED4080	3853	1035	105.0	7115	1910	95.0	9218	2475	86.8
Flood	LED5080	4003	1075	109.1	7391	1984	98.7	9576	2571	90.2
25°	LED2797	2695	723	73.4	4975	1336	66.5	6446	1731	60.7
	LED3097	2720	730	74.1	5022	1348	67.1	6505	1747	61.3
	LED3597	3085	828	84.1	5696	1529	76.1	7380	1981	69.5
	LED4097	3055	820	83.3	5642	1515	75.4	7309	1962	68.9
	LED2790	2006	792	80.4	3704	1463	72.8	4799	1895	66.3
	LED3090	2122	838	85.1	3918	1547	77.0	5076	2004	70.1
	LED3590	2149	849	86.2	3969	1567	78.0	5142	2030	71.0
	LED4080	2659	1050	106.6	4910	1939	96.4	6361	2512	87.8
Flood 36°	LED5080	2762	1091	110.7	5101	2014	100.2	6608	2609	91.2
30	LED2797	1859	734	74.5	3233	1356	67.4	4448	1756	61.4
	LED3097	1877	741	75.2	3466	1368	68.1	4490	1773	62.0
	LED3597	2129	841	85.3	3931	1552	77.2	5093	2011	70.3
	LED4097	2108	832	84.5	3893	1537	76.5	5044	1991	69.6
	LED2790	1012	753	76.4	1869	1390	69.2	2422	1801	63.0
	LED3090	1071	796	80.8	1977	1470	73.2	2562	1905	66.6
	LED3590	1085	807	81.9	2003	1489	74.1	2595	1929	67.5
l <u>.</u> .	LED4080	1342	998	101.3	2478	1842	91.7	3210	2387	83.5
Wide Flood 60°	LED5080	1394	1037	105.2	2574	1914	95.2	3335	2480	86.7
00-	LED2797	938	698	70.8	1733	1288	64.1	2245	1669	58.4
	LED3097	947	704	71.5	1749	1300	64.7	2266	1685	58.9
	LED3597	1074	799	81.1	1984	1475	73.4	2570	1911	66.8
	LED4097	1064	791	80.3	1965	1461	72.7	2545	1893	66.2

#### TM30 DATA

**LUMEN TABLE** 

	CCT/CRI	Rf	Rg	Ra	R9	
	2790	90.9	98.9	91.7	58.3	
	3090	90.8	99.1	92.5	62.6	
4	3590	90.6	100.4	92.7	67.5	
9004	4080	82.5	94.3	83.1	11.4	
٥,	5080	81.6	94.1	82	6	
	2797	94.9	100	98.1	86.9	
	3097	94	100.3	97.8	88.9	
	3597 92.9		99.3	97.2	89.1	
	4097	91.5	98.7	95.4	84	

#### **LUMEN MAINTENANCE**

Ambient Tempurature	TM-21 Lumen Maintenance (60,000 Hours)	Theoretical L70 (Hours)
25°C, 40°C, 50°C	> 87%	> 102,000

#### POWER TABLE

Number of Heads	Light Level	Input Current (A) at 120 VAC	Input Current (A) at 277 VAC	Input Power (W)
	L1	0.08	0.03	10
	L2	0.177	0.088	20.93
W1	L3	0.252	0.118	30.02
	LC1	0.1	0.085	11.4
	LC2	0.183	0.088	21.44
	L1	0.16	0.06	20
	L2	0.354	0.176	41.86
W2	L3	0.504	0.236	60.04
	LC1	0.2	0.17	22.8
	LC2	0.366	0.176	42.88



The Lanterra Cylinder 9004 with Integrated Sensor technology provides automatic energy savings without sacrificing performance. Traditionally, these types of energy savings required coordination between the luminaire and a lighting control system. The Lanterra Cylinder 9004 delivers superior lighting with integrated PIR occupancy sensing and daylighting controls.

Capture the benefits of traditional lighting controls, without complicated circuit planning or special wiring. The Lanterra Cylinder 9004 delivers automatic ON to an energy saving light level, while ensuring lighting is turned OFF when the space is unoccupied.

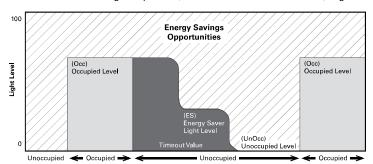
The SVPD2 sensor is configured for outdoor use, so the integral daylight sensor will enable the luminaire to automatically adjust to daylight conditions by turning off when sufficient sunlight is present. Consult factory for indoor configuration.

Occupied light levels and unoccupied light levels can be adjusted using the integrated sensor programming remote (Catalog Number: ISHH01LUM). While the default unoccupied level is OFF, a lower light level can be saved instead using the programming remote. The integrated sensor personal remote (Catalog Number: ISHH02LUM) provides code compliant manual raise, lower, ON, OFF control.

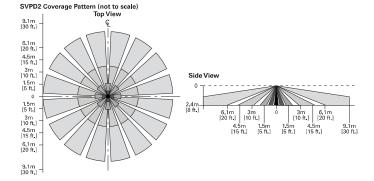
The Lanterra Cylinder 9004 with Integrated Sensor is easy to install with no special wiring and ensures energy savings out-of-the-box with default control settings.

#### **HOW IT WORKS**

- As the user enters the space controlled by the integral sensor, the lighting turns ON to the occupied light level.
- Lighting will remain at the occupied level until the space is unoccupied. This will start the occupancy timeout period (default 20 minutes).
- If the space remains unoccupied for half of the timeout period, the lighting will automatically reduce to the Energy Saver light level (default matches occupied level). This adjustable light level is often set to half of the occupied daylight level using the programming remote.
- At the end of the timeout period the lighting will go to the unoccupied light level. This adjustable light level uses the OFF default setting.
- If sufficient sunlight is present, the luminaire will remain OFF, regardless of occupancy.



#### Coverage

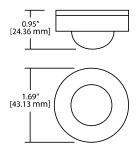


#### **Optional Remote Controls**





#### **Sensor Dimensions**







#### FEATURES & SPECIFICATIONS

INTENDED USE — Ideal for applications requiring low-profile, attractive emergency lighting with Optional normally-off or normally-on with photocell control. Provides a minimum of 90 minutes of illumination both indoors and outdoors upon loss of AC power. Certain airborne contaminants can diminish the integrity of acrylic and/or polycarbonate. Click here for Acrylic-Polycarbonate Compatibility table for suitable uses.

**CONSTRUCTION** — Compact, low-profile, architectural design with die-cast aluminum housing. Finishes are texturized powder coat paint for dark bronze, white, black and non-texturized for natural aluminum. Test switch indicator light and remote enabled are located on the bottom of the housing and are easily accessible and visible from the floor.

**OPTICS** — LEDs with L70 of 55,000 hours. Delivers 635 lumens in Normal-On and Emergency operation. Optional field configurable for wide and forward throw distribution **(U.S. Patent No.-US10236712 B2)**. Outdoor wide throw distribution: 70' (3' path of egress) at a 7.5' mounting height with 1 FC Average.

4,000K correlated color temperature (CCT).

70 CRI.

**ELECTRICAL** — UVOLT (120 thru 347V, 50/60hz). Current-limiting charger maximizes battery life and minimizes energy consumption to provide low operating costs. Small battery chargers Certified in the CA Title 20 Appliance Efficiency Database

Short-circuit protection — current-limiting charger circuitry protects printed circuit board from shorts. Regulated charge voltage maintains a stable charge voltage over a wide range of line voltages.

Prevents over/undercharging that shortens battery life and reduces capacity. Filtered charger input minimizes charge voltage ripple and extends battery life.

Photocell option (PEL) for normally on product in order to discontinue illumination during periods when ambient light is present. Photocell option (PEL) for normally on products allow the user to force lamp illumination by user control (external switch). When power is not connected to switched line, illumination will respond to internal daylight sensor. For switched line applications, no other types of products shall be connected on the switched leg.

Remote units (OELR) are normally off. Emergency only functionality with DC power from an external battery.

BATTERY: Sealed, maintenance-free Lithium Iron Phosphate battery.

**SELF-DIAGNOSTICS AND REMOTE TEST (SDRT OPTION):** Automatic 24-hour recharge after a 90-minute discharge. Advanced electrical design provides constant light output throughout the entire discharge period for non-CW batteries. (For cold weather and cold temperature applications, the light may diminish though the discharge cycle). Brownout protection is automatically switched to emergency mode when supply voltage drops below approximately 80 percent nominal of 120, 220, 277 or 347. Other inputvoltages may vary. AC/LVD re-set allows battery connection before AC power is applied and prevents battery damage from deep discharge.

Self-Diagnostics: Continuously monitors AC functionality. Standard derangement monitoring will indicate disconnected battery, charger failure and displays green flashing indicator light while in emergency mode. Single multi-chromatic LED indicator to display two-state charging, test activation and three-state self-diagnostics.

Self-diagnostic testing: Five minutes every 30 days and 90 minutes annually. Diagnostic evaluation of lamps, AC to DC transfer, battery charging and condition of microprocessor. Automatic test is easily postponed for eight hours by activating manual test switch or use of remote tester (RTKIT accessory).

Manual testing: Test switch and remote tester (RTKIT accessory) provides manual activation of 60-second diagnostic testing for on-demand visual inspection. 90 minute manual testing can be enabled by pressing the test switch again while in test mode.

**INSTALLATION** — Wall mount: typically meets 7.5' to 14' mounting height from ground or floor. Power supplied by either mounting directly to a 4" square or 4" octagon j-box (wall mount) and accepts rigid or flex conduit.


**LISTINGS** — UL wet location listed standard at 32-122°F (0-50°C). Unit with CW battery(cold weather) listed for -22°F to 122°F (-30° to 50°C). Remote listed for -40°F to 122°F (-40° to 50°C). Meets or exceeds all applicable requirements for UL 924, NFPA 101 (current Life Safety code), NFPA 70 (NEC), NOM (Norma Oficial Mexicana), California Energy Commission Title 20 section 1605.3 (W)(4), FCC Title 47, Part 15, Subpart B and OSHA. List and labeled to comply with Canadian Standards C22.2 No. 141-10. Meets City of Chicago Code.

**BUY AMERICAN ACT** — Product with the BAA option is assembled in the USA and meets the Buy America(n) government procurement requirements under FAR, DFARS and DOT regulations. Please refer to <a href="www.acuitybrands.com/buy-american">www.acuitybrands.com/buy-american</a> for additional information.

**WARRANTY** — 5-year limited warranty (Battery is prorated). This is the only warranty provided and no other statements in this specification sheet create any warranty of any kind. All other express and implied warranties are disclaimed. Complete warranty terms located at: <a href="https://www.acuitybrands.com/support/warranty/terms-and-conditions">www.acuitybrands.com/support/warranty/terms-and-conditions</a>

**Note**: Actual performance may differ as a result of end-user environment and application. All values are design or typical values, measured under laboratory conditions at 25 °C. Specifications subject to change without notice.

† Small Battery Chargers Certified in the CA Title 20 Appliance Efficiency Database.





**Premium Die-Cast Architectural Emergency Light** 

# **AFF**







without photocell (natural aluminum)



with photocell (white)

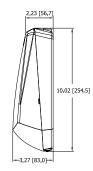


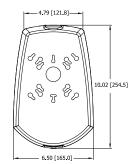
with photocell (dark bronze)

#### MOUNTING

All dimensions are inches (centimeters). Shipping weight: 3.5 lbs. (1.59 kgs.)

Length: 6 1/2 (16.51) Depth: 3 27/100 (8.30) Height: 10 ( 25.45) Weight: 3.5 lbs ( 1.59kg)





















#### **SELF-POWERED MODELS**

ORDERING INFORMATION

For the shortest lead times, configure product using **bolded options**.

#### **Example:** AFF PEL DWHGXD UVOLT LTP SDRT WT

Serie	5	Unit T	ype¹	Housing Co	olor	Voltage		Batte	ry Type	Autom	atic Testing	Optics	s	Optio	ns
AFF	Signature® Premium	PEL OEL	Photocell: Normally-ON with internal battery Normally-OFF with internal battery	DWHGXD DBLBXD DNAXD DDBTXD	White textured Black textured Natural aluminum Dark bronze textured	UVOLT	120-347VAC, 50/60Hz	LTP	Lithium Iron Phosphate	SDRT	Self-diagnostics remote test	WT FCT	Wide Throw Field configurable throw <sup>2</sup>	<b>CW</b> BAA	Cold Weather (-30 - 50C) Buy America(n) Act Compliant

#### Notes

1 AFF with internal battery is not remote capable.

#### REMOTE MODELS listed for -40°F to 122°F (-40° to 50°C)

ORD	ERING	NFORM	MATION

For the shortest lead times, configure product using **bolded options**.

#### **Example:** AFF OELR DWHGXD WT

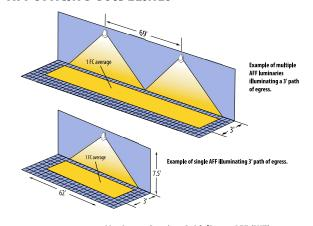
Series Unit Type		pe	Housing Color		Voltage		Optic	s	Options		
AFF	Signature® Premium	OELR	Remote fixture, Normally OFF (requires external battery source)	DWHGXD DBLBXD DNAXD DDBTXD	White textured Black textured Natural aluminum Dark bronze textured	(blank)	Universal DC voltage (8-30VDC)	WT FCT	Wide Throw Field configurable throw <sup>1</sup>	BAA	Buy America(n) Act Compliant

1 FCT optics ships standard in the WT (wide throw) mode. Upon installation, configuration can be changed to the FCT mode.

### Accessories: Order as separate catalog number.

Remote test kit, up to 40' away (includes goggles, laser and battery)

#### **AFF SPACING GUIDELINES**



#### Maximum Spacing Guidelines - AFF (WT)

Mounting	Illumination	Single Lu	ıminaire	Multiple L	uminaire		
Height	Level	3' Path of Egress	6' Path of Egress	3' Path of Egress	6' Path of Egress	Application Notes *	
7.5'		62'	46'	69'	53'		
10'	1FC Avg	48'	34'	55'	46'	200' Open Space 80/50/20	
12'	, inchig	28'	22'	46'	41'	reflectances	
14'		6'	N/A	38'	36'		

<sup>\*</sup> Also meets the additional illumination requirements of NFPA 101: 1FC minimum and max/min ratio of 40:1.

## AFF FCT 1 FC average 0.1 FC min. 10' 6' 3'

#### Maximum Spacing Guidelines - AFF (FCT)

Mounting	Illumination Level	Single Luminaire		
Mounting Height		3' Path of Egress	6' Path of Egress	Application Notes *
7.5'	. 1FC Avg	24'	23'	
10'		35'	35'	200' Open Space 80/50/20
12'		37'	31'	reflectances
14'		31'	N/A	

<sup>\*</sup> Also meets the additional illumination requirements of NFPA 101: 1FC minimum and max/min ratio of 40:1.

### **SPECIFICATIONS**

#### **Electrical: Primary Circuit**

Unit Type	Battery Type	Input Voltage(V)	Input Current(A)	Watts(W)
DELAME	LTP	120-347	0.053-0.086	11.28
PEL WT	LTP CW	120-347	0.089-0.167	20.39
PEL FCT	LTP	120-347	0.053-0.086	11.28
	LTP CW	120-347	0.089-0.167	20.39
OEL WT	LTP	120-347	0.025-0.032	2.50
OEL W I	LTP CW	120-347	0.075-0.097	11.60
OEL FCT	LTP	120-347	0.025-0.032	2.50
	LTP CW	120-347	0.075-0.097	11.60
OELR WT	N/A	8-30	0.248 - 1.225	8.57*
OELR FCT	N/A	8-30	0.254 - 1.168	8.22*

<sup>\*</sup>OELR watts data is in addition to the lamp heads on the product

#### **BATTERY**

Lithium Iron Phosphate									
Type	Voltage	Typical Shelf Life <sup>1</sup>	Typical Life <sup>1</sup>	Maintenance <sup>2</sup>	Temperature range 3,4				
STD	12.8V	1 year	6-8 years	none	32 - 122°F (0 - 50°C)				
CW	12.8V	1 year	6-8 years	none	-22 - 122°F (-30 - 50°C)				

#### Notes

- 1 At 77°F (25°C).
- 2 Battery life is negatively impacted by many variables including temperature, charging rates, number of cycles and deep discharges due to long periods of time without AC power.
- 3 All life safety equipment, including emergency lighting for path of egress must be maintained, serviced, and tested in accordance with all National Fire Protection Association (NFPA) and local codes. Failure to perform the required maintenance, service, or testing could jeopardize the safety of occupants and will void all warranties.
- 4 Temperature range where unit will provide capacity for 90 minutes. Higher and lower temperatures affect life and capacity. See option packages for expanded temperature ranges.



Not Actual Size

#### CITY OF COLUMBIA HEIGHTS PLANNING COMMISSION

## NOTICE OF PUBLIC HEARING

Notice is hereby given that the Planning Commission of the City of Columbia Heights will conduct a public hearing in the City Council Chambers of City Hall at 3989 Central Avenue NE on Tuesday, May 7, 2024, at 6:00 p.m. The order of business is as follows:

A request for a Minor Subdivision and Site Plan Review for The Architects Partnership, LTD on behalf of Chase Bank to subdivide a portion of the parking lot of 5085 Central Avenue NE (La Casita) and create a separate lot for a new construction Chase Bank facility with a drive-thru ATM, per Code Section 9.110 Commercial Districts (E). Section 9.104 (K) and (N) of the Zoning Ordinance requires the Planning Commission to hold a public hearing to review the Minor Subdivision and Site Plan Review and make findings before submitting a recommendation to the City Council.

Notice is hereby given that all persons having an interest will be given an opportunity to be heard. For questions, contact Andrew Boucher, City Planner, at (763) 706-3673.

Published in The Life April 19, 2024 1388218



## -Public Notice Ad Proof-

This is the proof of your ad scheduled to run on the dates indicated below. Please proof read carefully. If changes are needed, please contact us prior to deadline at Cambridge (763) 691-6000 or email at publicnotice@apgecm.com

Publications:

BSLP Col Hght Frid Life

Date: 04/12/24

Account #: 414681

Customer: CITY OF COLUMBIA HEIGHTS

Address: 3989 CENTRAL AVE NE

COLUMBIA HEIGHTS

Telephone: (763) 767-6580 Fax: (763) 706-3637

Ad ID: 1388218

Copy Line: May 7 PH Minor Subdivision

PO Number:

Start: 04/19/24 Stop: 04/19/2024 Total Cost: \$63.25 # of Lines: 46 Total Depth: 5.139 # of Inserts: 1 Ad Class: 150

Phone # (763) 691-6000

Email: publicnotice@apgecm.com

Rep No: CA700

Contract-Gross



### City of Columbia Heights | Community Development Department

3989 Central Avenue NE, Columbia Heights, MN 55421 • Ph: 763-706-3670 • Fax: 763-706-3671 • www.columbiaheightsmn.gov

## **NOTICE OF PUBLIC HEARING**

Date of Hearing: May 7, 2024

Subject: Public Hearing Notice – Minor Subdivision and Site Plan Review for The Architects

Partnership, LTD representing Chase Bank

Subject Property: 5085 Central Avenue NE

Columbia Heights, MN 55421

Dear Resident/Affected Property Owner:

The City of Columbia Heights has received an application for a Minor Subdivision and Site Plan Review from The Architects Partnership, LTD representing Chase Bank to subdivide a portion of the parking lot of 5085 Central Avenue NE and create a separate lot for a new construction Chase Bank facility with a drive-thru ATM, per Code Section 9.110 Commercial District (E) General Business. Section 9.104 (K & N) of the Zoning Ordinance requires the Planning Commission to hold a public hearing to approve the Minor Subdivision and Site Plan Review.

You are receiving this notice because the property that you own (Affected Property), and/or reside in, is located within 350 feet of the Subject Property. The Planning Commission of the City of Columbia Heights will hold a Public Hearing on this matter on <u>Tuesday</u>, <u>May 7, 2024 at 6:00 p.m.</u> in the City Council Chambers of Columbia Heights City Hall, located at 3989 Central Avenue NE. A map of the Subject Property is attached. A full copy of the application is on file at City Hall and is available for review upon request.

You are welcomed and encouraged to participate in the Public Hearing for this matter by attending the May 7, 2024 Planning Commission meeting. If you cannot attend the meeting, but would like to provide input, you can submit correspondence via email to <a href="mailto:aboucher@columbiaheightsmn.gov">aboucher@columbiaheightsmn.gov</a> or by mail at:

City of Columbia Heights Attn: Community Development 590 40<sup>th</sup> Ave NE Columbia Heights, MN 55421

You can participate in the meeting live and online by using Microsoft Teams at the login link below or call-in:

#### Join Microsoft Teams Meeting Online

Meeting ID: 252 58 988 371

Passcode: ugquG3

#### **Dial-in for Microsoft Teams Meeting**

+1-312-626-6799

If you have any questions about this proposal, please do not hesitate to contact the City of Columbia Heights Community Development Division at (763) 706-3673.

Sincerely,

Andrew Boucher Community Development Planner, City of Columbia Heights

\*\* Landowners (Commercial and Residential): If you do not reside on the Affected Property, located 350 feet from the Subject Property, it is your responsibility to share this notice with your tenants. This notice should be posted in a public place on your property or mailed directly to the tenants residing or leasing space on the Affected Property.

#### -SUBJECT PROPERTY LOCATION-

(Highlighted in orange)

